From Idea to Impact: RISE's Unique Approach to Coastal Resilience

Briefing to: Virginia Flood Preparedness Coordination Meeting

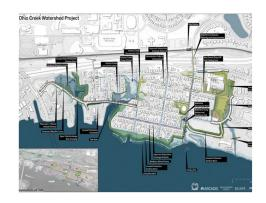
Paul Robinson, Ph.D. Executive Director, RISE

June 28, 2023



RISE History.

\$112M



Ohio Creek Watershed Chesterfield Heights

NDRC Grant to Virginia 2017

\$5M HUD + \$5M State



Resilience Innovations



Our Model.





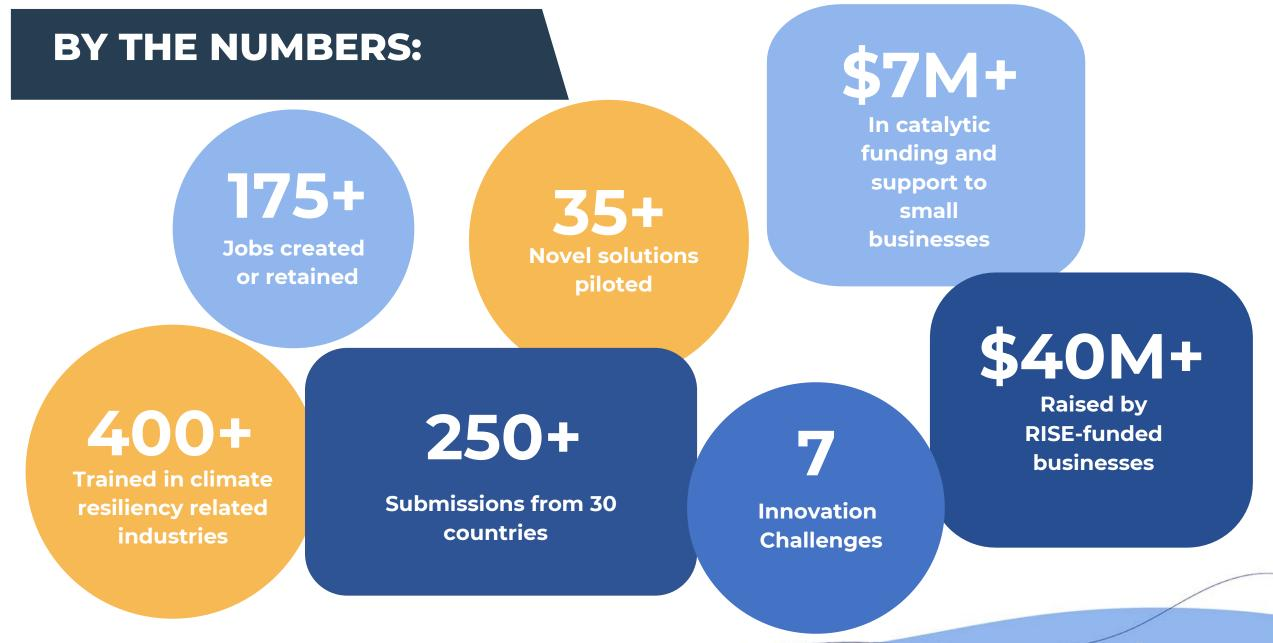
Real-time Flooding in Waze.












Rural Coastal Community Gerand Resilience Challenge



VIRGINIA INITIATIVE FOR GROWTH & OPPORTUNITY IN EACH REGION



Drainage Systems



Next-generation Buildings

Septic Systems



Nature-based Living Shorelines



\$1.5M 2023 Flood Insurance of the Future Challenge

Reduce flood-related insurance premiums and payouts by 50%



\$1.5M 2023 Flood Insurance of the Future Challenge Winners







Building first-floor elevation mapping using remote sensing NFIP RR2.0 flood insurance premium estimation platform

Flood risk underwriting platform for all properties nationwide



Community-based parametric flood insurance

Plover Parametrics

Micro parametric catastrophe insurance solutions





paulrobinson@riseresilience.org

(757) 418-3516

