

Virginia Coastal Resilience Master Plan TAC

Finance Subcommittee Meeting

Date: May 24, 2021





Resilience Funding Opportunities through FEMA

- Building Resilient Infrastructure and Communities (BRIC)
- Flood Mitigation Assistance (FMA)
- Hazard Mitigation Grant Program (post-disaster)
- Public Assistance (post-disaster)

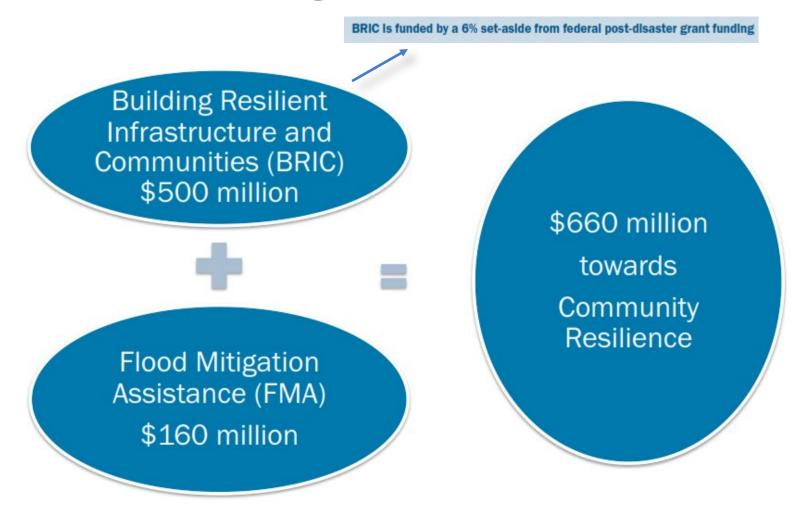


Grant Priority Transition

- In 2017 VDEM made a concerted effort to promote holistic solutions to flooding issues (aka – larger more comprehensive projects)
- In 2020 the VDEM grant priorities have transitioned to reduce inequitable scoring criteria
- In 2020, the BRIC program was rolled out that incorporates a lot of the priorities that Virginia localities have been working towards.

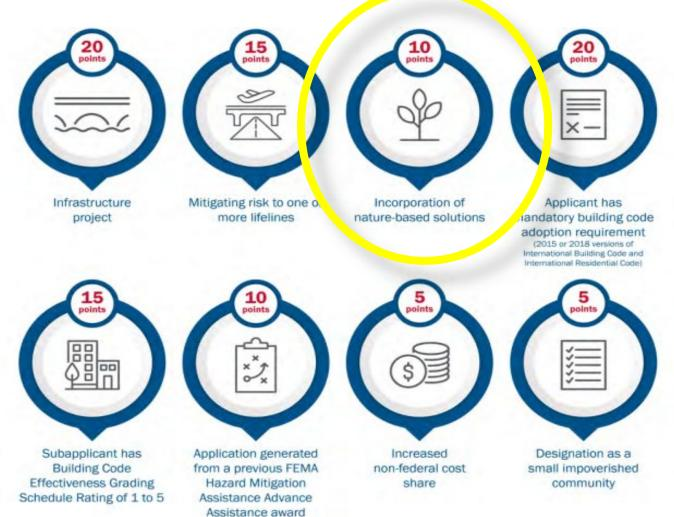


FY 2020 Funding





BRIC Technical Criteria





MMONITY



Safety and Security - Law Enforcement/Security, Fire Service, Search and Rescue, Government Service, Community Safety



Food, Water, Shelter - Food, Water, Shelter, Agriculture



Health and Medical - Medical Care, Public Health, Patient Movement, Medical Supply Chain, Fatality Management



Energy - Power Grid, Fuel



Communications - Infrastructure, Responder Communications, Alerts Warnings and Messages, Finance, 911 and Dispatch



Transportation - Highway/Roadway/Motor Vehicle, Mass Transit, Railway, Aviation, Maritime



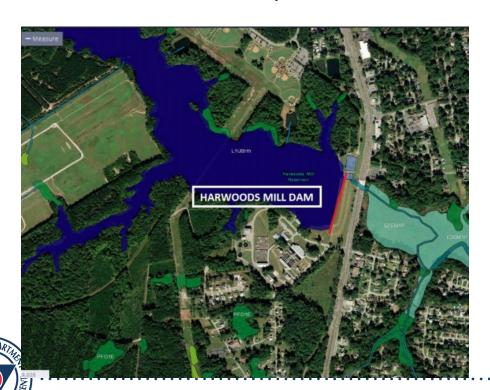
Hazardous Material - Facilities, HAZMAT, Pollutants, Contaminants



King George Soil Stabilization Project – HMGP – Jan 2016 Snow Storm - \$1.7M



 Newport News Hardwood Mill Dam Improvement Protection – HMGP – Tropical Storm Michael - \$1.8M fed share



Chesterfield County Water/Wastewater Facility
 Protection – PDM 2019 - \$8.6M fed share




 Loudoun Water – Resilient Water Sourcing – PDM 2019 - \$10M fed share

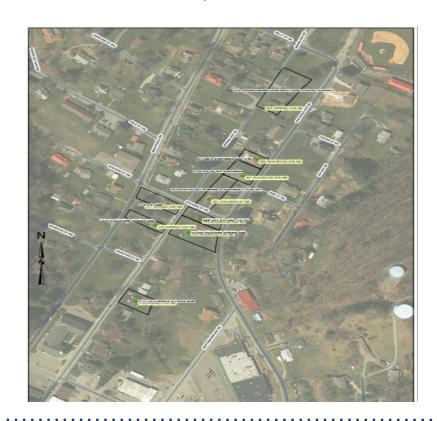




 City of Portsmouth Pump Station Project – FMA 2019 - \$7.4M fed share

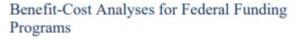


Wise County 23 Home Buy-out – HMGP – Jan 2016
 Snow Storm - \$1.5M fed share





Virginia Coastal Policy Center BCA Analysis





Kelsey McNeill, J.D. 2020 Virginia Coastal Policy Center William & Mary Law School Alyssa Glass, J.D. 2020 Virginia Coastal Policy Center William & Mary Law School







Fall 2019

Report Published by **Kelsey McNeill** and **Alyssa Glass**, William & Mary Law School ~2019

https://law.wm.edu/academic s/programs/jd/electives/clini cs/vacoastal/reports/benefitc ost.final.pdf



Analysis Findings

"The tool was designed to evaluate an individual structure and its risk of flooding, but does not take into account social justice considerations, like vulnerabilities of the individual property owner."





Analysis Continued

FEMA's BCA approach is justified through their "statutory and regulatory requirements [that] require that [FEMA] fund projects to save lives, avoid damages to structure, avoid damages to infrastructure, and protect all of these built infrastructures."



COVID-19 Health Equity Workgroup

Governor's Cabinet	Virginia Department of Health	Virginia Department of Emergency Management
Dr. Janice Underwood	Sable K. Nelson	Curtis Brown





Equity Analysis

Data-Driven Approach

The Health360 platform informs population vulnerability and enables a data-driven approach to operationalizing equity in mitigation projects.

Powered By Health 360





Data updated every

1 Month









Variables used in the mortality predictive algorithm



Provides 360° view of a person



Algorithms rebuilt every 2 years



Clients served



Re-assessing vulnerable populations

How we identify the most vulnerable population

Utilizing Health360 data, we developed a vulnerability score for Virginia households and identified the most vulnerable populations across the Commonwealth in the event of an environmental disaster.



Population Vulnerability

Prevalence of:

- 1. communities of color
- elevated health risk
- 3. low income
- 4. # of people in household
- 5. # of children in household
- 6. lack of English as Primary Language
- 7. unemployment risk
- 8. age (older adults)
- 9. mobile homes
- 10. lack of vehicle access

- Expands upon the 2018 Hazard Mitigation plan definition of population vulnerability (density and percentage of total population)
- Analyzes at individual and household level
- Applies composite risk score for each household
- Identifies households with highest overall risk



A "revised-vulnerability assessment" was performed for flooding

How we identified hazard risks and mitigation projects

A comprehensive view of population vulnerability, hazard risks, and mitigation project investments enables additional analysis on equity.



Population Vulnerability

Prevalence of:

- 1. communities of color
- 2. elevated health risk
- 3. low income
- 4. # of people in household
- 5. # of children in household
- 6. lack of English as Primary Language
- 7. unemployment risk
- 8. age (older adults)
- 9. mobile homes
- 10.lack of vehicle access



Hazard Risk

Number of households in each zone:



Flood zones

- 100 year coastal
- 100 year riverine flood way
- · 100 year riverine
- 500 year riverine

Hurricane zones

Segmented A, B, C, D



쏤

Mitigation Projects

- Hazard Mitigation Grant Program (HMGP)
- Pre-Disaster Mitigation Program grants (PDM)
- Flood Mitigation Assistance Program (FMA)
- Legislative Pre-Disaster Mitigation program (LPDM)
- Severe Repetitive Loss Grant Program (SRL)
- Repetitive Flood Grant Program (RFC)

nput Type

Source

Health360

VDEM

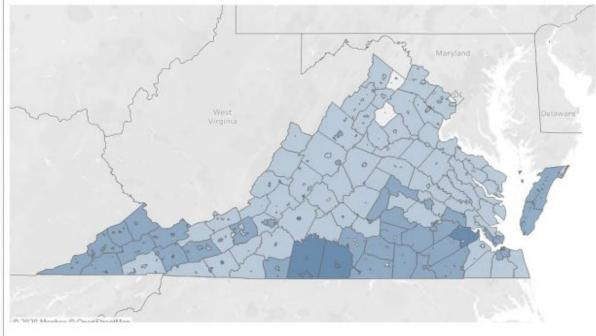
FEMA Hazard Mitigation Assistance Projects (Since 2015)

Population Vulnerability by Itself

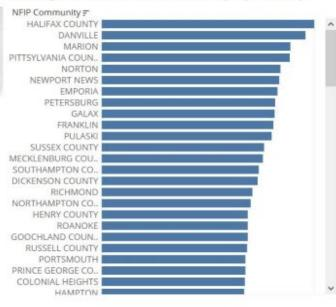
Population Vulnerability to Environmental Disasters

Halifax County, Danville, Marion, and Pittsylvania County have the highest average household vulnerability in flood or hurricane zones.

Map of Virginia Localities (Shaded by Average Household Vulnerability)



Average Household Vulnerability by Locality



Avg. Household Vulnerability F

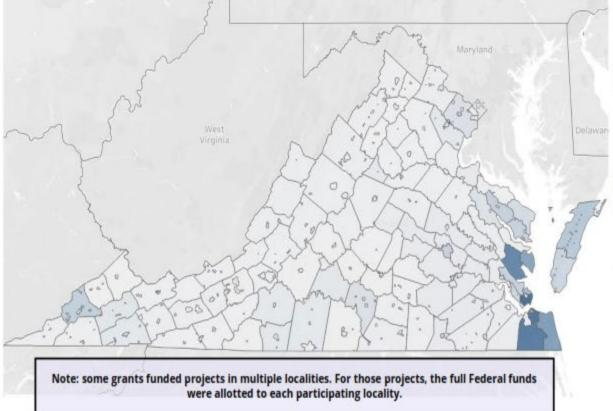


HMA Grant Analysis (2015-2019)

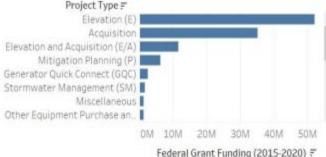
Past Mitigation Projects – Top Project Types

Since 2015, Hampton, Norfolk, Chesapeake, and Gloucester received the largest amount of grant dollars for mitigation projects. Top project types are elevation, acquisition, elevation & acquisition, and mitigation planning.

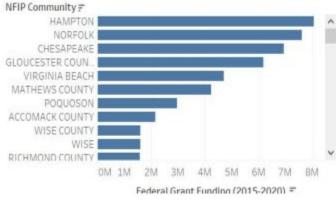
Map of Virginia Localities (Shaded by Federal Grant Funding 2015-2020)



Federal Funding by Project Type



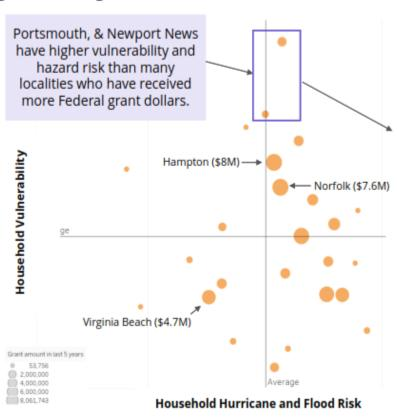
Federal Funding by Locality



Coastal Communities

Highlighting Vulnerable Populations in Flood and Hurricane Zones

Some of the localities with households in both flood and hurricane zones have received varying levels of grant funding. Several locations received limited or no grant funding.



Localities of Interest in Flood and Hurricane Zones

#	Locality	Grant Amount	# of Households in Flood and Hurricane Zones	Median Income
1	Portsmouth	\$325,928	15,535	\$41,615
2	Newport News	\$1,185,369	1,816	\$36,091
3	Accomack County	\$2,158,894	1,707	\$52,801
4	Norfolk Naval Base	\$0	324	\$26,697
5	Northampton County	\$1,467,447	127	\$64,389
6	Cape Charles	\$0	64	\$69,257
7	Colonial Beach	\$0	62	\$54,314
8	Smithfield	\$0	55	\$87,272

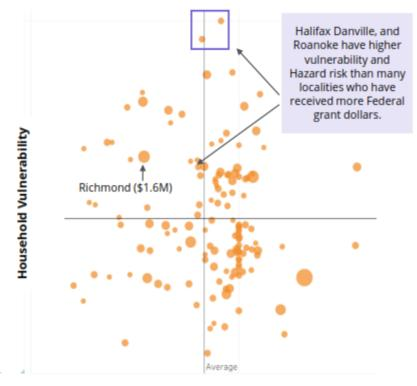


Riverine Communities

Highlighting Vulnerable Populations - Flood Zones

Some of the localities with households in flood zones and higher than average population vulnerability received lower than average amount of grant dollars in last 5 years. These areas also have lower median

household incomes.



Household Flood Risk

Note: Halifax is not in the table because it only has 130 households in flood zones



Recommendations

Considerations for Next Steps

When evaluating future mitigation project investments, the population vulnerability metric can help identify localities with populations most in need of mitigation support from environmental disasters.

- Consider population vulnerability score for the overall scoring
- Consider data analysis at the census tract/block level to understand population vulnerability and hazard risks to support decisions on mitigation projects
- Consider project types in the overall score.
 - For example: elevation projects



Population Vulnerability

Prevalence of:

- communities of color
- 2. elevated health risk
- low income
- 4. # of people in household
- 5. # of children in household
- 6. lack of English as Primary Language
- 7. unemployment risk
- 8. age (older adults)
- 9. mobile homes
- 10. lack of vehicle access

BRIC NOFO - Qualitative Criteria



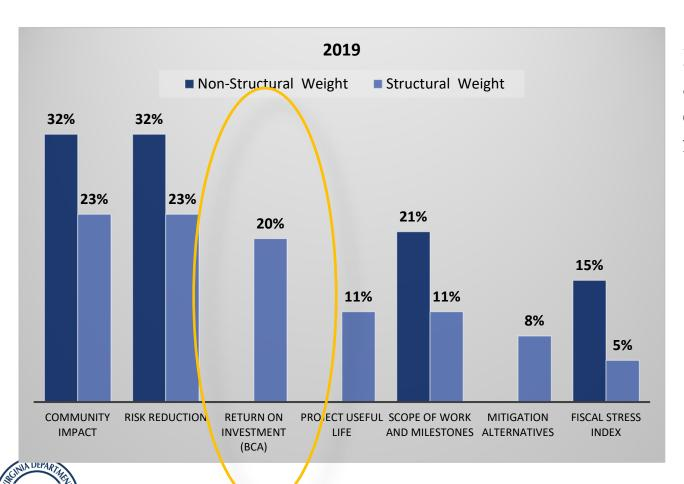


August 2020 Virginia HMA Stakeholder Workshop

- Each year VDEM convenes a group of subject matter experts to weigh in on how we want to prioritize, and score hazard mitigation assistance grant applications.
- Focus was on equity and how to incorporate vulnerable populations into the scoring
- All HMA projects end up being peer reviewed based on the scoring criteria and weights



2019 Scoring Criteria



Benefit Cost Analysis accounted for 20% of the project score in 2019

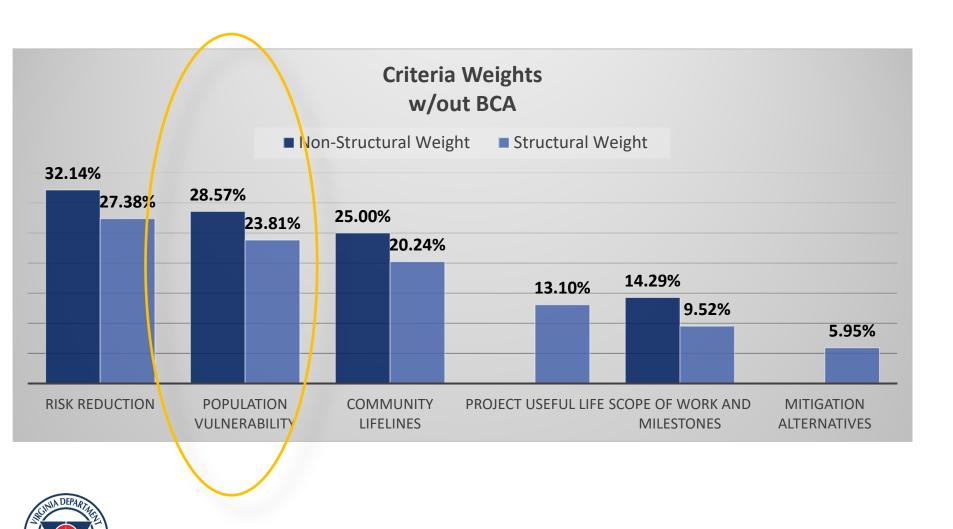
August 2020 Virginia HMA Stakeholder Workshop

A recommendation was made to remove the Benefit Cost Analysis from the scoring criteria from previous years

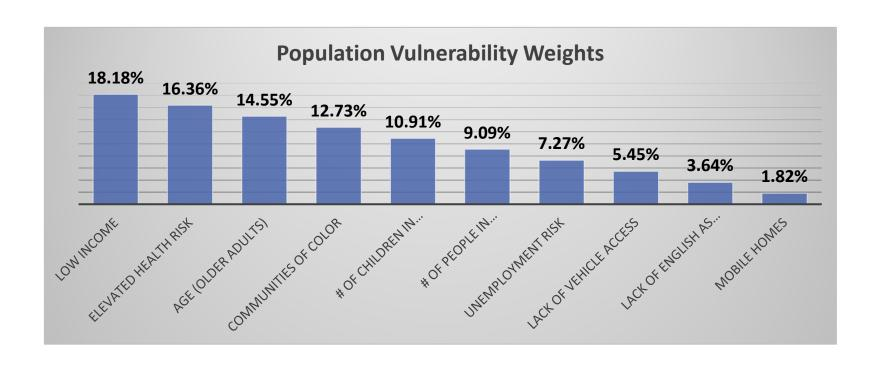
- 1) Based on the Virginia Coastal Policy Center Report
- 2) The minimum FEMA requirement for a BCA is a 1.0, and giving additional points for higher BCA had an unintended consequence on scoring
- 3) Using the FEMA project useful life as a factor kept the long-term risk requirement we were looking for



FY 20 HMA Scoring Criteria



Breakdown of Population Vulnerability Weights





Technical Assistance

VDEM utilized a FY 18 FMA Technical Assistance grant to contract with Innovative Emergency Management (IEM, Inc) to provide technical assistance on BCA for all applications received.



Results - FY 20

 13 of the 33 project application submitted for BRIC were for local governments that were in the top 70% (40 total) in equity score based on the Deloitte Analysis. Virginia was one of 5 states to submit over \$200M in project applications.

 7 of the 14 project applications submitted for FMA were for locl governments that were in the top 70% (40 total) in equity score based on the Deloitte Analysis. Virginia was one of 8 states to submit over \$10M in project applications.

BRIC Project Application Results

			Total
Applicant Name	Application Title	Amount	Score
Dinwiddie County	Installation of a New Emergency Water Line Connection	\$3,747,297	92.03
Norfolk, City of	Road Infrastructure Upgrades, Expansion of a Retention Pond, Road Closure Signs	\$11,000,000	88.38
Portsmouth, City of	Construction of a Public Safety Complex to Combine Various Emergency Services into 1 Location	\$64,382,332	87.88
Hampton, City of	Sanitary Pump Station Stand-By Emergency Power Project	\$526,500	84.88
Hampton, City of	North Armistead Ave Road Resilience and Elevation Project	\$12,533,807	83.00
Chesapeake, City of	N Battlefield Blvd Road Elevation Project	\$4,200,697	77.69
Greene County	Water Supply Protection Project – Creation of a New Water Supply for the Town of Standardsville	\$73,000,000	76.58
Hampton, City of	Honor Park Resilience Project – Bio filters, Walkway Construction and Living Shoreline Work	\$6,037,948	75.48
Crewe, Town of	Emergency Generators	\$98,794	75.42
Chesapeake, City of	Deepwater Dr Road Elevation	\$450,300	74.72
Portsmouth, City of	Emergency Services Communication Improvements	\$3,688,566	74.44
Hillsboro, Town of	Hillsboro Water Supply Protection Measure	\$200,040	74.36
Henrico County	Woodman Rd Drainage Improvements	\$5,445,825	73.32



BRIC Project Application Results

Applicant Name	Application Title	Amount	Total Score
Virginia Beach, City of	Eastern Shore Drive Drainage Improvement Project	\$30,548,107	72.80
York County	Goodwin Neck Culvert Replacement	\$854,300	71.14
Chesapeake, City of	Wastewater Pump Station 43 Relocation and Reconstruction	\$3,000,000	70.50
VA Dept of Conservation and Recreation	Rehabilitation of 14 High Hazard Impounding Structures	\$60,000,020	69.80
Smithfield, Town of	Great Springs Road Acquisition & Demolition Project	\$876,420	66.00
Bedford, Town of	Bedford Memorial Hospital Generator	\$4,274,405	65.78
Chesapeake, City of	Install Fixed Generators at 3 Wastewater Pump Stations	\$334,996	63.86
Prince William County	Fleetwood Drive Floodgates	\$199,032	63.78
Henrico County	Gambles Mill Pump Station Water/Sewer Protective Measures	\$12,078,740	63.24
Middle Peninsula PDC	6 Residential Parcel Living Shoreline Construction	\$130,000	62.69
Altavista, Town of	English Park Shoreline Stabilization	\$100,000	62.32
Middle Peninsula PDC	MPCBPAA Hog Island Living Shoreline Construction	\$147,000	56.73
Alexandria, City of	Four Mile Run Sediment Removal Project With USACE	\$1,875,000	55.36
			Did Not
Pamunkey Tribe	Generators for Comnuity Shelter and Office	\$81,900	Score



BRIC Project Scoping Results

			Total
Applicant Name	Application Title	Amount	Score
	Feasibility Study and Preliminary Design for Microgrid		
Tangier, Town of	Power	\$126,700	66.85
	Fight The Flood Strategic Implementation Program		
Middle Peninsula PDC	Development	\$100,000	65.43
VA Department of Housing			
and Community			
Development	Building Code Training Project	\$107,52	65.02
	Flood Modeling and Reduction in Branchlands		
Albemarle County	Neighborhood	\$150,000	59.06
Amherst County Service			
Authority	Water Systems Inter-Connection	\$148,300	57.86
Chesterfield County	H&H Roadway Analysis Package	\$250,000	48.54

The total amount that can be submitted for Project Scoping Projects is \$600,000 (fed share), which includes \$292,000 in planning funds. The following projects have been identified to be submitted to FEMA:

- 1. Town of Tangier
- 2. Middle Peninsula Fight the Flood
- 3. DHCD Building Codes
- 4. Albemarle County Flood Modeling



Looking to FY 21

- VDEM has partnered with Old Dominion University's Modeling and Simulation Center to hold 13 sub-regional workshops to the top 70% flood mitigation equity scoring localities (40)
- First workshop will be at the end of May/early June
- Workshop will focus on getting the local story on flood risk in vulnerable areas, and how the state can support and provide technical assistance in project scoping.



Questions?



Contact Information 804-516-5774 Robert.Coates@VDEM.virginia.gov



THANK YOU!



Community Development Block Grant Program and Resiliency

CDBG Public Infrastructure

water services, wastewater services, drainage improvements, and street improvements.

- -local or regional scale
- -Single & multi-family housing production & rehabilitation for low-income persons (at least 51%)
- -New or improved water & sewer improvements in low-income & rural communities
- -service distribution lines, pump stations, storage tanks may be eligible activities

Programs:

- -Competitive Projects (Infrastructure only or in combination with housing project; April & Nov applications; up to \$1 M);
- -Construction-Ready Water & Sewer (stand-alone open submission program; up to \$800,000; 60% LMI)
- -Regional Water/Wastewater Fund (stand-alone open submission program; up to \$2,500,000)
- -Urgent Need is an eligible use for recovery (Urgent Need open submission program; up to \$1 M)



Funding

- Up to \$1,000,000 available for Public Infrastructure projects
- The CDBG investment per water connection may not exceed an average of \$20,000.
- The CDBG investment per sewer connection may not exceed an average of \$25,000.
- Service must be made available to any house within the project area that is occupied by an LMI household located within 200 feet of the distribution (water) or collector (sewer) line at no cost to the household beyond monthly user fees, provided the cost of installing said connection line does not exceed \$3,500;
- Water meters are required for each customer that connects to the CDBG supported utility line (mobile home park owners are considered a single customer);
- Drainage/Street Improvement projects must be in conjunction with Housing Rehabilitation projects
- Urgent Needs funding for Recovery efforts not prevention or mitigation efforts



Affordable and Special Needs Housing (ASNH) Program

- The ASNH Program's goals are to create and preserve affordable housing units within the Commonwealth of Virginia by providing assistance in the form of gap subsidy financing to projects that will meet local affordable housing needs and support state housing policy.
- The ASNH Program combines state and federal funding sources to fund affordable housing projects through both single-family and multi-family projects.
- To increase the number of affordable units for special needs populations



Affordable and Special Needs Housing (ASNH) Program Funding Sources

2020 – 2021 ASNH							
Source	Amount						
HOME	\$7,547,851						
State Housing Trust Fund	\$16,680,000*						
National Housing Trust Fund	\$5,552,095						
State PSH	\$500,000						
HIEE/RGGI	\$8,700,000*						
Total	\$38,979,946						





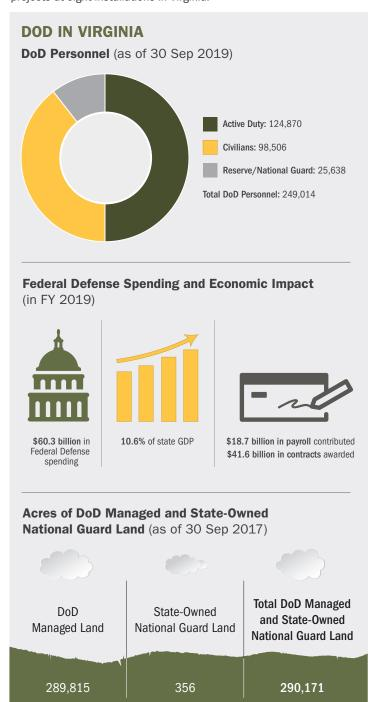
READINESS AND ENVIRONMENTAL PROTECTION INTEGRATION PROGRAM STATE PROFILE | VIRGINIA

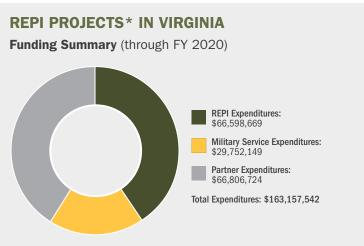


OVERVIEW

Virginia received \$60.3 billion in Defense spending in Fiscal Year (FY) 2019, which provides direct funding for DoD personnel salaries, defense contracts, and construction of military facilities in the state. This spending by DoD personnel, contractors, and their families creates significant economic activity, attracts related industries and investment, and generates important state and local government tax revenues.

The Readiness and Environmental Protection Integration (REPI) Program is a key tool used by DoD and its partners to protect the military's ability to train, test, and operate in the state. DoD created the REPI Program in response to the development of lands and loss of habitat in the vicinity of or affecting its installations, ranges, and airspace that can lead to restrictions or costly and inadequate training and testing alternatives. Through REPI, DoD works with state and local governments, conservation organizations, and willing private landowners to address these challenges to the military mission and the viability of DoD installations and ranges. The REPI Program has enjoyed broad bipartisan support both in the U.S. Congress and among groups representing state and local officials. Through FY 2020, DoD and its partners have spent nearly \$163 million on REPI projects at eight installations in Virginia.





* REPI projects refer to any action authorized by 10 USC §2684(a) to include the acquisition of interests in land from willing landowners to prevent incompatible development and protect habitat or any other natural resources management. REPI projects involving the Army or Army National Guard are also termed Army Compatible Use Buffer (ACUB) partnerships. Those involving the Navy, Marine Corps, or Air Force, are also termed encroachment partnering agreements. Eligible partners include conservation organizations and state and local governments.

Total Acres Protected (through FY 2020): 39,552



MILITARY PRESENCE

- Military spending accounts for 44% of all federal spending in Virginia.
- Fort Lee is the primary generator of the local economy with a \$2.4 billion economic output representing 13.68% of the region's GDP.
- Hampton Roads is home of the largest Navy Base and has over 16 bases surrounding the area. Every branch of the military has a presence in Hampton Roads, and the region's 100,000 plus active-duty and reserve personnel is second only to the Pentagon. Additionally, over 40,000 civilian personnel are employed on military bases in Hampton Roads. The economic value to the Naval Air Station Hampton Roads mission locality is \$1.5 billion.
- The economic value to the Naval Air Station Oceana Mission locality is \$1.1 billion annually.
- Fort Pickett is the economic engine for the Blackstone area. It is the largest employer and primary tax revenue generator.

- The economic value to the Marine Corps Base Quantico locality is \$3.2 billion in direct impact, and \$5.9 billion in direct and indirect impact.
- Established in 1915, Fort Belvoir is home to the headquarters of the Army Intelligence and Security Command and the Army Criminal Investigation Command, as well as 19 other agencies of the Department of the Army, eight elements of the Army Reserve and Army National Guard, and 26 DoD agencies.
- Joint Expeditionary Base Little Creek-Fort Story covers nearly 4,000 acres of land with 7.6 miles of beachfront area for the Amphibious Forces in the Navy's Atlantic Fleet.
- DoD spending per capita in Virginia is the highest in the nation. In Virginia, the defense industry generates over \$103 billion in total economic impact supports over 885,000 jobs across the state.

Key REPI Partners

- Albemarle-Chowan
 Watershed Roundtable
- Albemarle-Pamilco National Estuary Partnership
- Brunswick County
- Camden County
- Charles County
- City of Chesapeake
- City of Hampton
- City of Virginia Beach
- Civil War Trust
- Commonwealth of Virginia
- Currituck County
- Dinwiddie County
- Ever Green
- Faquier County
- Hampton Roads Planning District Commission
- James City County
- Land Trust of Virginia
- Lunenburg County
- Maryland Agricultural Land Preservation Foundation
- Maryland Department of Natural Resources
- National Park Service
- Northern Neck Land Conservancy

- Northern Virginia
 Conservation Trust
- Nottoway County
- Prince William Conservation Alliance
- Patuxent Tidewater Land Trust
- Roanoke River Basin Association
- Stafford County
- St. Mary's County
- State of Delaware
- The Conservation Fund
- The Conservation
 Management Institute
 at Virginia Tech
 University
- The Nature Conservancy
- The Trust for Public Land
- USDA Natural Resources Conservation Service
- U.S. Fish and Wildlife Service
- Virginia Outdoors Foundation
- Virginia Tech College of Natural Resources
- Ward Burton Wildlife Foundation
- Williamsburg Land Conservancy and Battlefield Trust

REPI PROJECTS

Project Installation	County	Congressional District				
Fort A.P. Hill	Caroline	1st				
Fort Pickett	Brunswick, Dinwiddie, Nottoway	4th				
Joint Base Langley-Eustis	York, Newport News	2nd, 3rd				
MCB Quantico	Prince William, Stafford, Fauquier	1st				
NAS Oceana	Virginia Beach	2nd				
NSA Hampton Roads, Northwest Annex	Chesapeake	4th				
NSF Dahlgren	King George	1st				
NWS Yorktown	York, James City, Newport News	1st				

For all REPI Project Profiles visit: http://www.repi.mil/BufferProjects/ProjectList.aspx





Marine Humvees conducting training exercises (far left). Camden Farm, preserved through REPI (left).

For more information about the REPI Program, visit www.repi.mil

Data Sources

- For Economic Impact Information:
 - Virginia Military Advisory Council's 2017
 Annual Report: https://rga.lis.virginia.gov/ Published/2018/RD35/PDF
 - The Office of the Secretary of Veterans and Defense Affairs's 2019 Strategic Plan: https://www.vada. virginia.gov/media/governorvirginiagov/secretaryof-veterans-and-defense-affairs/pdf/2019_ Virginia_Strategic_Plan.pdf
 - Virginia Secretary of Veterans and Defense Affairs, 2020 "Virginia Military Factbook": https://www. vada.virginia.gov/media/governorvirginiagov/ secretary-of-veterans-and-defense-affairs/pdf/VA-FactBook_WEB_2020-10-19-CSG.pdf
- For Federal Spending and Personnel Information:
 Office of Local Defense Community Cooperation (formerly the Office of Economic Adjustment):
 "Defense Spending by State - Fiscal Year 2019":
 https://oea.gov/sites/default/files/defense-spending-rpts/OLDCC_DSBS_FY2019_FINAL_WEB.pdf
- For Land Information: Office of the Deputy
 Undersecretary of Defense for Energy, Installations, and
 Environment, "Base Structure Report Fiscal Year 2017
 Baseline": http://www.acq.osd.mil/eie/ Downloads/
 BSI/Base%20Structure%20Report%20 FY17.pdf
- For REPI Projects Information: "2021 REPI Report to Congress": https://www.repi.mil/Portals/44/ Documents/Reports_to_Congress/REPI2021RTC.pdf

U.S. ARMY CORPS OF ENGINEERS STUDIES AND PROGRAMS

PRESENTATION FOR THE FINANCE SUBCOMMITTEE

Richard Klein, P.E.
Chief, Programs and Civil Works Branch
Norfolk District
May 24, 2021









INTRODUCTION



- How we're organized
- Funding sources and budget cycle
- Types of funds, programs and projects
- Program initiatives relating to communities and infrastructure



USACE ORGANIZATION





Headquarters

9 Divisions

43 Districts

9 Centers and Labs

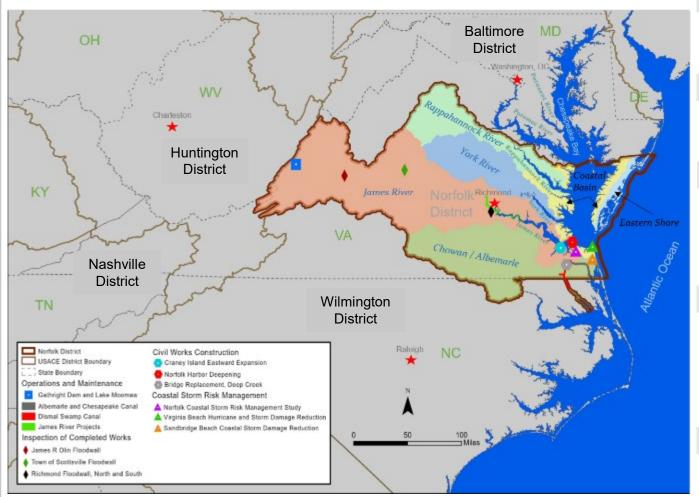
1 Active Duty Unit 249th Prime Power Battalion

2 U.S. Army Reserve Theater Engineer Commands 412th and 416th



NORFOLK CIVIL WORKS BOUNDARY





Civil Works Construction

Craney Island Eastward Expansion Norfolk Harbor Deepening Bridge Replacement, Deep Creek

Coastal Storm Risk Management

Norfolk Coastal Storm Risk Management Study

Virginia Beach Hurricane and Storm Damage Reduction

Sandbridge Beach Coastal Storm Damage Reduction

Inspection of Completed Works

Richmond Filtration Plant

Richmond Floodwall

Norfolk Floodwall

Newmarket Creek

Canal #2, Virginia Beach

Operations and Maintenance

Gathright Dam	
Harbors – Deep and Shallow Draft	28
River Projects	22
Channels Maintained (miles)	520
Derrick Barges	2
Survey / Drift Removal Vessels	5

Navigation

Bridges			
Locks			



FUNDING SOURCES



Norfolk District uses 4 types of funding to operate:

Direct Funds

Project Funds received from **HQUSACE**

Examples: Navigation and Flood Control **Projects**

Reimbursable **Funds**

Project Funds received from customers to provide services

Examples: National Park Service at Yorktown, NASA at Wallops Island

Contributed Funds

Project Funds received from **Local Sponsors** for Cost Share **Projects**

Examples: Lynnhaven River Basin, Norfolk Harbor Deepening

Revolving **Fund**

A fund that pays indirect costs that are recouped by charging rates to the projects

Examples: Overhead, Vessels, Facility Accounts

Budget Resolutions



THE WHITE HOUSE





Administration

Priorities

COVID-19

Briefing Room

Español

OFFICE OF MANAGEMENT AND BUDGET

THE PRESIDENT'S FY 2022 DISCRETIONARY REQUEST

FY 2022 Discretionary Request

FY 2022 Discretionary Request Press Release

OFFICE OF MANAGEMENT AND BUDGET

The President's FY 2022 Discretionary Request

President's Budget

Analytical Perspectives

Budget Appendix

Fact Sheets







BUDGET STATUS



- ■FY 2021: President's Budget released Feb 2020; FY 2021 Energy & Water appropriations enacted December 27, 2020, as part of Consolidated Appropriations Act, 2021 (P.L. 116-260).
- ■FY 2021 Budget and Work Plan funds were allocated as of April 2021.
- ■FY 2022: President's Budget expected to be released in late May 2021.
- ■FY 2023: Budget development started at district offices in Jan-Feb 2021, budget development now at HQUSACE as of May 2021.

CIVIL WORKS APPROPRIATIONS



- Investigations (3121)
- Water Resource Studies & Planning
- Preconstruction Engineering and Design
- Construction (3122)
- Design & Construction of Water Resource Projects
- Continuing Authorities Program (CAP)
- Operations & Maintenance General (O&M) (3123)
- Operate & Maintain Corps-owned projects
- Maintenance Dredging
- Inspection of Completed Flood Control Works
- Flood Control & Coastal Emergencies (3125)
- Disaster Response/Recovery
- Regulatory Functions (3126) (2 year life)
- Permits



INVESTIGATIONS FUNDING



- Studies for projects in Coastal Storm Risk Management, Flood Risk Management, Aquatic Ecosystem Restoration, Navigation and other purposes (line items in budget)
- 3x3 Planning studies (\$3M, 3 Yrs.) resulting in Chief's Report and subsequent authorization for construction of a project
- Cost share of the study is 50/50 with non-Federal sponsor
- Examples:

Norfolk Coastal Storm Risk Management (completed) Virginia Peninsula Regional Flood Study (not funded) Virginia Beach Coastal Study (not funded)



Photo credit: Pilotonline



Photo credit: Pilotonline



INVESTIGATIONS FUNDING (2)



- Planning Assistance to States, Sec. 22 (National program)
- Technical planning assistance for states, eligible Native American tribes, local governments or other nonfederal entities
- Cost share is 50/50; costs are generally \$100,000 or less but may be up to \$500,000

Recent studies include:

- Water supply and demand
- Water quality
- Environmental conservation/restoration
- Wetlands evaluation
- Dam safety/failure
- Flood-damage reduction
- Flood-plain management
- Coastal-zone management/protection



INVESTIGATIONS FUNDING (3)



- Flood Plain Management Services (National program)
- Program services available to state, regional and local governments, Tribes and other public agencies without charge. (to others and private sector on a 100% cost-recovery basis)
- Types of services include: flood-plain delineation and management, flood-hazard evaluation, flood warning and preparedness, flood-damage reduction, flood-proofing, etc.

- Virginia Silver Jackets
- A program that brings together multiple agencies and resources to reduce flood risk



CONSTRUCTION FUNDING



- For authorized projects in Coastal Storm Risk Management, Flood Risk Management, Aquatic Ecosystem Restoration, Navigation and other purposes (line items in budget)
- Generally requires a non-Federal sponsor to enter into a project partnership agreement (PPA) with the Corps
- Cost shares for sponsor are generally 35% for flood, coastal,
 and ecosystem restoration projects, 10% to 50% for navigation
- Examples:

Lynnhaven River Basin Ecosystem Restoration Buena Vista (James R. Olin) Flood Control Norfolk Floodwall









CONTINUING AUTHORITIES PROGRAM (CAP)



- Section 14 Streambank erosion and shoreline protection
- Section 103 Hurricane storm damage reduction
- Section 107 Navigation improvement
- Section 111 Prevention/mitigation of shore damage by federal navigation projects
- Section 204 Regional sediment management/beneficial use of dredged material
- Section 205 Flood control
- Section 206 Aquatic ecosystem restoration
- Section 208 Removal of obstructions and clearing channels for flood control
- Section 1135 Project modifications for improvement of the environment



CONTINUING AUTHORITIES PROGRAM (CAP, CONTINUED)



- The Corps has authority delegated from Congress to plan, design and construct these projects in partnership with non-Federal sponsors. Projects have varying cost limits.
- First \$100,000 of study cost is 100% Federal, after that, study is shared 50/50
- Design and Construction cost shares are typically the same as larger projects – 35% for flood, coastal and ecosystem restoration, 10% for shallow draft navigation
- Examples: Tangier Jetty, Amherst County Streambank







OTHER PROGRAMS





An Innovative Approach to Project Financing

By providing long-term, low cost loans, the U.S. Army Corps of Engineers through the Corps Water Infrastructure Financing Program (CWIFP), as authorized by the Water Infrastructure Finance and Innovation Act (WIFIA), enables local investment in infrastructure projects that address community water resource needs, promote economic prosperity, and improve environmental quality.



Latest News!!!

The Corps Water Infrastructure Financing Program (CWIFP) received funding for the first time ever in the Fiscal 2021 Energy and Water Development and Related Agencies Appropriations Act signed into law on December 27, 2020 as part of the Fiscal 2021 Consolidated Appropriations Act. The initial appropriations for the CWIFP includes \$12 million for credit subsidy and \$2.2 million for administration of the USACE program. This will allow USACE to issue up to \$950 million in loans focused on projects to maintain, upgrade and repair dams identified in the National Inventory of Dams owned by nonfederal entities. The news release on the CWIFP funding can be found here.



OTHER PROGRAMS



- New initiatives in Water Resources Development Act of 2020 (WRDA 2020, enacted Dec. 27, 2020 as part of P.L. 116-260)
- Section 111 Resiliency Planning Assistance, subsection (b)
- Implementation guidance is in development
 - 18 (b) Prioritzing Flood Risk Resiliency Tech-
 - 19 NICAL ASSISTANCE.—In carrying out section 206 of the
 - 20 Flood Control Act of 1960 (33 U.S.C. 709a), the Sec-
 - 21 retary shall prioritize the provision of technical assistance
 - 22 to support flood risk resiliency planning efforts of eco-
 - 23 nomically disadvantaged communities or communities sub-
 - 24 ject to repetitive flooding.



OTHER PROGRAMS



- New initiatives in Water Resources Development Act of 2020
- Section 118. Pilot Programs Implementation guidance is in development
 - 13 SEC. 118. PILOT PROGRAMS ON THE FORMULATION OF
 - 14 CORPS OF ENGINEERS PROJECTS IN RURAL
 - 15 COMMUNITIES AND ECONOMICALLY DIS-
 - 16 ADVANTAGED COMMUNITIES.
 - 17 (a) In General.—The Secretary shall establish and
 - 18 implement pilot programs, in accordance with this section,
 - 19 to evaluate opportunities to address the flood risk manage-
 - 20 ment and hurricane and storm damage risk reduction
 - 21 needs of rural communities and economically disadvan-
 - 22 taged communities.



CORPS FUNDED PROJECTS OTHER CONSIDERATIONS



- Supplemental Appropriations
 - another funding source
 - can provide relief from cost share requirements
- Ability to Pay for Flood Control Projects
- Environmental Justice
- Non-Structural Features
- Natural and Nature-Based Features
- Economically Disadvantaged Communities
- Tribal Assistance Program
- Chesapeake Bay Programs Sections 510 and 704(b)
- Environmental Infrastructure
- Beneficial Use of Dredged Material
- Inspection of Completed Flood Control Works



USEFUL LINKS



President's Budget:

https://www.whitehouse.gov/omb/fy-2022-discretionary-request/

Continuing Authorities Program:

https://www.nao.usace.army.mil/Missions/Civil-Works/CAP/

Planning Assistance to States:

https://www.nao.usace.army.mil/Business-With-Us/Flood-Plain-Management/PAS/

Flood Plain Management Services:

https://www.nao.usace.army.mil/Business-With-Us/Flood-Plain-Management/

Virginia Silver Jackets:

https://silverjackets.nfrmp.us/State-Teams/Virginia



USEFUL LINKS (2)



Water Infrastructure Financing Program:

https://www.usace.army.mil/Missions/Civil-Works/Infrastructure/revolutionize/CWIFP/

WRDA 2020 Implementation Guidance (under development):

https://www.usace.army.mil/Missions/Civil-Works/Project-Planning/Legislative-Links/wrda_2020/wrda2020_impguide/

Tribal Assistance:

https://www.spa.usace.army.mil/Portals/16/docs/civilworks/tribal/guide.pdf





Questions/Comments?

Chief, Programs and Civil Works Branch Richard Klein, P.E.

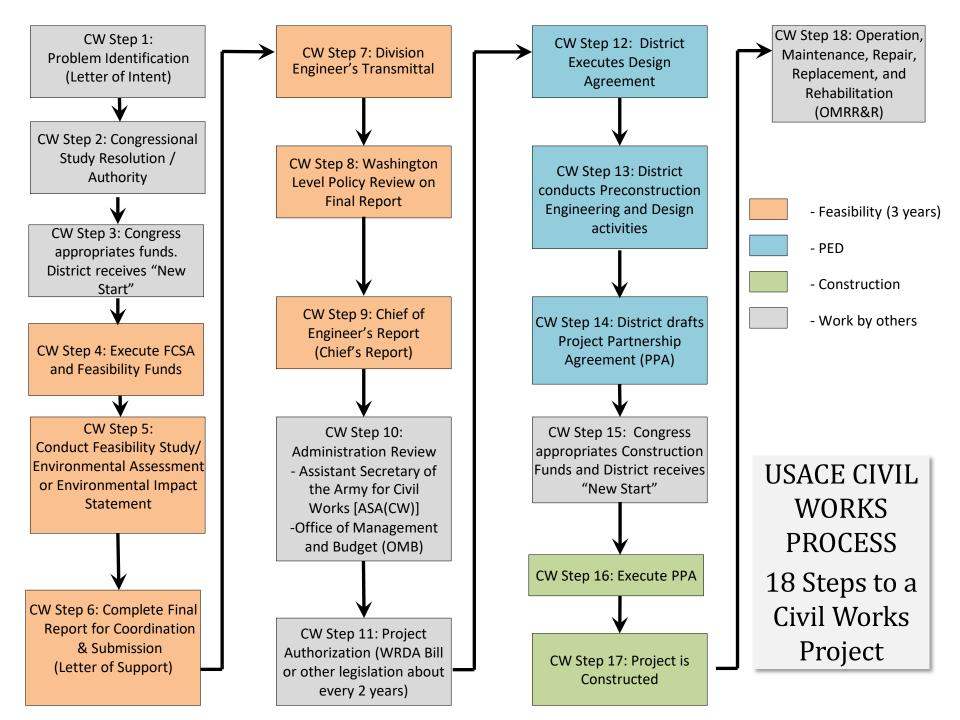
(757) 201-7243

Mobile (757) 672-7084 Richard.L.Klein@usace.army.mil





BACKUP SLIDES



			BUDGET CYCLE											
		BUDGET	ОСТ	NOV	DEC	JAN	FEB	MAR	APR	MAY	JUN	JUL	AUG	SEP
Start I	Here		Budge	t Guidance	Developme	ent (OMB, HQ), provision to		Districts develop		HQ Budget Review		Budget Presented to		Budget Presented
Start	ne ne	FY+2 Divisions and				d Districts.	istricts. budget requests		and Approval		SEC ARMY		to OMB	
		FY+1	OMB Passback Presi			dent Budget to Congress		_	Congressional Hearings Budget Resolutions		Appropriations Bills		President Signs Appropriations Bill	
		FY		Funding Allocated to Districts. May be limited if CRA.					Pr	oject Wor	·k			



VIRGINIA FLOOD RISK GUIDE



















FLOOD RISK GUIDE FOR LOCAL OFFICIALS SUMMARY

The Virginia Silver Jackets Team brings together federal, state, and local agencies to collaborate on flood risk issues. The program supports sharing of knowledge, resources, and experiences amongst agencies to achieve effective, long-lasting solutions.

The Silver Jackets (SJ) Program was formed by the U.S. Army Corps of Engineers (USACE) through its National Flood Risk Management Program. All states, except Hawaii, have Silver Jackets teams. Teams are typically led by a USACE District and one State agency. The Virginia SJ team was established in 2010 and is currently led by the USACE Norfolk District and the Virginia Department of Conservation and Recreation (DCR).

Through the SJ Program, the Virginia team identified the need for a complete resource on programs available to communities during all stages of flood events. Other state Silver Jackets teams have successfully created similar documents. Local, state, and federal agencies offer programs to assist in the event of a disaster, but it may be difficult to navigate with all of the programs available. This guide simplifies what programs are available, when they can be used, and how to get involved.

The Virginia Flood Risk Guide will be distributed to local floodplain administrators and emergency management personnel, and will be available online for government officials, communities, and individuals across Virginia. Officials can leverage the resources outlined in this document to help their communities prepare for a flood event, gather data as events occur, manage the recovery, and implement mitigation strategies to minimize impacts from future events. The guide will be reviewed and updated annually to ensure it provides current information.

Multiple agencies partnered to create the Flood Risk Guide for the Commonwealth of Virginia. Agencies who contributed to this guide include: the U.S. Army Corps of Engineers, Virginia Department of Conservation and Recreation, Virginia Department of Emergency Management, Natural Resources Conservation Service, Federal Emergency Management Agency, National Weather Service, and U.S. Geological Survey.



FLOOD RISK GUIDE FOR LOCAL OFFICIALS SUMMARY

CHAPTER 1 FLOOD RISK MANAGEMENT LIFE CYCLE	6
CHAPTER 2 CROSSWALK OF PROGRAMS	7
CHAPTER 3 MITIGATION MEASURES	13
HAZARD MITIGATION PLANNING	15
3.1.1 FEDERAL PROGRAMS	15
3.1.2 STATE PROGRAMS	20
3.1.3 REGIONAL PROGRAMS	23
3.1.4 BEST PRACTICES—HAZARD MITIGATION	24
RECOVERY PLANNING	
3.2.1 FEDERAL PROGRAMS	
3.2.2 STATE PROGRAMS	29
3.2.3 NON-GOVERNMENTAL ORGANIZATIONS/VOLUNTEERS	30
EFFECTIVE ALERT/WARNING SYSTEM	30
3.3.1 NATIONAL WEATHER SYSTEM	30
3.3.2 EMERGENCY ALERT SYSTEM (EAS)	31
3.3.3 VIRGINIA EMERGENCY ALERT SYSTEM	31
3.3.4 LOCAL ALERT SYSTEMS	32
SHELTERING	32
3.4.1 SHELTER-IN-PLACE	32
3.4.2 PUBLIC SHELTERS	32
VOLUNTEER PREPARATION	32
3.5.1 PRE-EVENT VOLUNTEER TRAINING	33
3.5.2 HOW TO VOLUNTEER	33
3.5.3 COMMUNITY EMERGENCY RESPONSE TEAM	33
3.5.4 NON-GOVERNMENTAL ORGANIZATIONS/VOLUNTEERS TRAINING	33
CHAPTER 4 PRIOR TO AND DURING A FLOOD EVENT	
STATUS INFORMATION	33
4.1.1 STATE PROGRAMS	33
4.1.2 FEDERAL PROGRAMS	34



4.1.3 NON-GOVERNMENTAL ORGANIZATIONS37
EVACUATION
4.2.1 STATE PROGRAMS
DISASTER DECLARATIONS
4.3.1 AUTHORITY TO DECLARE DECLARATIONS
4.3.2 STATE EMERGENCY DECLARATION PROCESS
4.3.3 STATE OF VIRGINIA THREAT LEVELS
FEDERAL DECLARATION PROCESS
4.4.1 MAJOR DECLARATION PROCESS
4.4.2 EMERGENCY DECLARATION
LOCAL DECLARATIONS
CHAPTER 5 IMMEDIATE NEEDS POST-EVENT
SAFETY INFORMATION
VOLUNTEER/NON-GOVERNMENTAL ORGANIZATIONS 40
5.2.1 VIRGINIA VOLUNTARY ORGANIZATIONS IN DISASTER (VAVOAD) 40
REGIONAL ASSISTANCE
STATE ASSISTANCE42
5.4.1 VIRGINIA DEPARTMENT OF EMERGENCY MANAGEMENT 42
5.4.1 VIRGINIA NATIONAL GUARD43
5.4.2 VIRGINIA 2-1-1
FEDERAL ASSISTANCE43
4.4.1 UNITED STATES ARMY CORPS OF ENGINEERS (USACE) 43
5.5.2 UNITED STATES GEOLOGICAL SURVEY (USGS)43
5.5.3 U.S. DEPARTMENT OF TRANSPORTATION44
5.5.4 DAMAGE ASSESSMENTS
DEBRIS REMOVAL
5.6.1 TEMPORARY DEBRIS STAGING AREAS
5.6.2 DEBRIS MANAGEMENT PLANNING45
5.6.3 INDIVIDUALS' DEBRIS
5.6.4 FLOODPLAIN MANAGEMENT REQUIREMENTS
CHAPTER 6 LONG-TERM NEEDS



FEDERAL ASSISTANCE PROGRAMS	49
6.1.1 FEDERAL EMERGENCY MANAGEMENT AGENCY	49
6.1.2 DEPARTMENT OF HOUSING AND URBAN DEVELOPMENT	50
6.1.3 UNITED STATES ARMY CORPS OF ENGINEERS	50
6.1.4 U.S. DEPARTMENT OF AGRICULTURE	52
6.1.5 SMALL BUSINESS ASSOCIATION (SBA)	55
6.1.6 NATIONAL OCEANIC AND ATMOSPHERIC ADMINISTRATION	55
6.1.7 NATIONAL SCIENCE FOUNDATION	55
6.1.8 U.S. ENVIRONMENTAL PROTECTION AGENCY	56
6.1.9 U.S. DEPARTMENT OF TRANSPORTATION	56
6.1.10 INTERNAL REVENUE SERVICE (IRS)	57
6.1.11 U.S. DEPARTMENT OF LABOR	58
STATE ASSISTANCE PROGRAMS	58
6.2.1 DCR	58
REGIONAL ASSISTANCE PROGRAMS	59
6.3.1 PLANNING DISTRICT COMMISSIONS (PDC)	59
PRIVATE ASSISTANCE PROGRAMS	59
6.4.1 VIRGINIA ENVIRONMENTAL ENDOWMENT	59
CHAPTER 7 DOCUMENTING THE DISASTER	60
DAMAGE ASSESSMENTS & PERMITTING INITIAL DAMAGE	
ASSESSMENTS (IDA)	
STORING DATA	
HIGH WATER MARKS	
NOAA/NWS STORM DATA	
CHAPTER 8 CONTACT LIST	
CHAPTER 9 COMMUNITY SECTION	
APPENDIX A: COMMONLY USED ABBREVIATIONS	66



1

FLOOD RISK MANAGEMENT LIFE CYCLE

The flood risk management life cycle includes four stages, identified below. Each stage includes a variety of federal, state, and local programs that can be leveraged.

Event

The flood event involves response, recovery, mitigation, and preparation and training. The event may result in loss of life and damage to property, infrastructure, and the environment - prompting communities to take steps to minimize effects in the future.

1. Response

Just prior to and during the flood event, an immediate response comes from emergency personnel, non-profits, volunteer organizations, state government, local government, and possibly federal government. Response programs help minimize physical and economic damages to a community.

2. Recovery

Flood events can have drastic physical and economic effects on communities. Recovery programs help communities, individuals, and businesses get back to functioning normally.

3. Mitigation

Communities can implement strategies to minimize impacts of future flood events. A variety of programs help improve infrastructure, policies, and awareness to make communities more resilient.

4. Preparation and Training

As floods may occur at almost any time of the year, preparation and training must be continuous activities. By preparing and training, local officials and potential volunteers are able to increase the efficiency and productivity of a response to an event.



Figure 1: Flood Event Life Cycle



CROSSWALK OF PROGRAMS

VIRGINIA FLOOD RISK GUIDE CROSSWALK OF AVAILABLE PROGRAMS							
	SECTION	MITIGATION/ PLANNING	PREPARATION/ TRAINING	EVENT/ RESPONSE	RECOVERY		
FEDERAL							
Federal Emergency Manageme	nt Agency (FEMA)					
National Flood Insurance Program (NFIP)	3.1.1	X	х				
Hazard Mitigation Grant Program (HMGP)	3.1.1				х		
Flood Mitigation Assistance (FMA) Program	3.1.1	Х	Х				
Community Rating System (CRS)	3.1.1	х	Х				
Public Assistance (PA) Program	3.1.1				х		
Individual Assistance (IA) Program	3.1.1				х		
Individuals and Households Program (IHP)	6.1.1				х		
Pre-Disaster Mitigation Program (PDM)	3.1.1						
Hurricane Liaison Team (HLT)	4.1.1	Х		Х			
National Dam Safety Program (NDSP)	3.1.1	Х	Х		х		
Damage Assessments	5.5.3				х		
Environmental Planning and Historic Preservation (EHP)	3.1.1	Х			х		
Office of Infrastructure Protecti	on (IP)						
IP Region III – Emergency Communication	3.1.3	Х	Х	Х			
U.S. Army Corps of Engineers (l	JSACE)						
Flood Plain Management Services (FPMS) Program	6.1.3	Х	Х		х		
Continuing Authorities Program (CAP)	6.1.3	Х	X		х		

VIRGINIA FLOOD RISI	VIRGINIA FLOOD RISK GUIDE CROSSWALK OF AVAILABLE PROGRAMS							
	SECTION	MITIGATION/ PLANNING	PREPARATION/ TRAINING	EVENT/ RESPONSE	RECOVERY			
Planning Assistance to States (PAS) Program	6.1.3	х	X		Х			
Silver Jackets Program	3.1.1	Х	Х		Х			
Rehabilitation and Inspection Program (RIP)	6.1.3				Х			
National Levee Safety Program	6.1.3	Х	X	Х	Х			
General Investigation (GI)	3.1.1	Х	Х		Х			
Nationwide Permit	6.1.3				Х			
Navigation Program	6.1.3				Х			
Temporary Power	5.5.1			Х	Х			
National Oceanic and Atmosphe	eric Adminis	tration (NOAA)/	National Weather	Service (NW	S)			
Advanced Hydrologic Prediction System (AHPS)	4.1.1	X		x	x			
National Water Model (NWM)	4.1.1		х	х				
National Hurricane Center (NHC)	4.1.1		X	х				
Climate Prediction Center (CPC)	4.1.1		X	х	Х			
Office for Coastal Management Grants	4.1.1	Х			Х			
NWS Weather Forecast Offices (WFOs)	4.1.1		Х	х	Х			
NWS River Forecast Centers (RFCs)	4.1.1		Х	х	Х			
StormReady Program	4.1.1	х	х	х	Х			
Virginia Sea Grant (VASG)	6.1.6	Х	Х		Х			
U.S. Department of Housing and	d Urban Dev	velopment (HUD)					
Community Disaster Block Grant Disaster Recovery Program (CDBG-DR)	6.1.2				Х			
Community Disaster Block Grant National Disaster Resilience Competition (CDBG-NDR)	6.1.2				х			



		MITIGATION/	PREPARATION/	EVENT/	
	SECTION	PLANNING	TRAINING	RESPONSE	RECOVERY
Natural Resources Conservation	Service (N	IRCS)			
Emergency Watershed Protection (EWP) Program	6.1.4				Х
Watershed and Flood Prevention Program	3.1.1	X			
Watershed Surveys and Planning	3.1.1	X			
Watershed Rehabilitation (Dam Rehabilitation)	6.1.4	Х			Х
Farm Service Agency (FSA)					
Emergency Conservation Program (ECP)	6.1.4				х
Emergency Farm Loans	6.1.4				Х
Tree Assistance Program (TAP)	6.1.4				Х
Non-insured Crop Disaster Assistance Program (NAP)	6.1.4				Х
Conservation Reserve Program (CRP)	6.1.4	Х			Х
Rural Development (RD)					
Business and Industrial Loan Guarantees	6.1.4				х
Community Facilities Direct Loan & Grant Program	6.1.4				Х
Water & Waste Disposal Revolving Loan Funds	6.1.4				Х
Single Family Housing Repair & Loan Grants	6.1.4				Х
Mutual Self-Help Housing Technical Assistance Grants	6.1.4				Х
Multi-Family Housing Rental Assistance	6.1.4				Х
U.S. Department of Energy					
Energy Assurance Planning	3.2.1	х			
National Science Foundation (N	SF)				
Human, Disasters, and the Build Environment Grants	6.1.7	х	X		



	SECTION	MITIGATION/ PLANNING	PREPARATION/ TRAINING	EVENT/ RESPONSE	RECOVERY
U.S. Geological Survey (USGS)					
Flood Inundation Mapping (FIM)		Х	Х		
WaterWatch	4.1.1		Х	Х	
Flood Event Viewer	5.5.2			Х	
Landslides Hazard Program	4.1.1	Х	Х	Х	Х
U.S. Small Business Associatio	n (SBA)				
Home and Personal Property Loans	6.1.5				Х
Business Physical Disaster Loans	6.1.5				Х
Economic Injustice Disaster Loans	6.1.5				Х
Military Reservists Economic Injury Loans	6.1.5				Х
Federal Highway Administration	n (FHWA)				
Highway Emergency Relief Program (ER)	6.1.9				Х
Federal Transit Administration	(FTA)				
Emergency Relief (ER)	6.1.9		Х	Х	Х
Federal Railroad Administration	n (FRA)				
Railroad Rehabilitation & Improvement Financing (RRIF) Program	6.1.9		Х		Х
Federal Aviation Administration	r (FAA)				
Airport Improvement Program (AIP)	6.1.9		х		Х
U.S. Environmental Protection	Agency (EP	4)			
Clean Water State Revolving Fund (CWSRF)	6.1.8	Х	х		Х
Drinking Water State Revolving Fund (DWSRF)	6.1.8	Х	х		Х
Internal Revenue Service (IRS)					
Disaster Casualty Loss	6.1.10				Х
U.S Department of Labor					
Disaster Unemployment Assistance (DUA) Program	6.1.11				х



VIRGINIA FLOOD RISK	GUIDE (CROSSWAL	K OF AVAILA	BLE PROG	RAMS
	SECTION	MITIGATION/ PLANNING	PREPARATION/ TRAINING	EVENT/ RESPONSE	RECOVERY
STATE					
Virginia Department of Transporta	tion (VDOT))			
Virginia 5-1-1	4.1.1		X	X	Х
Hurricane Evacuation Routes/Guide	4.2.1		Х	Х	
Virginia Department of Conservation	on and Rec	reation (DCR)			
Floodplain Management Program	3.1.2	Х	Х		Х
Virginia Flood Risk Information System	3.1.2	Х	х		
Dam Safety Program	3.1.2		Х		Х
Dam Safety Inventory System	3.1.2	Х	Х		
Dam Safety, Floodplain Prevention and Protection Assistance Grants	3.1.2	х	Х		Х
Virginia Department of Emergency	Managem	ent (VDEM)			
Local Emergency Recovery Plan	3.2.2	Х			Х
Emergency Management Grants	3.2.2				Х
Shelter Coordination	3.4.2			Х	Х
VA Flood Observation and Warning Network (IFLOWS)	4.1.1			х	
Virginia Department of Environme	ntal Quality	(DEQ)			
Clean Water State Revolving Fund (CWSRF) Program	6.1.8	X	х		Х
Virginia Clean Water Revolving Loan Fund (VCWRLF) Program	6.1.8	X	X		х
Virginia Department of Health					
Drinking Water State Revolving Fund (DWSRF) Program	6.1.8	X	X		х
Virginia Department of Social Serv	rices				
Virginia 2-1-1	5.2				Х
Virginia National Guard					
Disaster Response	5.4.1			Х	Х
REGIONAL Planning District/Regio	nal Commi	ssions (PDC/RO	C)		
Accomack-Northampton PDC	3.1.3		X		Х
Central Shenandoah Valley PD	3.1.3		Х		Х
Cumberland Plateau PDC	3.1.3		X		Х



	SECTION	MITIGATION/ PLANNING	PREPARATION/ TRAINING	EVENT/ RESPONSE	RECOVERY
Commonwealth RC	3.1.3		X		Х
Crater PDC	3.1.3		Х		Х
George Washington RC	3.1.3		Х		Х
Hampton Roads PDC	3.1.3		Х		х
LENOWISCO PDC	3.1.3		Х		Х
Middle Peninsula PDC	3.1.3		Х		х
Mount Rogers PDC	3.1.3		Х		Х
New River Valley RC	3.1.3		Х		Х
Northern Neck PDC	3.1.3		Х		Х
Northern Shenandoah Valley RC	3.1.3		Х		Х
Northern Virginia RC	3.1.3		Х		Х
Rappahannock-Rapidan RC	3.1.3		Х		Х
Richmond Regional PDC	3.1.3		Х		Х
Region 2000 LGC	3.1.3		Х		х
Roanoke Valley-Alleghany RC	3.1.3		Х		Х
Southside PDC	3.1.3		Х		Х
Thomas Jefferson PDC	3.1.3		Х		Х
West Piedmont PDC	3.1.3		Х		Х
Regional Volunteer Organizations	Active in D	Disaster (VOAD)			
Northern	3.2.3			Х	Х
Peninsula	3.2.3			Х	Х
South Central	3.2.3			Х	Х
Southeastern	3.2.3			Х	Х
Virginia Capital Area	3.2.3			Х	Х
VOLUNTEER					
Virginia Voluntary Organizations in Disaster (VAVOAD)	5.2.1			Х	Х
American Red Cross	5.2.1			Х	Х
The Salvation Army	5.2.1			Х	X
Federation of Virginia Food Banks	5.2.1			Х	Х
Points of Light, Hands on Network	5.2.1			Х	Х
United Way	5.2.1			Х	Х



VIRGINIA FLOOD RISK GUIDE CROSSWALK OF AVAILABLE PROGRAMS							
	SECTION	MITIGATION/ PLANNING	PREPARATION/ TRAINING	EVENT/ RESPONSE	RECOVERY		
PRIVATE							
Virginia Environment Endowment (VEE)	6.4.1	Х			Х		
National Fire Protection Association (NFPA)	4.1.2	Х			Х		

MITIGATION MEASURES

VIRGINIA FLOOD RISK GUIDE CROSSWALK OF AVAILABLE PROGRAMS							
	SECTION	MITIGATION/ PLANNING	PREPARATION/ TRAINING	EVENT/ RESPONSE	RECOVERY		
New Construction (Floodwalls, Levees, etc.)							
Federal Emergency Manageme	ent Agency (FEMA)					
Hazard Mitigation Grant Program (HMGP)	3.1.1	Х	X		X		
U.S. Army Corps of Engineers (USACE)							
Continuing Authorities Program (CAP)	3.1.1	Х	Х		X		
General Investigation (GI)	3.1.1	Х	X		X		
Repair Existing Measures (Floo	dwalls, etc.)					
U.S. Army Corps of Engineers (I	JSACE)						
Rehabilitation and Inspection Program (RIP)	6.1.3				X		
Natural Resources Conservation	n Service (I	NRCS)					
Emergency Watershed Protection (EWS Program)	6.1.4				х		



VIRGINIA FLOOD RISK GUIDE CROSSWALK OF AVAILABLE PROGRAMS							
	SECTION	MITIGATION/ PLANNING	PREPARATION/ TRAINING	EVENT/ RESPONSE	RECOVERY		
Nonstructural Measures (Acqui	sition, Elev	ation, Floodprod	of)				
Federal Emergency Manageme	ent Agency ((FEMA)					
Hazard Mitigation Grant Program (HMGP)	3.1.1	X	х				
U.S. Army Corps of Engineers (I	JSACE)						
Continuing Authorities Program (CAP)	3.1.1	X	Х		х		
General Investigation (GI)	3.1.1	Х	Х		Х		
Risk Analysis							
Federal Emergency Management Agency (FEMA)							
Hazard Mitigation Grant Program (HMGP)	3.1.1	Х			Х		
U.S. Army Corps of Engineers (USACE)							
Floodplain Management Services (FPMS)	3.1.1	Х			х		
Silver Jackets (SJ)	3.1.1	Х			Х		
Planning Assistance to States	6.1.3	Х			Х		
Department of Conservation ar	nd Recreation	on (DCR)					
Floodplain Management Program	3.1.2	х			Х		
Dam Safety Program	3.1.2	Х			Х		
Modeling							
U.S. Army Corps of Engineers (JSACE)						
Floodplain Management Services (FPMS)	3.1.1	Х			Х		
Silver Jackets (SJ)	3.1.1	Х			Х		
Planning Assistance to States	6.1.3	Х			Х		
Public Outreach							
Federal Emergency Manageme	ent Agency ((FEMA)					
Community Rating System	3.1.1	Х					
U.S. Army Corps of Engineers (USACE)							
Floodplain Management Services (FPMS)	3.1.1	Х					
Silver Jackets (SJ)	3.1.1	Х					



3.1 HAZARD MITIGATION PLANNING

Hazard mitigation planning is the process of analyzing current risks for a particular location and implementing projects or programs that will reduce loss of life and damages from a future event. Mitigation activities can range from a constructed project, planning study, training of local staff and volunteers, to public outreach. Communities can use data and their own understanding of their assets and vulnerabilities to maximize project results to increase health, safety and financial risk. Investing in hazard mitigation can help communities save money from infrastructure damage and, possibly, protect the environment.

3.1.1 Federal Programs

FEMA Public Assistance (PA) Program

The FEMA PA Grant Program offers federal assistance to state, local, and tribal governments as well as private non-profit organizations. This program helps communities recover quickly by providing funding for debris removal, emergency protection measures, and restoration of public facilities and non-profit organization facilities. Federal funding is not less than 75 percent and the state funding is up to 25 percent. The PA Program is only available after the President has declared a disaster.

https://www.fema.gov/public-assistance-local-state-tribal-and-non-profit

FEMA Individual Assistance (IA) Program

Individuals and families often suffer devastating losses during disasters. FEMA offers assistance after a presidentially-declared disaster to individuals or families whose homes were damaged.

https://www.disasterassistance.gov

FEMA Hazard Mitigation Grant Program (HMGP)

The Hazard Mitigation Grant Program (HMGP) provides post-disaster federal assistance for long term hazard mitigation measures following major disaster declarations. Funding is available to implement projects in accordance with State, Tribal, and local priorities. The goal of this program is to create more resilient communities and avoid damage to lives and property. The projects selected are funded with up to 75 percent of federal money and 25 percent from state government, local government, or the property owner.

https://www.fema.gov/hazard-mitigation-grant-program

Examples of hazard mitigation ideas can be found here:

https://www.fema.gov/media-library-data/20130726-1904-25045-

0186/fema_mitigation_ideas_final508.pdf



FEMA Flood Mitigation Assistance (FMA) Grant Program

The Flood Mitigation Assistance (FMA) program provides funds on an annual basis so that measures can be taken to reduce or eliminate risk of flood damage to buildings insured under the National Flood Insurance Program (NFIP). The FMA Program was created to reduce the amount of claims filed under the NFIP. In order to receive funding through the FMA, the applicant must have adopted a FEMA-approved Hazard Mitigation Plan and must be participating in NFIP.

For more information on eligible projects see:

https://www.fema.gov/flood-mitigation-assistance-grant-program

FEMA Pre-Disaster Mitigation (PDM) Grant Program

The PDM program is designed to assist States, Territories, Indian Tribal governments and local communities to implement a sustained pre-disaster natural hazard mitigation program to reduce overall risk to the population and structures from future hazard events – and thereby increase reliance. Local Hazard Mitigation Plans are usually funded through this grant, which is offered to the state annually. Hazard Mitigation Plans must be updated every 5 years and are a pre-requisite to Public Assistance parts C-G. See figure 2 for the 5-year planning cycle for these plans.

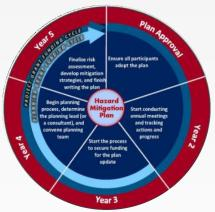


Figure 2: Hazard Mitigation Plan Life Cycle

FEMA National Flood Insurance Program (NFIP)

The NFIP provides affordable flood insurance for communities to protect homeowners and business owners from damages of flooding. Communities are required to adopt and enforce floodplain management regulations to participate in the NFIP. These floodplain management ordinances help protect communities from flood damage in areas of known risk.

The NFIP includes Special Flood Hazard Areas (SFHA), which are identified on FEMA Flood Insurance Rate Maps (FIRM). Flood insurance is required for properties located in SFHA that have a federally backed loan or received federal disaster insurance.

Community members, particularly those that are in SFHA, may need to be educated about this program along with community regulations, so they can protect themselves. Local officials should help raise awareness with the public and also play a role in educating insurance brokers, lenders,



and realtors. Flood insurance is available to homeowners, renters, and business owners no matter their flood zone as long as their community is participating in the NFIP. Flood insurance policies have a 30-day waiting period before they become effective, so it important that property owners purchase flood insurance before a disaster occurs.

https://www.fema.gov/national-flood-insurance-program

FEMA Community Rating System (CRS)

The CRS Program provides a reduction in flood insurance premiums for the implementation of floodplain management activities that go beyond the minimum requirements of the NFIP. Not only can participating communities save their residents from 5% to 45% on their flood insurance premiums, but the activities the community pursues under this program help make them more flood resistant.

Communities can often leverage information they already have to gain CRS points. There are four series of activities; Series 300 – Public Information, Series 400 – Mapping and Regulations, Series 500 Flood Damage Reduction, and Series 600 – Flood Preparedness. The discount a community receives is dependent upon how many points they earn by implementing up to 19 activities (94 elements) that lie within these series. There is also extra credit available for communities that hold higher standards outside the SFHA.

Local CRS User Groups support communities that participate, or would like to participate in the program, by sharing information and even working on joint projects. More information can be found here:

https://crsresources.org/

https://www.fema.gov/national-flood-insurance-program-community-rating-system

The CRS Coordinator's Manual is available online here:

https://crsresources.org/manual/

FEMA Environmental Planning and Historic Preservation (EHP)

The Environmental Planning and Historic Preservation (EHP) program integrates the protection and enhancement of environmental, historic, and cultural resources into FEMA's mission, programs and activities; ensures that FEMA's activities and programs related to disaster response and recovery, hazard mitigation, and emergency preparedness comply with federal environmental and historic preservation laws and executive orders; and provides environmental and historic preservation technical assistance to FEMA staff, local, State and Federal partners, and grantees and subgrantees.

https://www.fema.gov/office-environmental-planning-and-historic-preservation



FEMA National Dam Safety Program (NDSP)

The NDSP provides technical assistance, grant funds, and research to states in order to reduce risk of dam failure. Grants can be used to train state personnel, increase inspections, increase submissions of Emergency Action Plans, expedite permit review, improve coordination, inspect of dams to repair, or conduct workshops on dam safety.

https://www.fema.gov/national-dam-safety-program

USACE General Investigations (GI)

The GI Program is a platform to solve water resource problems. The Projects involve a feasibility study and, if the selected alternative is approved by Congress, a construction project. Projects funded under the GI program can vary in size and cost, but all serve to protect communities from future disasters and limit loss of life and property.

USACE Continuing Authorities Program (CAP)

The CAP Program allows the USACE to plan, design, and implement certain water resources projects in conjunction with a local sponsor. This program and nine different legislative authorities for nine different types of projects, some of which specifically address long-term needs of communities affected by flood events:

Streambank and Shoreline Protection - Section 14 of the Flood Control Act of 1946

- Hurricane and Storm Beach Erosion and Damage Control Section 103 of the River and Harbor Act of 1962
- Flood Control Section 205 of the Flood Control Act of 1948
- Snagging and Clearing for Flood Damage Reduction Section 208 of the Flood Control Act of 1954

Each CAP project has two phases: feasibility and design/implementation. In order to begin the process, the local sponsor must submit a request for assistance letter describing the goal of the project and the sponsor's financial capability. If there is federal interest, the project will move forward with the creation of a Project Management Plan (PMP) and Federal Cost Sharing Agreement (FCSA). The feasibility phase will be concluded with a document, deciding how to move forward in the design and implementation phase.

CAP projects, although smaller than GI projects, also mitigate damages of disasters.

USACE Silver Jackets (SJ) Program

The SJ Program is a collaborative effort between federal and state agencies to evaluate problems relating to flood risk and implement initiatives to help reduce this risk. Silver Jackets interagency teams are a valuable resources because of their diverse knowledge to share information and access to a



variety of resources. The teams work on all issues surrounding flood risk, including hazard mitigation. For more information on the Virginia Silver Jackets team: https://silverjackets.nfrmp.us/State-Teams/Virginia

USACE Floodplain Management Services (FPMS)

Under the FPMS Program, USACE can provide a variety of technical services and guidance. Potential projects include mitigation studies, hydraulic modeling, floodplain mapping, inundation mapping, etc. These projects are completely federally funded.

NRCS Watershed Surveys and Planning (WSP)

The WSP provides funding for surveys and plans to identify land treatment and nonstructural solutions to water resources problems. Appropriations vary, but funding is available to carry out these projects. NRCS also provides technical assistance.

https://www.nrcs.usda.gov/wps/portal/nrcs/main/national/programs/landscape/wsp/

NRCS Watershed and Flood Prevention Operations (WFPO) Program

The WFPO Program helps federal, state, local, and tribal governments prevent damage to watersheds through providing technical and financial assistance for a variety of projects. Projects can be up to 250,000 acres and at least 20 percent of total benefits must relate to agriculture. Funding depends on the climate at the time.

https://www.nrcs.usda.gov/wps/portal/nrcs/detail/national/programs/landscape/wfpo/?cid=nrcs143 008271

NOAA Office for Coastal Management

The Office for Coastal Management operates four programs: National Coastal Zone Management Program, National Estuarine Research Reserves, NOAA Coral Reef Conservation Program, and Digital Coast.

The Coastal Zone Management Program is federal partnership with a state or territory to address coastal issues by protecting resources, managing development with respect to need, and coordinating actions. A Coastal and Estuarine Land Conservation Plan (CELCP) was created for the program. Funding is available to implement measures from NOAA.

https://coast.noaa.gov/states/virginia.html

The National Estuarine Research Reserves is a program in which 29 coastal sites are studied with funding and guidance from NOAA with local management via state or university partner. The Chesapeake Bay, in Virginia, is one of the 29 sites and is managed by Virginia Institute of Marine Science and the College of William and Mary. Information on the site: https://coast.noaa.gov/nerrs/reserves/chesapeake-bay-va.html



NOAA's Digital Coat provides data, tools, and training that may be valuable for local officials:

https://coast.noaa.gov/digitalcoast

NOAA/NWS Flood Safety

NOAA/NWS hosts a web page with numerous resources related to flooding.

http://www.floodsafety.noaa.gov.



DHS Office of Infrastructure Protection

The Office of Infrastructure Protection (IP) is responsible for identifying and managing threats to the nation's critical infrastructure, including natural disasters. The IP provides information to the owners of the infrastructure (state, local, tribal, and territorial partners) and helps these partners manage these assets and respond after an event.

The IP regional offices correlate to FEMA regional offices; therefore, Virginia is served by Region III located in Philadelphia, PA.

For more information, visit the IP website: https://www.dhs.gov/office-infrastructure-protection

To contact IP Region III: IPRegion3@hq.dhs.gov

3.1.2 State Programs

DCR Floodplain Management Program

The Floodplain Management Program was established by the Flood Damage Reduction Act of 1989. DCR serves as the coordinator of all flood protection programs and activities in the Commonwealth and is responsible for the statewide Floodplain Management Plan.

The Floodplain Program serves as the state coordinating office for the NFIP and CRS. Floodplain staff assist communities with their floodplain ordinances and maps, provide floodplain workshops and trainings, and provide technical assistance and guidance. To assist with this role, DCR has several resources available to aid localities and other agencies including the Virginia Flood Risk Information System (VFRIS), Local Floodplain Management Directory, training calendar, and a state model floodplain ordinance.

http://www.dcr.virginia.gov/floods

DCR Virginia Flood Risk Information System (VFRIS)

DCR, in collaboration with the Virginia Institute of Marine Science's Center for Coastal Resources Management, created VFRIS to best inform communities and property owners of their flood risk. It is a compilation of



information available from FEMA, FWS, ESRI GIS, and Virginia GIS, making it easy for property owners to access all of this information in one place.

Educating the public helps prepare them to avoid hazardous situations. VFRIS helps communities, real estate agents, property buyers, property owners, and others discern an area's flood risk. Understanding this risk helps local officials plan for development, and it helps property owners and others better understand flood insurance rates, potential flood mitigation options, as well as knowing where potential development restrictions will apply.

http://cmap2.vims.edu/VaFloodRisk/vfris2.html

DCR Dam Safety Program

The Dam Safety Program ensures proper design, construction, operation and maintenance of dams to protect public safety within the Commonwealth of Virginia. The program requires all dams of regulatory size to apply for an Operation and Maintenance Certificate. To receive a Regular Operation and Maintenance Certificate, the owner must have include an assessment of the dam by a licensed Professional Engineer and an Emergency Action Plan. If a dam has a deficiency but does not pose imminent danger to public safety, a Conditional Operation and Maintenance Certificate may be issued to allow the owner time to correct the deficiency.

Dams are classified with a hazard potential depending upon the downstream losses anticipated in event of failure. Hazard potential is unrelated to the structural integrity of a dam. Rather, it is directly related to potential adverse downstream impacts should the given dam fail. This program classifies dams into three categories based on hazard potential: high, significant, and low. To be in compliance with regulations, dams must be inspected by a Professional Engineer at varying times. High hazard potential dams must be inspected every two years and significant hazard potential dams must be inspected every three years. Low hazard potential dams must be inspected every six years, unless the dam would only cause damage to the property of the owner of the dam.

http://www.dcr.virginia.gov/dam-safety-and-floodplains/dam-safety-index

DCR Dam Safety Inventory System (DSIS)

DCR's Dam Safety Inventory System (DSIS) is an online application that provides information and services related to dams in Virginia. Approved users with internet access can login, view, create, and edit DCR dam data and regulatory records. DSIS was designed to store descriptive data, accept regulatory applications from system participants, provide a map service to view dams, and provide all information needed to prepare and support emergency services.



DSIS Phase 1 was completed in August 2017 and is currently being utilized by Dam Safety staff and public entities. Current efforts focus on fully populating the database with all necessary spatial, non-spatial, and electronic document data. Phase 2 is set to finish in the winter of 2019. Access to DSIS may be found here: http://www.dcr.virginia.gov/dam-safety-and-floodplains/ds-dsis

DCR Dam Safety, Flood Prevention and Protection Fund

The Dam Safety, Flood Prevention and Protection Assistance Fund includes state grants that help dam owners and Virginia localities enhance public safety and reduce the risk of dam failures and property damage from flooding. All grants are reimbursements and require a 50 percent match.

DCR grants are available to local governments to improve methods for flood prevention and protection. Grants are also available to local governments and private entities owning existing, regulated dams to improve dam safety in the Commonwealth.

http://www.dcr.virginia.gov/dam-safety-and-floodplains/dsfpm-grants

Commonwealth of Virginia Floodplain Management Plan

The Floodplain Management Plan is a comprehensive guidance document for federal, state, and local officials to address floodplain management issues common to Virginia and to assess the floodplain management needs of the Commonwealth while establishing strategies, measures, and priorities for meeting those needs.

The Plan presents the Commonwealth's strategy for the identification, planning, and mitigation of flood hazards as well as to encourage sound floodplain management. In addition, the Plan provides tools for flood hazard risk identification to enhance the knowledge and skills of local and state officials responsible for floodplain management and to promote the advancement of responsible development in and beneficial uses of floodplains.

DCR's Floodplain Management Program is currently updating the Commonwealth's Floodplain Management Plan. The current version (2005) of the Commonwealth of Virginia Floodplain Management Plan is available online here:

http://townhall.virginia.gov/l/GetFile.cfm?File=C:%5CTownHall%5Cdocroot%5CGuidanceDocs%5C199%5CGDoc_DCR_3285_v1.pdf

Commonwealth of Virginia Hazard Mitigation Plan

The Commonwealth of Virginia Hazard Mitigation Plan, updated every five years, identifies both natural and man-made hazards, and provides



strategies and actions to mitigate the risk associated with these hazards. All states must have a FEMA approved Hazard mitigation Plan to qualify for FEMA's non-emergency funding programs in addition to the Hazard Mitigation Grant Program.

The full Commonwealth of Virginia Hazard Mitigation Plan can be found here:

http://www.vaemergency.gov/wp-content/uploads/2018/03/COV-SHMP-3-2018-Public.pdf

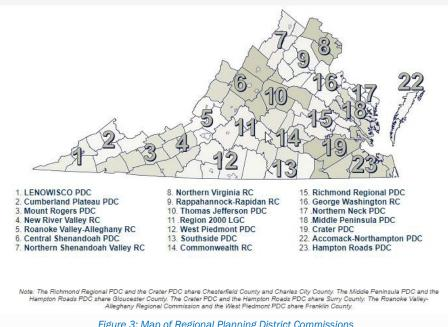


Figure 3: Map of Regional Planning District Commissions Source: http://www.vapdc.org

3.1.3 Regional Programs

Local and Regional Hazard Mitigation Plans

Hazard Mitigation Plans reflect regional and community based risk to identified hazards, and offer strategies and specific actions to reduce this risk. Natural hazards must be included, but many plans also profile manmade hazards (such as infrastructure failure). In Virginia, the state has supported the development of PDC-based hazard mitigation planning. There are 21 regional Planning District Commissions (PDCs), each made up of two or more localities. The plans are developed by multi-discipline planning teams and stakeholder groups that involve every sector in the region including utilities, hospitals, non-profits and businesses – not just



community officials. All local and regional Hazard Mitigation Plans must be updated every five years to reflect current demographics, development trends, and hazards.

The plans should be a comprehensive look at structural and nonstructural measures that could be implemented and use the hazard mitigation planning process to integrate with other community planning tools such as comprehensive and capital improvement plans. Localities should use their plans to decrease risk to safety, property damage, and ensure economic resilience.

FEMA requires localities who receive non-emergency disaster assistance to have an approved and adopted Hazard Mitigation Plan. Grants are available for developing and updating these plans through FEMA funds given to the state.

Regional and local hazard mitigation plans can be found on the regional planning commissions' websites or the VDEM website:

http://www.vaemergency.gov/emergency-management-community/emergency-management-plans/local-mitigation-plans/

Information for all PDCs including individual websites, maps, and contact information can be found here:

http://www.vapdc.org

3.1.4 Best Practices - Hazard Mitigation

Flooding is the most common and costly disaster in the country – and specifically in Virginia. However, there are many ways to reduce your home's risk of flooding, and not all of them are difficult or expensive. There are a range of actions you can take to reduce your risk of damage. To determine which might be the best for you and your home, consider following these three key steps:

1. Know Your Risk.

Anywhere it can rain, it can flood—so we all live in a flood zone, and we all live with the risk of flood damage to our property. Learn more details about your home's level of flood risk, including the type of flood zone it is in and, if available, the potential flood elevation (referred to as the "base flood elevation" on a flood map). A good place to start is FEMA's online Flood Map Service Center at www.msc.fema.gov/portal/. You can also visit the officials in your community who maintain the FEMA flood maps and elevation certificates; they may work in the local planning and zoning office or in the building department. Talk to them, your neighbors, and others about any past flood events and how high the water has risen in the past at or near your home.



2. Insure Your Property.

As a homeowner, it's important to insure your home and personal belongings. Even if your home is in a low- or moderate-risk flood zone, purchasing a flood insurance policy is highly recommended. It provides you with financial protection from a flood event. Flood damage isn't covered by standard homeowners insurance



policies, and just a few inches of floodwater can end up costing thousands of dollars in repairs. More than 25 percent of flood insurance claims come from properties that are not in an identified high-risk zone, but most homeowners in these areas are eligible for coverage at a preferred rate. Preferred Risk Policy premiums are the lowest premiums available, offering building and contents coverage for one low price.

3. Reduce Your Risk.

Decide how to prepare your family and protect your home from flooding. Consider which of the methods included in this guide are most appropriate and practical, based on your home's flood risk, and create a plan to mitigate the risk to your property. Even after a mitigation project, some risk will remain, so learn about more actions to prepare and protect your family, home, and belongings at www.ready.gov/make-a-plan.

INSIDE THE HOME/STRUCTURE

For interior areas below the potential flood elevation, consider making the following alterations:

- Protect your valuable possessions. Move important documents and other valuable or sentimental items to a safer location, well above the potential flood elevation and/or inside watertight containers.
- Seal your foundation and basement walls. Close any foundation cracks
 with mortar and masonry caulk or hydraulic cement, which expands and
 fills gaps completely. Seal walls in your basements with waterproofing
 compounds to avoid seepage. Make sure any floor drains are clear of
 obstructions.
- Install flood vents. Flood vents are small permanent openings that allow floodwater to flow freely through an enclosure such as a crawlspace or garage. Properly positioned and installed flood vents protect homes during floods by preventing water pressure buildup that can destroy walls and foundations. Flood openings may be required for lower enclosures of homes being built in high-risk flood zones, but they can also be installed in existing homes. Once installed, make sure your flood vents are kept free of debris and will allow the free-flow of floodwater.



- Install a sump pump. Sump pumps, which pump groundwater away from your home, can be an excellent defense against basement seepage and flooding. They draw in the groundwater from around the house and direct it away from the structure through drainage pipes. Be sure to choose a device with battery-operated backup, in case of electrical power failure.
- Prevent sewer backups. Install drain plugs for all basement floor drains to
 prevent sewer backups. Another recommended option, regardless of the
 potential flood elevation, is to install sewer backflow valves for all pipes
 entering the building. These devices, which allow water to flow only one
 direction, prevent floodwater and wastewater from backing up into your
 home through toilets, sinks, and other drains. They are available in a
 variety of designs that range from simple to complex, but they should be
 installed by a qualified, licensed plumber.

Use flood-resistant building materials.

- Replace wooden floorboards and carpets with ceramic tile, vinyl, rubber, or other flood-resistant materials. Use moveable rugs instead of fitted carpets.
- Replace internal walls and ceilings with flood-resistant material such as lime plaster, cement board, concrete, or pressure-treated and decayresistant wood.
- Replace wooden doors and window frames with metal or other flood resistant options.
- Raise electrical system components.
- Increase the height of electric service panels (fuse and circuit breaker boxes) and all outlets, switches, and wiring to at least 1 foot above the potential flood elevation. These modifications should be made by a licensed electrician.

Protect utilities and service equipment.

- Move the main parts of your heating, ventilation, and air conditioning (HVAC) systems to a higher floor or the attic. Consider raising other major appliances, such as washers, dryers, and hot water heaters, above the ground floor. If relocation or elevation is not possible, you can protect service equipment in place using low floodwalls and shields. Alternative options such as replacing traditional hot water heaters with tankless units should also be considered.
- Anchor indoor/outdoor fuel tanks. Anchor fuel tanks by attaching them to a large concrete slab that weighs enough to resist the force of floodwaters.

Install a flood alert system.

 A variety of flood sensors and other early warning devices can alert you to the risk of imminent flooding so that you can take preventative or protective actions before extensive damage occurs.



FLOOD PREPAREDNESS

You may be able to take additional actions immediately before an expected flood event that will prevent or reduce flood damage to your home:

- Activate flood protection devices (turn on sump pumps, close backflow valves, etc.).
- Shut off electricity at the breaker panel.
- Safeguard important paperwork and move furniture, rugs, electronics, and other valuable belongings to upper floors, or at least off the floor of the ground level.
- Elevate major appliances onto concrete blocks.
- Clean gutters, downspouts, and splash pads, along with any nearby drainage ditches or storm drains; clear snow and ice away from foundations.
- Deploy temporary flood barriers, such as portable flood gates or shields, sandbags, inflatable floodwalls, and flood skirts.

Visit the following websites:

FEMA, Protect Your Property

www.fema.gov/protect-your-property

FEMA Region III, Mitigation Division

www.fema.gov/region-iii-mitigation

FloodSmart

www.floodsmart.gov

Read more detailed publications available from FEMA:

Homeowner's Guide to Retrofitting

www.fema.gov/media-library/assets/documents/480

Reducing Flood Risk to Residential Buildings That Cannot Be Elevated.

www.fema.gov/media-library/assets/documents/109669

Protecting Your Home and Property from Flood Damage.

www.fema.gov/media-library/assets/documents/21471

Protecting Building Utility Systems from Flood Damage.

www.fema.gov/media-library/assets/documents/3729

Protect Your Property from Flooding.

www.fema.gov/media-library/assets/documents/13261

Short-term and long-term recovery planning can be key to leverage available resources and ensure a successful recovery. Individuals, organizations, local governments, and state governments need to be



3.2 RECOVERY PLANNING

aware of what steps to take immediately after an event and after the immediate risks have subsided. Preparation will reduce safety hazards and damages lost from an event, allowing communities to return to normal.

3.2.1 Federal Programs

EDA Disaster Recovery Planning

The U.S. Economic Development Association (EDA) can provide long-term recovery planning assistance under the authority of the Presidential Policy Directive – 8: National Preparedness. FEMA's National Disaster Recovery Framework establishes the Recovery Support Functions for state and federal agencies. EDA supports the community planning and capacity function as well as the economic function.



Long-term planning is vital to disaster-stricken regions. The technical assistance and financial assistance will help communities improve resiliency and avoid mistakes previously made.

https://www.eda.gov/programs/disaster-recovery/

FEMA Environmental Planning and Historic Preservation (EHP)

The EHP program ensures that historic preservation laws are also taken into account for all aspects of disaster response. FEMA has experts in historical preservation who provide assistance to historic communities.

https://www.fema.gov/office-environmental-planning-and-historic-preservation

DOE Energy Assurance Planning

The Office of Electricity Delivery & Energy Reliability (OE) provides technical assistance to state and local governments for energy assurance planning. Communities need to prepare for disasters that will cause challenges related to their energy sources. Once weaknesses are identified, local and state governments can work to improve functionality and redundancy. OE has provided grants in the past for assistance on matters relating to energy resiliency, but does not always have funding.

https://www.energy.gov/oe/services/energy-assurance/emergency-preparedness/state-and-local-energy-assurance-planning



3.2.2 State Programs

DCR Floodplain Management Program

The Floodplain Management Program was established by the Flood Damage Reduction Act of 1989. DCR serves as the coordinator of all flood protection programs and activities in the Commonwealth and is responsible for the statewide floodplain management plan.

The Floodplain Program serves as the state coordinating office for the NFIP and CRS. Floodplain staff assist communities with their floodplain ordinances and maps, provide floodplain workshops and trainings, and provide technical assistance and guidance. To assist with this role, DCR has several resources available to aid localities and other agencies including the Virginia Flood Risk Information System (VFRIS), Local Floodplain Management Directory, training calendar, and a state model floodplain ordinance.

http://www.dcr.virginia.gov/floods

DCR Virginia Flood Risk Information System (VFRIS)

DCR, in collaboration with the Virginia Institute of Marine Science's Center for Coastal Resources Management, created VFRIS to best inform communities and property owners of their flood risk. It is a compilation of information available from FEMA, FWS, ESRI GIS, and Virginia GIS, making it easy for property owners to access all of this information in one place.

Educating the public helps prepare them to avoid hazardous situations. VFRIS helps communities, real estate agents, property buyers, property owners, and others discern an area's flood risk. Understanding this risk helps local officials better plan for development, and it helps property owners and others better understand flood insurance rates, potential flood mitigation options, as well as knowing where potential development restrictions will apply.

http://www.dcr.virginia.gov/dam-safety-and-floodplains/fpvfris

VDEM Local Emergency Recovery Plan

VDEM encourages communities to be proactive in planning for disaster response. They provide resources to support local communities and/or individuals develop a Disaster Recovery Plan.

The *Emergency Preparedness Handbook* which pertains to individuals and families can be accessed here:

http://vaemergency.gov/wp-content/uploads/drupal/Emergency-Preparedness-Handbook-VDEM-2016.pdf.



VDEM Emergency Management Grants

VDEM offers grants to improve preparedness and response. The funds are available to local governments and State Agencies.

http://www.vaemergency.gov/emergency-management-community/grants/

3.2.3 Non-Governmental Organizations/Volunteers

Recovery planning is essential for non-governmental organizations and volunteer groups in addition to national, state, and local governments. These groups pay particular attention to managing volunteers and donations after a disaster. Each organization has



processes in place to efficiently respond to those in need.

The National Voluntary Organizations Active in Disaster (VOAD) has created a guide for their member organizations and partners to streamline processes for long term recovery. VOAD resources could be helpful to local officials for managing groups and improve the working relationship between non-governmental and governmental organizations.

VOAD Long Term Recovery Guide:

https://mhyiy252svc3dxfu11iackq1-wpengine.netdna-ssl.com/wp-content/uploads/2014/05/long_term_recovery_guide_- final_2012.pdf

Emergency alert systems can prepare residents and prevent harm to safety, physical damages, and economic damages. Alerts can be federal, state, or local depending on the affected area.

3.3 EFFECTIVE ALERT/WARNING SYSTEM

3.3.1 National Weather Service

The NWS has the sole federal statutory authority to issue flood watches and warnings to the public. The NWS issues flood outlooks (event expected within a 7-day period), watches (1 to 3 days in advance) advisories and warnings (minutes to 1-2 days in advance) via its AWIPS system. Flood products are disseminated by the NWS via variety of pathways: See http://www.nws.noaa.gov/nwws/#Products. Products are highlighted on NWS webpages and usually distributed through NWS social media platforms (Twitter and Facebook).



NWS Flood Products

Hazardous Weather Outlook (SAME code: HWO) – Issued routinely to highlight the likelihood of flooding (and other weather threats) and available on the web pages of the NWS Forecast offices.

Flood/Flash Flood Watch (FFA) – Flooding or flash flooding possible (50-80 percent chance of occurrence). Watches may be displayed by local media at their discretion and are sent to social media (Twitter, Facebook).

Flood Advisory (FLS) – An areal advisory (>80 percent likelihood of occurrence) provides information on elevated river/stream flow or ponding of water when such an event warrants notification of the public in a product less urgent than a warning. Disseminated through normal NWS channels and displayed by vendors and local media at their discretion.

Flood Warning (FLW) – Flooding is likely (>80 percent chance of occurrence) which may present a threat to life or property but not in the immediate future (generally >6 hr.). Flood Warnings may be for a specific official forecast point along a river or for more generalized areal flooding from ungauged streams or overland flooding.

Flash Flood Warning (FFW) – Short-term (generally < 6hr) flooding likely (>80 percent chance of occurrence) which presents an immediate threat to life and property. An FFW can trigger the Emergency Alert System (EAS) depending on state and local media policy. In addition, and perhaps more critically in the cell-phone era, is that an FFW will trigger a Wireless Emergency Alert (WEA) and is the only hydrologic product that will do so.

Flash Flood Emergency – (FFW or FFS) – In exceedingly rare situations, when a severe threat to human life and catastrophic damage from a flash flood in imminent or ongoing, the NWS may add a headline to a new or existing FFW for a 'FLASH FLOOD EMERGENCY'. Such headlines are used only when reliable sources have provided clear evidence that rapidly rising flood waters are placing or will place people in exceptional life-threatening situations.

3.3.2 Emergency Alert System (EAS)

The Emergency Alert System (EAS) allows the President of the United States direct access to the public via radio and television in case of a national emergency. The system can also be used by the NWS, states, and local governments for regional and local emergencies.

3.3.3 Virginia Emergency Alert System

The Commonwealth of Virginia has the *Commonwealth of Virginia Emergency Alert System Plan* to outline who has authority to implement the alert system, agencies that are involved, and how the alert system is activated.



The Commonwealth of Virginia is separated into areas as pertinent to the EAS. After following the appropriate procedures an emergency alert can be put out by the state government.

3.3.4 Local Alert Systems

Similar to the state alert process, the local government can also put out an emergency alert. Each locality should have a written procedure outlining their emergency alert standards.

3.4 SHELTERING

3.4.1 Shelter-in-place

Local officials should ensure that communities are prepared if conditions warrant sheltering-in-place. Although rare, conditions could create a hazardous environment where driving or walking outside could pose safety risks. As part of the alert, officials should provide guidance on evacuation or sheltering-in-place.

If told to shelter-in-place, residents need to be prepared with food, water, and emergency supplies. Local officials need to ensure that the public has access to this information and are able to take the necessary steps when a disaster strikes. VDEM provides guidance on what supplies individuals should have in the *Emergency Preparedness Handbook:* http://vaemergency.gov/wp-content/uploads/drupal/Emergency-Preparedness-Handbook-VDEM-2016.pdf.

3.4.2 Public Shelters

Depending on the severity of an event, some residents may require public shelters. Shelters vary in type, length of stay, capacity, resources provided, vulnerability, and pet restrictions. Post-disaster shelters can be managed by different agencies and non-profit organizations. As part of the 2009 FEMA/USACE Hurricane Evacuation Restudy, VDEM is responsible for providing a list of available shelters along with their vulnerability to flooding. The 2009 Study will be updated in 2018.

If a disaster is imminent, the list of shelter locations and information about the shelters will be posted on the VDEM website:

http://www.vaemergency.gov/news-local

3.5 VOLUNTEER PREPARATION

VDEM also provides resources related to sheltering on their website: http://www.vaemergency.gov/get-involved/shelter-resource-lists

Volunteers can be influential in the timeliness and success of disaster relief efforts. Members of the community have skills that can be leveraged to support recovery, through hands-on support or helping



behind the scenes. Local officials can help connect residents with volunteer organizations to improve participation in these groups.

Organizations have the resources and expertise to provide training and manage volunteers. Volunteers who are trained and effectively managed can safely help the victims within their community. The Community Emergency Response Team (CERT) Program can train individuals for immediate response. The VaVOAD (Virginia Voluntary Organizations Active in Disaster) can help potential volunteers connect with organizations active in their region and direct them to that organization's resources.

3.5.1 Pre-Event Volunteer Training

Training increases effectiveness of volunteers and helps avoid putting addition strain on the volunteer organizations when a disaster occurs. Since the organizations can focus on deploying the volunteers rather than training after a disaster strikes, the response and recovery will be guicker.

3.5.2 How to Volunteer

Information is readily available online through all of the volunteer organizations' websites, which can be accessed through the VaVOAD. Potential volunteers can learn about what each organization does, how to get involved, receive training, and prepare to jump into action following a disaster.

3.5.3 Community Emergency Response Team

The CERT Program educates and trains community members about disaster preparedness and response. This is a national program, managed by local and state officials.

https://www.ready.gov/community-emergency-response-team

3.5.4 Non-Governmental Organizations/Volunteers Training

Many volunteer organizations will provide training to citizens who would like to get involved. Local governments should help promote the services offered to educate the public about flood risks and increase the number of volunteers that can help out after a disaster.

4

PRIOR TO AND DURING A FLOOD EVENT

4.1 STATUS INFORMATION

4.1.1 State Programs

Integrated Flood Observing and Warning System (IFLOWS)

VDEM operates a network of real-time rain and stream gages that supports the flood warning program of the NWS.



http://www.vaemergency.gov/emergency-management-community/emergency-management-resources/integrated-flood-observing-and-warning-systems-iflows

The data is available online at: http://virginiaiflows.mt-iv.com.

VDOT 5-1-1 Virginia

511 Virginia provides real-time traffic information including street closures, road conditions, traffic, and construction. During a flood event, communities can use this resource to prevent unnecessary safety risk and limit damage.

Local officials should make sure residents are aware of this service. The service can be accessed on the website www.511virginia.org, in addition to dialing 5-1-1.

4.1.2 Federal Programs

USGS Flood Event Viewer

The USGS stream gage network is the largest stream gage network in the United States, but even with over 8,000 real-time stations, more data is needed for certain storms. During large, short-term events, the USGS collects additional data (high water marks, additional sensor deployments) to aid in documenting high water events. This short-term event data is uploaded to the USGS Short-Term Network (STN) for long-term archival.

The USGS Flood Event Viewer provides convenient, map-based access to storm-surge and other event-based data collected within the USGS STN.

https://water.usgs.gov/floods/FEV/

USGS Landslide Hazard Program (LHP)

Landslides often occur during and after flood events, amplifying the damage. The goal of the LHP is to increase understanding of landslides, provide information to communities at risk of landslides, and help communities respond to disasters. USGS conducts research on landslides and collects data pre- and post- landslide to improve understanding in order to mitigate effects in the future.



https://landslides.usgs.gov/aboutus

National Weather Service (NWS)

The NWS in Virginia is served by five (5) Weather Forecast Offices (WFOs):



Wakefield (AKQ); Baltimore-Washington (LWX); Blacksburg-Roanoke (RNK); Morristown, TN (MRX) and Charleston, WV (RLX). The NWS issues Flood Outlooks, Watches, and Warnings when there may be a threat to life or property. These products are distributed through established pathways. Before and during a flood, the NWS products will be updated and disseminated distributed to the public and its constituents. The NWS also provides various levels of Information Decision Support Services (IDSS) to its core partners (Emergency management, federal, and state agencies).

https://www.weather.gov

In addition, four different NWS River Forecast Centers (RFCs) provide centralized river flood forecast guidance to the WFOs for parts of the state of Virginia:

The Middle Atlantic RFC - https://www.weather.gov/marfc/

Ohio River RFC - https://www.weather.gov/ohrfc/

Southeast RFC - https://www.weather.gov/serfc/

Lower Mississippi RFC - https://www.weather.gov/lmrfc/

NWS Climate Prediction Center (CPC)

The CPC issues outlooks of weather and climate hazards, including flooding.

http://www.cpc.ncep.noaa.gov/products/predictions/threats/threats.php

Flooding is driven almost entirely by precipitation and/or snowmelt (except in the case of coastal flooding and 'sunny-day' dam failures). The NWS Weather Prediction Center (WPC) provides Quantitative Precipitation Forecasts (QPF) out to seven (7) days and this data is the basis for nearly all river forecasts across the U.S.

http://www.wpc.ncep.noaa.gov/qpf/qpf2.shtml

WPC provides Day 1-3 outlooks for excessive rainfall (which are highly correlated with flooding and flash flooding).

http://www.wpc.ncep.noaa.gov/index.shtml#page=ero

WPC also produces Mesoscale Precipitation Discussions (MPDs) which are somewhat technical but highlight areas with short-term flash flood threats. The primary audience is primarily WFOs but are available on the WPC webpage under WPC Met Watch.

http://www.wpc.ncep.noaa.gov/metwatch/metwatch_mpd.php

Meteorological Model Ensemble River Forecasts: Short-range (out to 7 days) hydrologic ensembles are intended to provide an outlook in advance of a hydrologic event. They are produced automatically and are not official forecasts.

https://www.weather.gov/erh/mmefs



NWS Advanced Hydrologic Prediction Service (AHPS)

River observations and official deterministic (single-value) forecasts are available through AHPS. Quality controlled observed precipitation data (a mix of radar and rain-gage based) is also available for the previous 24-hours and back as far as one year.

https://water.weather.gov/ahps/index.php

Ensemble river forecasts (multiple value) via the Hydrologic Ensemble Forecast System (HEFS) are also becoming increasingly available within AHPS which will provide probability-based forecasts for official forecast points.

NWS National Water Model (NWM)

The NWS Office of Water Prediction operates the NWM which is a hydrologic model that simulates observed and forecast stream flow over the entire continental U.S. Details on the NWM and access can be found at:

http://water.noaa.gov/about/nwm

National Hurricane Center (NHC)

Hurricanes, tropical storms and their remnants are perhaps the number one flood-producing threat in Virginia. The NHC is the official site for U.S. hurricane forecasting, including other resources such as storm surge products, outreach documents, storm reports, etc. The NHC also partners with FEMA's National Hurricane Program, participating with Hurricane Evacuation Studies and the Hurricane Liaison Team.

https://www.nhc.noaa.gov/

NWS Alerts

The National Weather Service issues alerts when there may be a threat to life or property. The alerts are distributed through established pathways. During a flood, the alerts will be updated and distributed to ensure that communities are up-to-date.

NWS StormReady

The National Weather Service (NWS) StormReady Program sets higher standards for local emergency managers to improve operations leading up to an imminent storm. Communities must apply to be certified StormReady. To be approved, a community must:

- Establish a 24-hour warning point and emergency operations center
- Have more than one way to receive severe weather warnings and forecasts and to alert the public
- Create a system that monitors weather conditions locally



- Promote the importance of public readiness through community seminars
- Develop a formal hazardous weather plan, which includes training severe weather spotters and holding emergency exercises.

To find out more information: https://www.weather.gov/stormready

FEMA Hurricane Liaison Team (HLT)

The HLT is a team of federal, state, and local emergency managers who have experience in handling hurricanes. The director of the NHC requests the HLT to provide accurate and timely information to all levels of government. Although the HLT is not making decisions, they enable those making decisions to best serve their communities.

USGS WaterWatch

WaterWatch is a web service hosting stream gage-based maps that show real-time stream flow conditions. The map highlights areas experiencing flood and/or high-flow conditions.

https://waterwatch.usgs.gov

DHS Office of Infrastructure Protection

The Office of Infrastructure Protection (IP) is responsible for identifying and managing threats to the Nation's critical infrastructure, including natural disasters. The IP provides information to the owners of the infrastructure (state, local, tribal, and territorial partners) as a threat is developing.

For more information, visit the IP website: https://www.dhs.gov/office-infrastructure-protection

To contact IP Region III: IPRegion3@hq.dhs.gov

4.1.3 Non-Governmental Organizations

NFPA Firewise

Firewise USA is a program that is co-sponsored by the National Fire Protection Association (NFPA), USDA, U.S. Department of the Interior, and the National Association of State Foresters to educate communities about wildfires and how to minimize losses. The Firewise Program also provides interactive mapping showing where wildfires are occurring and where there is risk of a wildfire. The resources and tools provided by Firewise can help educate community members and reduce costs. With respect to flooding, wildfires can drastically change the terrain and render the ground unable to absorb water. Even areas that do not typically flood, are now at risk for flash flooding and mudflows for up to five years after a wildfire.



4.2 EVACUATION

4.2.1 State Programs

Hurricane Evacuation Routes

VDEM and VDOT have evacuation routes that are identified in the *Virginia Hurricane Preparedness Guide*. Evacuation routes reduce chaos when there is an impending disaster.

Virginia Hurricane Preparedness Guide

This guide includes valuable information for residents that face the threat of a hurricane, including: preparation guidelines, emergency contact information, and evacuation routes. The guide can be found here: http://www.vaemergency.gov/wpcontent/uploads/drupal/HurricaneGuide15_ALTmap.pdf.

4.3 DISASTER DECLARATIONS

The type of declaration made for a particular disaster directly affects the recommended actions and programs available for the recovering communities. The process of declaring a disaster at local, state, and federal levels is important to understand when preparing for and responding to a disaster.

4.3.1 Authority to Declare Declarations

In the Commonwealth of Virginia, the Governor has authority to declare a state of emergency. For events that occur in specific jurisdictions, the affected jurisdiction's government can declare an emergency. The President of the United States can declare a state of emergency or major disaster after a state declares a state of emergency.

4.3.2 State Emergency Declaration Process

The Governor of Virginia can declare a state of emergency by executive order or with verbal announcement with the executive order to follow. The governor can request federal assistance if the damage warrants, but not all emergencies result in such a request and not all requests are approved by the President.

4.3.3 State of Virginia Threat Levels

In the Commonwealth of Virginia there are four threat levels. Each threat level has different legal and operational ramifications. The threat levels can apply to a variety of emergencies, not only natural disasters.

Routine

During a routine status level there is no state of emergency and there have been no requests for assistance from state and local agencies. It is possible that there are local incidents that require a local declaration of emergency.



In a routine threat level, the hurricane readiness condition is 5, which means it is hurricane season.

Increased Readiness

An increased readiness status level indicates that one or more localities may have made local emergency declarations and the Governor may have declared a state of emergency. This could also indicate an unusual event at a nuclear facility, a plausible terrorist threat, or another situation or threat resulting in the use of the Emergency Operations Plan. The hurricane readiness condition is 4, indicating there could be dangerous winds within 72 hours.

Response Operations

During response operations, there may be a State of Emergency or a federal disaster declaration for Virginia. The VEOC has added staff on a 24-hr schedule, the state's Emergency Operations Plan is in use, a probable terrorist event has been identified, and Virginia is participating in EMAC (Emergency Management Assistance Compact) or Statewide Mutual Aid activities. Hurricane Readiness Condition 3 meaning destructive winds could occur within 48 hours.

Recovery Operations

The recovery operations status means the VEOC is involved, but the status level will be decreased. This decrease in status level means the activities will be taken over by a Recovery Coordination Center or a Joint Field Office.

4.4 FEDERAL DECLARATION PROCESS

The federal emergency declarations are outlined in the Robert T. Stafford Disaster Relief and Emergency Assistance Act. The President can make a major disaster declaration or an emergency declaration in order to provide assistance after a state governor has requested federal assistance.

4.4.1 Major Disaster Declaration

A major disaster declaration can be made for a natural event that the President determines has caused damage that the states and local governments are incapable of handling. This declaration provides federal assistance for individuals and public infrastructure.

4.4.2 Emergency Declaration

An emergency declaration can be made for any event when the President believes the state, local, and tribal governments require assistance. This amount is not to exceed \$5 million without the consultation of Congress.

4.5 LOCAL DECLARATIONS

Localities may declare their own state of emergency in accordance with their laws and regulations. These may vary for each local government in the Commonwealth of Virginia. A local declaration would activate the Emergency Operations Plan.



5

IMMEDIATE NEEDS POST-EVENT

EMERGENCY MEASURES AND PROGRAM CROSSWALK					
- Included the second of the s	SECTION	MITIGATION/ PLANNING	PREPARATION/ TRAINING	EVENT/ RESPONSE	RECOVERY
Debris Removal		l	l		
Federal Emergency Manageme	ent Agency ((FEMA)			
Public Assistance	6.1.1			Х	
Emergency Protection measure	es				
Federal Emergency Manageme	ent Agency ((FEMA)			
Public Assistance	6.1.1			Х	
U.S. Army Corps of Engineers (I	JSACE)				
Nationwide Permits	6.1.3			Х	
Emergency Power					
U.S. Army Corps of Engineers (I	JSACE)				
Emergency Power	5.5.1			Х	
Emergency Transportation Projects					
Federal Highway Administration					
Highway Emergency Relief (ER) Program	6.1.9			Х	
FTA Emergency Relief (ER) Program	6.1.9			Х	

5.1 SAFETY INFORMATION

Immediately following a flood event, safety information needs to be disseminated to the public. Local officials should distribute this information to local communities as the event occurs.

5.2 VOLUNTEER/NON-GOVERNMENTAL ORGANIZATIONS

5.2.1 Virginia Voluntary Organizations in Disaster (VaVOAD)

VaVOAD, a valuable resource for local governments, is a group of non-profit and faith-based organizations that can act after a disaster. The group is made up of four regional VOADs: South Center Virginia Regional, Southeastern Virginia Regional, Virginia Capital Area Regional, and Virginia Peninsula Regional. The VaVOAD connects all of its' participant organizations with local, state, and federal agencies.

https://vavoad.communityos.org/cms/



American Red Cross

American Red Cross provides disaster services including overnight shelter, health services, and distribution of food, water, and emergency supplies.

In addition to these services, American Red Cross also provides special services for the military. With a large military presence in parts of the state, members of the military should be aware that they can reach out to the Red Cross after an emergency.

http://www.redcross.org/local/virginia

Member	Website	Phone Number
FeedMore (Central Virginia Food Bank)	http://www.feedmore.com	804-521-2500
Fredericksburg Area Food Bank	http://www.fredfood.org	540-371-7666
Blue Ridge Area Food Bank	http://www.brafb.org	540-248-3663
Virginia Peninsula Food Bank	http://www.hrfoodbank.org	757-596-7188
Foodbank of Southeastern Virginia	http://www.foodbankonline.org	757-627-6599
Feeding America Southwest Virginia	http://www.faswva.org	504-342-3011
Capital Area Food Bank/Northern Virginia	http://www.capitalareafoodbank.org	703-541-3063

The Salvation Army

The Salvation Army provides disaster services to victims of natural disasters. Services they provide immediately following a disaster include food, emergency communications, shelter, medical services, and donation management. The Salvation Army leverages volunteers and donations to help those in need. The Salvation Army Team Emergency Radio Network (SATERN) helps disperse information immediately after a disaster.

http://virginiasalvationarmy.org/

Federation of Virginia Food Banks

The Federation of Virginia Food Banks represents a group of food banks across the state that can provide food and water for victims of disaster. The federation has seven regional food bank members:

United Way

United Way assists communities throughout Virginia during and after disasters. One valuable resource United Way offers is 2-1-1 to connect victims with local resources; this can be accessed over the phone or the computer: https://www.211virginia.org/consumer/index.php.



During major disasters, United Way creates specific fund to respond to the needs of a specific community. Through donations and volunteers in addition to existing United Way programs, the organization can make a dramatic difference in recovery efforts.

https://www.unitedway.org/

5.3 REGIONAL ASSISTANCE

Mutual Aid

Mutual Aid programs ensure that a region is equipped and prepared to respond to a disaster event. Some localities do not have the resources required to handle it themselves, so mutual aid enables the neighboring localities to support emergency operations.

5.4 STATE ASSISTANCE

5.4.1 Virginia Department of Emergency Management

Virginia Emergency Operations Center (VEOC)

The VEOC handles and responds to disasters across the Commonwealth of Virginia. It connects local, state, federal, non-profit, and private groups to appropriately respond to emergencies.

Initial Damage Assessments

To obtain a disaster declaration and to be eligible for FEMA disaster assistance, damage must be properly recorded. VDEM requires local emergency managers to submit a Cumulative Local Initial Damage Assessment Report (IDA) within 72 of the event. The IDA is a summary of all damages to the community including infrastructure, residences, and businesses. VDEM divides IDA into two groups based on the type of funding that would be required, one for FEMA IA and one for FEMA PA. IA pertains to private property and PA pertains to public property. An IDA does not replace the requirement for a Substantial Damage determination outlined in the local floodplain ordinance and the Virginia Uniform Statewide Building Code (USBC). See Section 7.1 for more information.

To help the public and local official estimate damage, VDEM provides guidelines pertinent to each type of assistance:

Guidelines for IA Damage Assessment: http://www.vaemergency.gov/wp-content/uploads/drupal/IA_Training_Aid_Table_color021507_0.pdf

Guideline for PA Damage Assessment: http://www.vaemergency.gov/wp-content/uploads/drupal/PA_guide_template_color021507_0.pdf

The IDA report can be submitted through phone, email, or web using WebEOC. Instructions for using WebEOC: http://www.vaemergency.gov/wp-content/uploads/drupal/WebEOC_IDA_Report_Instructions_090408_0.pdf.

HAH

VDEM provides a form to record disaster damage via telephone from citizens and a form for local governments to record damage to infrastructure. Each of these forms and additional resources for damage assessment can be accessed here: http://www.vaemergency.gov/emergency-management-community/recovery-and-resilience/disaster-damage-assessment

5.4.1 Virginia National Guard

Occasionally, a disaster will be severe enough for the governor to mobilize the National Guard. Under the command of the governor, the National Guard can provide a variety of services to communities.

5.4.2 Virginia 2-1-1

This phone number can help connect victims of a disaster with resources such as shelters, reporting damage, food services, and debris cleanup. Virginia 2-1-1 can be accessed by dialing 2-1-1 or visiting:

https://www.211virginia.org

The Virginia Department of Social Services provides this service in partnership with Council of Community Services, The Planning Council, and United Way.

5.5 FEDERAL ASSISTANCE

5.5.1 United States Army Corps of Engineers (USACE)

Emergency Power

The USACE can provide emergency power support to local and state governments in order to protect communities following a disaster. USACE can aid local communities through technical assistance, installation and operation of emergency generators, safety inspections and damage assessments of electrical distribution systems. Emergency power programs are coordinated with FEMA and Department of Energy (DOE).

The emergency power services provided by the USACE help keep vital infrastructure functioning, including hospitals, police stations, fire stations, and shelters. As the power is restored, USACE can remove the systems put in place and return communities to typical service.

5.5.2 United States Geological Survey (USGS)

USGS Flood Event Viewer

The USGS stream gage network is the largest stream gage network in the US, but even with over 8,000 real-time stations, more data is needed for certain storms. During large, short-term events, the USGS collects additional data (high-water marks, additional sensor deployments) to aid in documenting high-water events. This short-term event data is uploaded to the USGS Short-Term Network (STN) for long-term archival. The USGS Flood Event Viewer provides convenient, map-based access to storm-surge and other event-based data collected within the USGS STN.

https://water.usgs.gov/floods/FEV/



5.5.3 U.S. Department of Transportation

FHWA Highway Emergency Relief (ER) Program

The ER Program allows the FHWA to use the Highway Trust Fund to perform repair or reconstruction to roads damages from a natural disaster. The disaster does not need to be presidentially declared. Roads eligible for ER are roads larger than local or minor collectors.

The funding provided by ER varies, but is capped at \$100 million for each entity for each event. ER funding can be Traditional or Traditional (Expedited); Traditional takes six to ten weeks for application, but Traditional (Expedited) takes two to three weeks for an application.

For more information on FHWA's ER program:

https://www.fhwa.dot.gov/programadmin/erelief.cfm

FTA Emergency Relief (ER) Program

The FTA ER Program can help fund preemptive protection measures or repairs and replacement. Funds can also be used for evacuation, rescue operations, temporary service, or relocation. If Congress has appropriated funding for the FTA ER program, states, local governments, and transit authorities are eligible for 80 percent of the costs for capital and operating projects.

For more information visit the FTA website:

https://www.transit.dot.gov/funding/grant-programs/emergency-relief-program/emergency-relief-program

The FTA published *Emergency Relief Manual* to provide more information on response and recovery. It can be accessed here:

https://www.transit.dot.gov/sites/fta.dot.gov/files/docs/FTA_Emergency _Relief_Manual_and_Guide_-_Sept_2015.pdf

5.5.4 Damage Assessments

Initial Damage Assessments

To obtain a state and federal disaster declaration and, therefore, qualify for many forms of disaster assistance, there must be significant damage to a community. Damage needs to be assessed, recorded, and reported up to the state as soon as possible after the event. FEMA, in addition to VDEM, provides guidelines for collecting data to ensure it is accurate, consistent, and efficient. See Section 5.4.1 for more information.

The FEMA Damage Assessment Operations Manual lays out roles and responsibilities of local governments and FEMA regional office members, identifies information to be captured, and establishes standard processes for damage assessments. The document can be found here:

https://www.fema.gov/media-library-data/1459972926996-a31eb90a2741e86699ef34ce2069663a/PDAManualFinal6.pdf



Substantial Damage (SD) Assessments

FEMA provides guidelines for determining substantial damages to ensure it is accurate, consistent, and compliant with NFIP requirements. If a major disaster declaration occurs, FEMA staff may be deployed to assist with SD assessments, but it is the locality's responsibility to make SD determinations – see Section 7.1.

The Substantial Improvement/Substantial Damage Desk Reference outlines the roles and responsibilities of local governments, how to make a determination, including costs that must be considered, and sample notices and letters to property owners. The document can be found here:

https://www.fema.gov/media-library-data/20130726-1734-25045-2915/p_758_complete_r3.pdf

FEMA also developed a Substantial Damage Estimator (SDE) Tool to assist communities in estimating substantial damage for residential and non-residential structures in accordance with the requirements of the NFIP. The tool can be used to assess flood, wind, wildfire, seismic, and other forms of damage. DCR provides training on the SDE Tool in Virginia. The tool and user manual can be found here: https://www.fema.gov/media-library/assets/documents/18692

After a disaster, there is typically debris that can be hazardous. Removing debris allows communities to move forward with repairs and rebuilding. Communities can prepare prior to the event by establishing debris staging areas, creating a plan for disposal of debris (including contracting with local vendors), and communicating guidelines for individuals.

Non-profit organizations are active in debris removal in addition to providing resources for victims. The Salvation Army and the American Red Cross are two groups that provide this service.

5.6 DEBRIS REMOVAL

5.6.1 Temporary Debris Staging Areas

After a disaster, road conditions may be poor so it is important for local governments to identify areas where government workers and/or volunteers can place debris temporarily.

5.6.2 Debris Management Planning

Local governments must have a plan for managing debris in case of an emergency. Debris can outlast the disaster itself and pose a continuous safety hazard. Local Hazard Mitigation Plans often have Hazus analysis for predicted debris totals based on hurricane or flooding scenarios. Hazus is a FEMA



5.6.3 Individuals' Debris

Citizens may have hazardous debris on their property. Government officials should be prepared to instruct their residents on how to clear their properties.

5.6.4 Floodplain Management Requirements

Immediately after a flood, property owners will want to quickly restore their properties and businesses to pre-flood conditions. It is important that the community first ascertain if the property is located in a regulated SFHA that will be subject to different permitting requirements than other parts of the locality. Debris removal is considered development in the SFHA and requires a floodplain permit. Structures must also have a substantial damage determination conducted before cleanup and repairs can be completed. See Section 7.1 for more information.





LONG TERM NEEDS

RECOVERY MEASURES AND PROGRAM CROSSWALK					
	SECTION	MITIGATION/ PLANNING	PREPARATION/ TRAINING	EVENT/ RESPONSE	RECOVERY
Individual Financial Assistance					
Federal Emergency Managemen	nt Agency (F	EMA)			
Individual Assistance	6.1.1				Х
Internal Revenue Service					
Casualty Loss Provisions	6.1.10				Х
Rural Development					
Single Family Housing Repair Loans and Grants	6.1.4	Х	Х		х
Mutual Self-Help Housing Technical Assistance Grants	6.1.4	Х	х		Х
Small Business Association					
Disaster Loans Program	6.1.5				Х
Commercial Financial Assistance	е				
Farm Service Agency (FSA)					
Emergency Conservation Program (ECP)	6.1.4				х
Emergency Farm Loans	6.1.4				Х
Tree Assistance Program (TAP)	6.1.4				Х
Non-insured Crop Disaster Assistance Program (NAP)	6.1.4				х
Rural Development					
Business and Industrial Loan Guarantees	6.1.4				Х
Multi-Family Housing Rental Assistance	6.1.4				х
Small Business Association					
Disaster Loans Program	6.1.5				Х
Community Development					
Federal Emergency Managemen	Federal Emergency Management Agency (FEMA)				
Hazard Mitigation Grant Program (HMGP)	6.1.1	Х	Х		Х
U.S. Army Corps of Engineers (USACE)					
Continuing Authorities Program (CAP)	6.1.3	Х	х		X

RECOVERY	MEASUF	RES AND PR	OGRAM CRO	SSWALK	
	SECTION	MITIGATION/ PLANNING	PREPARATION/ TRAINING	EVENT/ RESPONSE	RECOVERY
National Resources Conservati	on Service	(NRCS)			
Emergency Watershed Protection (EWP)	6.1.4				Х
Rural Development					
Community Facilities Direct Loan and Grant Program	6.1.4	Х	Х		х
Water and Waste Disposal Revolving Loan Funds	6.1.4	х	Х		Х
Department of Housing and Ur	ban Develo	pment (HUD)			
Community Development Block Grant Disaster Recovery (CBDG-DR)	6.1.2				х
National Disaster Resilience Competition (CBDG-NDR)	6.1.2	Х	Х		Х
U.S. Environmental Protection	Agency				
Clean Water State Revolving Fund (CWSRF)	6.1.8	Х	Х		Х
Drinking Water State Revolving Fund (DWSRF)	6.1.8	Х	Х		Х
Infrastructure Rehabilitation					
U.S. Army Corps of Engineers (JSACE)				
Rehabilitation and Inspection Program (RIP)	6.1.3				Х
Federal Railroad Authority					
Railroad Rehab & Improvement Financing (RRIF)	6.1.9	Х	Х		Х
Federal Aviation Authority (FAA)					
Airport Improvement Program	6.1.9	Х	Х		Х



6.1 FEDERAL ASSISTANCE PROGRAMS

6.1.1 Federal Emergency Management Agency

Public Assistance (PA) Program

The FEMA PA Grant Program offers federal assistance to state governments, local governments, tribal governments, and private non-profit organizations. This assistance helps localities recover through debris removal, emergency protection measures, and restoration of public facilities and certain non-profit organization facilities. Federal funding is not less than 75 percent, while the state is up to 25 percent.

https://www.fema.gov/public-assistance-local-state-tribal-and-non-profit

Individual Assistance Program

Individuals and families often suffer devastating losses during disasters. FEMA offers assistance after a presidentially-declared disaster to individuals or families whose homes were damaged.

https://www.disasterassistance.gov

Individual and Households Program (IHP) Assistance

The IHP is part of the FEMA Individual Assistance Program that provides financial assistance and services to those who have suffered damages related to an event. This program is 75 percent federal funded and 25 percent state funded.

https://www.fema.gov/individual-disaster-assistance

Hazard Mitigation Grant Program (HMGP)

The Hazard Mitigation Grant Program (HMGP) provides federal assistance following a disaster to complete projects that will lower the risk and cost of future disasters. FEMA offers the grants to states, tribes, and local communities after a disaster declaration. Since funding is limited, not all projects are funded. The projects that are selected are funded with up to 75 percent of federal money and 25 percent from state government, local government, or the individual.

https://www.fema.gov/hazard-mitigation-grant-program

Flood Mitigation Assistance (FMA) Program

The FMA Program, previously mentioned in the pre-flood event section, can also be used after a flood. After an event, there is new information and evidence of new risks due to the evolving problem of flooding. Grant funding from FEMA can be used to update local hazard mitigation plans post disaster, to keep them current and relevant.

FEMA requires hazard mitigation plans to be updated every five years in order for applicants to be able to receive non-emergency funding. Along with new hazards, the mitigation plan should be updated to prioritize effective solutions and track progress on identified mitigation actions.

Local officials should consider new information when updating their hazard mitigation plans to ensure they have effective strategies in place for future events.

https://www.fema.gov/flood-mitigation-assistance-grant-program

6.1.2 Department of Housing and Urban Development

Community Development Block Grant Disaster Recovery (CDBG-DR)

The CDBG-DR Program provides grant funding to communities and states to rebuild areas affected by a presidentially declared disaster.

https://www.hudexchange.info/programs/cdbg-dr/

National Disaster Resilience Competition (CDBG-NDR)

This HUD Program allows communities to submit proposals that will help increase their resiliency against future natural disasters. The original program provided funding to communities affected by disasters between 2011 and 2013.

6.1.3 United States Army Corps of Engineers

Flood Plain Management Services (FPMS) Program

The FPMS Program was established by Section 206 of the 1960 Flood Control Act. This program is fully funded by the federal government and provides technical services to local, state, or tribal governments to improve floodplain management.

To receive assistance, the local, state or tribal government needs to request assistance through a letter providing background of the location and the issue. Then, the USACE will reach of to the local sponsor to develop a scope and move forward with the project.

Continuing Authorities Program (CAP)

The CAP program allows the USACE to plan, design, and implement certain water resources projects in conjunction with a local sponsor. This program and nine different legislative authorities for nine different types of projects, some of which specifically address long-term needs of communities affected by flood events:

- Streambank and Shoreline Protection Section 14 of the Flood Control Act of 1946
- Hurricane and Storm Beach Erosion and Damage Control Section 103 of the River and Harbor Act of 1962
- Flood Control Section 205 of the Flood Control Act of 1948
- Snagging and Clearing for Flood Damage Reduction Section 208 of the Flood Control Act of 1954

Each CAP project has two phases: feasibility and design/implementation.



In order to begin the process, the local sponsor must submit a request for assistance letter describing the goal of the project and the sponsor's financial capability. If there is federal interest, the project will move forward with the creation of a Project Management Plan (PMP) and Federal Cost Sharing Agreement (FCSA). The feasibility phase will be concluded with a document, deciding how to move forward in the design and implementation phase.

Using the document produced during the feasibility phase, the USACE and the local sponsor will complete the work necessary for construction or implementation of the project.

Planning Assistance to States (PAS) Program

The PAS Program is authorized by Section 22 of the Water Resources Development Act of 1972 and allows the USACE to provide technical assistance to local, state, and tribal governments for a variety of water resources issues. Studies are often completed through this program to help communities with planning.

The local sponsor needs to submit a letter to request for assistance from the USACE, then the federal and local sponsor will work together to create a scope. The PAS Program is funded via cost-sharing where the local sponsor and the federal sponsor each fund 50 percent of the study.

Nationwide Permits

The USACE can issue Nationwide Permits (NWP) for activities that have minimal impacts on the environment. The permits cover a variety of activities, some of which could be needed after a disaster. With the implementation of a NWP 3 or NWP 13 repairs can be carried out to replace structures, fills or stabilize banks destroyed by storms, floods or other acts of nature. Individuals or localities should first coordinate emergency actions with local Corps offices in Virginia.

http://www.nao.usace.army.mil/Missions/Regulatory/Contacts.aspx

General Investigations (GI) Program

The USACE GI Program to work with a local sponsor to solve a water resource problem through a feasibility study and a construction project if the project has been determined to be feasible. The projects completed under this authority need to be authorized by Congress.

Rehabilitation and Inspection Program (RIP)

RIP helps provide assistance to local communities, ensuring their flood control infrastructure is working. If a feature is damaged during a flood and has become deficient, USACE can provide funding for repair.



National Levee Safety Program

The Levee Safety Program ensures the functionality of vital infrastructure to protect communities from flood risk. The National Levee Database hosts information about a majority of the levees in the country, including their inspection rating.

http://www.usace.army.mil/Missions/Civil-Works/Levee-Safety-Program/

Navigation Program

USACE manages waterways to maintain a safe transportation system. After a disaster, navigation projects may be required as certain pathways may have been compromised during the event.

http://www.usace.army.mil/Missions/Civil-Works/Navigation

6.1.4 U.S. Department of Agriculture

NRCS Emergency Watershed Protection (EWP)

The EWP provides financial and technical assistance for damages to infrastructure and land resulting from a natural disaster. This program does not require a presidential disaster declaration. Funds can be used for a variety of projects including stabilizing banks, disposing of debris, repair of levees and structures, repair of drainage system, vegetation, and other conservation practices.

A local sponsor must apply to the EWP program. Funding is not always available and project may only be partially funded.

https://www.nrcs.usda.gov/wps/portal/nrcs/main/national/programs/landscape/ewpp/

NRCS Watershed Rehabilitation

NRCS provides funding to rehabilitate dams that are near the end of their 50-year design lives. Local project sponsors must request funding from NRCS after a specific project is identified. Dam failure will result in damage to public health and safety; rehabilitation can prevent and future failure.

The program includes financial and technical assistance from NRCS to create a watershed plan for the community. Project funding must be allocated after the local sponsor requests assistance.

https://www.nrcs.usda.gov/wps/portal/nrcs/main/national/programs/landscape/wr/

FSA Conservation Reserve Program (CRP)

The CRP pays farmers enrolled in the program to remove portions of their land from agricultural production and, instead, plant species to improve environmental health. The CRP has different initiatives, some of which apply directly to wetland and floodplains.



https://www.fsa.usda.gov/programs-and-services/conservation-programs/conservation-reserve-program/index

FSA Emergency Conservation Program (ECP)

The ECP funds repairs for farmers and ranchers that are results of natural disasters. The funds can also be used for the implementation of water conservation methods. Funding for the program is determined by Congress. The cost-share varies, but can be up to 90% federal and 10% local.

https://www.fsa.usda.gov/programs-and-services/conservation-programs/emergency-conservation/index

FSA Emergency Farm Loans

Emergency farm loans are available after a presidentially declared disaster. The funds can help farmers and ranchers rebuild and recover after a natural disaster. Loans may not exceed \$500,000. To be eligible for production losses, the farmer must have lost 30% of their primary crop.

Farmers can apply directly to the FSA within eight months after the disaster.

https://www.fsa.usda.gov/programs-and-services/farm-loan-programs/emergency-farm-loans/index

FSA Tree Assistance Program (TAP)

TAP provides financial assistance to orchardists and nursery owners that suffered damages from a natural disaster. To be eligible – the applicant's trees must have suffered more that 15 percent mortality. Applications must be submitted within 90 days of the disaster to FSA.

https://www.fsa.usda.gov/programs-and-services/disaster-assistance-program/tree-assistance-program/index

FSA Non-insured Crop Disaster Assistance Program (NAP)

NAP provides funds to farmers of non-insurable crops after low yields occurred due to a natural disaster. Financial assistance cannot exceed \$125,000 per crop year.

https://www.fsa.usda.gov/programs-and-services/disaster-assistance-program/noninsured-crop-disaster-assistance/index

Rural Development (RD) Business and Industrial Loan Guarantees

The USDA guarantees loans for rural businesses to increase private lending. Loans are not specific to flood risk, but could be used for repairs to improve resiliency or for modernization.

https://www.rd.usda.gov/programs-services/business-industry-loan-guarantees

Rural Development Community Facilities Direct Loan & Grant Program

This program funds essential community facilities in rural areas. Similar to



other RD loan programs, funds could be used to reduce risk to the local community. Funds can be used for new facilities, facility upgrades, community support services, public safety services, educational services, and food systems.

https://www.rd.usda.gov/programs-services/community-facilities-direct-loan-grant-program

Rural Development - Water & Waste Disposal Revolving Loan Funds

Rural areas often do not have the capital funds to improve their water and wastewater systems, but the USDA offers revolving loan funds to aid these communities. Funds can be used for pre-development costs for large projects and small capital improvement projects to improve water and wastewater infrastructure. States, localities, and nonprofits can apply for these funds.

https://www.rd.usda.gov/programs-services/water-waste-disposal-revolving-loan-funds

Rural Development Single Family Housing Repair Loans & Grants

The Single Family Housing Repair Loans & Grants (Section 504 program) provides loans to low-income rural homeowners for repair or modernization. The program also provides grants to elderly, low-income homeowners to fix safety issues. The maximum loan available is \$20,000 while the maximum grant is \$7.500.

https://www.rd.usda.gov/programs-services/single-family-housing-repair-loans-grants

Rural Development Mutual Self-Help Housing Technical Assistance Grants

Self-Help Housing Grants provide funding to organizations to supervise the construction of homes for low-income individuals in rural areas. The funds cannot be used for construction materials, labor, or real estate. This program can help very-low income and low-income groups build resilient homes that are safe.

https://www.rd.usda.gov/programs-services/mutual-self-help-housing-technical-assistance-grants

Rural Development Multi-Family Housing Rental Assistance

This program makes payments to owners of Rural Rental Housing or Farm Labor Housing on behalf of tenants. To apply, owners should contact the local RD office.

https://www.rd.usda.gov/programs-services/multi-family-housing-rental-assistance



6.1.5 Small Business Association (SBA)

Disaster Loans Program

The SBA provides four types of disaster loans for those affected by declared disasters. These low-interest loans can be used by individuals and businesses for economic or physical recovery.

Types of loans include: Home and Personal Property Loans, Business Disaster Loans, Economic Injury Disaster Loans, and Military Reservists Economic Injury Loans.

https://www.sba.gov/funding-programs/disaster-assistance

6.1.6 National Oceanic and Atmospheric Administration

Virginia Sea Grant

The Virginia Sea Grant (VASG) is a regional branch of NOAA's National Sea Grant Program. NOAA works with seven local universities – George Mason University, James Madison University, Old Dominion University, University of Virginia, Virginia Commonwealth University, College of William and Mary (Virginia Institute for Marine Science), and Virginia Tech University - to carry out missions including research, education, and outreach to better understand and protect coastal and marine resources.

Although funding varies annually, VASG provides funding for research and projects that pertain to their mission. VASG operates in four focus areas: healthy coastal ecosystems, sustainable fisheries & aquaculture, resilient communities & economies, and environment literacy & workforce development.

These are competitive grants and are not specific to flood risk, but the funding could be used for research, projects, education, or outreach relating to flood risk.

For more information visit the VASG website: https://vaseagrant.org.

6.1.7 National Science Foundation

National Science Foundation Grants

The National Science Foundation (NSF) manages The Humans, Disasters, and the Built Environment (HBDE) Program, which provides funding for research related to communities and environments with disasters and/or hazards. Similar to VASG, local universities carry out any research for the program.

These grants have been used in Virginia in the past for projects related to evacuation and critical infrastructure. Leveraging academia can improve understanding and data without utilizing extensive local government resources.



These programs are competitive and funding varies. For more information about the NSF HBDE program:

https://www.nsf.gov/funding/pgm_summ.jsp?pims_id=13353

6.1.8 U.S. Environmental Protection Agency

Clean Water State Revolving Fund (CWSRF)

The CWSRF supports a variety of projects to improve water quality. Each state manages their revolving loan funds – Virginia has the Virginia Clean Water Revolving Loan Fund (VCWRLF). Local and state officials can submit water infrastructure projects for funding from the VCWRLF through the Virginia Department of Environmental Quality (DEQ).

For information on the CWSRF, visit: https://www.epa.gov/cwsrf/learn-about-clean-water-state-revolving-fund-cwsrf

For information on the VCWRLF, visit:

http://www.deq.virginia.gov/Programs/Water/CleanWaterFinancingAssistance.aspx

Drinking Water State Revolving Fund (DWSRF)

The DWSRF provides loans and other financing options for water infrastructure projects. The DWSRF is managed at a state level by Virginia Department of Health (VDH).

Information from EPA can be accessed here:

https://www.epa.gov/drinkingwatersrf

Information from VDH can be accessed here:

http://www.vdh.virginia.gov/drinking-water/financial-construction-assistance-programs/drinking-water-funding-program-details/

6.1.9 U.S. Department of Transportation

FHWA Highway Emergency Relief (ER) Program

The ER Program allows the FHWA to use the Highway Trust Fund to perform repair or reconstruction to roads damages from a natural disaster. The disaster does not need to be presidentially declared. Roads eligible for ER are roads larger than local or minor collectors.

The funding provided by ER varies, but is capped at \$100 million for each entity for each event. ER funding can be Traditional or Traditional (Expedited); Traditional takes six to ten weeks for application, but Traditional (Expedited) takes two to three weeks for an application.

For more information on FHWA's ER program:

https://www.fhwa.dot.gov/programadmin/erelief.cfm

FTA Emergency Relief (ER) Program

The FTA ER Program can help fund preemptive protection measures or repairs



and replacement. Funds can also be used for evacuation, rescue operations, temporary service, or relocation. If Congress has appropriated funding for the FTA ER program, states, local governments, and transit authorities are eligible for 80 percent of the costs for capital and operating projects.

For more information visit the FTA website:

https://www.transit.dot.gov/funding/grant-programs/emergency-relief-program/emergency-relief-program

The FTA published *Emergency Relief Manual* to provide more information on response and recovery. It can be accessed here:

https://www.transit.dot.gov/sites/fta.dot.gov/files/docs/ FTA_Emergency_Relief_Manual_and_Guide_-_Sept_2015.pdf

FRA Railroad Rehab & Improvement Financing (RRIF)

The RRIP program allows the FRA Administrator to provide loans to finance acquisition, rehabilitation, refinancing, and new intermodal or railroad facilities. Although the program is not specific to disaster recovery, the assistance may be valuable if damage occurred. The loans can account for up to 100% of the project with repayment periods up to 35 years.

The program is available to railroads, state governments, local governments, and a combination of public-private entities. For more information: https://www.transportation.gov/buildamerica/programs-services/rrif

FAA Airport Improvement Program

The AIP offers grants to public and private agencies for airports that are in the *National Plan of Integrated Airport Systems*. Eligible Virginia airports can be found here:

https://www.faa.gov/airports/planning_capacity/npias/reports/media/NPIAS -Report-2017-2021-Appendix-B-Part-6.pdf

Grants can be used for planning and development purposes. Funding varies for the size of airport; small airports can receive 90-95 percent of costs, while medium and large airports can receive 75 percent.

For more information: https://www.faa.gov/airports/aip

6.1.10 Internal Revenue Service (IRS)

Casualty Loss Provisions

Victims of a disaster can claim casualty losses on personal property. If the loss is from a presidentially declared disaster, the deduction can be made on the prior-year return. A victim can use Form 4684 to determine losses. More information and for 4684 can be found here:

https://www.irs.gov/credits-deductions/individuals/deducting-casualty-disaster-and-theft-losses-at-a-glance



6.1.11 U.S Department of Labor

Disaster Unemployment Assistance (DUA) Program

The DUA Program provides health benefits for those who lost their jobs as a result of a presidentially declared disaster. This can include loss of job, injury, inability to reach work, damage to workplace, or death of head of household. Once it is announced that DUA is available, individuals have 30 days to file a claim.

https://www.benefits.gov/benefits/benefit-details/597

6.2 STATE ASSISTANCE PROGRAMS

6.2.1 DCR

DCR Floodplain Management Program

The Floodplain Management Program was established by the Flood Damage Reduction Act of 1989. DCR serves as the coordinator of all flood protection programs and activities in the Commonwealth and is responsible for the statewide floodplain management plan.

The Floodplain Program serves as the state coordinating office for the NFIP and CRS. Floodplain staff assist communities with their floodplain ordinances and maps, provide floodplain workshops and trainings, and provide technical assistance and guidance. To assist with this role, DCR has several resources available to aid localities and other agencies including the Virginia Flood Risk Information System (VFRIS), Local Floodplain Management Directory, training calendar, and a state model floodplain ordinance.

http://www.dcr.virginia.gov/floods

Dam Safety Program

The Dam Safety Program ensures proper and safe design, construction, operation, and maintenance of dams to protect public safety within the Commonwealth of Virginia. The program requires all dams of regulatory size apply for an Operation and Maintenance Certificate. To receive a Regular Operation and Maintenance Certificate, the owner must have include an assessment of the dam by a licensed professional engineer and an Emergency action Plan. If a dam has a deficiency but does not pose imminent danger to public safety, a Conditional Operation and Maintenance Certificate may be issued to allow the owner time to correct the deficiency.

Dams are classified with a hazard potential depending upon the downstream losses anticipated in event of failure. Hazard potential is unrelated to the structural integrity of a dam. Rather, it is directly related to potential adverse downstream impacts should the given dam fail. This program classifies dams into three categories based on hazard potential: high, significant, and low. To



be compliant with regulations, dams must be inspected by a professional engineer at varying times. High hazard potential dams must be inspected every two years and significant hazard potential dams must be inspected every three years. Low hazard potential dams must be inspected every six years, unless the dam would only cause damage to the property of the owner of the dam.

http://www.dcr.virginia.gov/dam-safety-and-floodplains/dam-safety-index

6.3 REGIONAL ASSISTANCE PROGRAMS

6.3.1 Planning District Commissions (PDC)

Technical Assistance

Each PDC can assist local officials with their recovery needs. PDCs offer a variety services including regional planning, feasibility studies, emergency preparedness, data collection, grant application writing, and grant management. PDCs are familiar with the local environment, issues, and past solutions; they also collaborate with other PDCs and can provide different insight for a local issue.

The Virginia Association of Planning District Commissions (VAPDC) connects the 21 PDCs throughout Virginia to encourage idea sharing and coordination to improve the Commonwealth of Virginia.

The VAPDC website hosts information about each PDC and collaborative efforts. It can be accessed here: http://www.vapdc.org.

6.4 PRIVATE ASSISTANCE PROGRAMS

6.4.1 Virginia Environmental Endowment

The Virginia Environmental Endowment (VEE) offers the following grant programs:

- James River Water Quality Improvement Program
- Virginia Program
- Kanawha and Ohio River Valleys Program

Projects that receive grants from VEE must have matching funds and must meet the requirements for progress reporting. VEE grants are competitive and funding fluctuates. For information on project requirements and



DOCUMENTING THE DISASTER

7.1 DAMAGE ASSESSMENTS & PERMITTING INITIAL DAMAGE ASSESSMENTS (IDA)

To obtain a disaster declaration and to be eligible for FEMA disaster assistance, damage must be properly recorded. VDEM requires local emergency managers to submit a Cumulative Local Initial Damage Assessment Report (IDA) within 72 of the event. The IDA is a summary of all damages to the community including infrastructure, residences, and businesses. VDEM



provides assistance with IDAs - see 5.4.1 for more information.

Substantial Damage (SD) Determinations

In compliance with the local floodplain ordinance and the Virginia USBC, any structure that is located in the SFHA that is damaged (any cause) must be assessed to determine if it was substantially damaged. The local floodplain administrator and building official are responsible for this assessment.

Substantial Damage means damage of any origin sustained by a structure whereby the cost of restoring the structure to its before-damaged condition would equal or exceed 50% of the market value of the structure before the damage occurred. Work on structures that are determined to be substantially damaged is considered to be substantial improvement, regardless of the actual repair work performed.

NOTE: 50% is the NFIP minimum threshold for substantial damage; localities may adopt a lower threshold or cumulative requirements in their local floodplain ordinance.

When a structure in the SFHA is substantially damaged, it must be brought into full compliance with the current floodplain ordinance and Virginia USBC requirements. It is important to capture the extent of damage BEFORE repairs or improvements are made to make an accurate determination, ensure compliance, and to make sure the property owners are fully aware of what will be necessary BEFORE they spend money on repairs. Local floodplain administrators can reach out to DCR or FEMA for further guidance.



Your community should have an administrative procedure for SD Determinations. It is important to know where the SFHA is in your community, approximately how many structures are there, what regulations apply, and who the necessary staff are to make SD Determinations before a disaster occurs. Coordinating with the emergency manager during the Initial Damage Assessment process to identify damaged structures in the SFHA can make the SD process more efficient.

Floodplain Development Permits

In accordance with the local floodplain ordinance, ALL development in the SFHA must be permitted. It is important to educate property owners on this requirement so they do not invest in repairs or improvements that may not be compliant, especially following a disaster.

Development, for floodplain permitting purposes, means any man-made change to improved or unimproved real estate, including but not limited to buildings or other structures, mining, dredging, filling, grading, paving, excavation or drilling operations or storage of equipment or materials.

This requirement CANNOT BE WAIVED because of a disaster. Other permits, such as building or zoning, may also be required. Local floodplain administrators can reach out to DCR or FEMA for further guidance.

7.2 STORING DATA

Data collection helps local communities prepare for future events by improving their basis for decision making. All data collected should be properly stored as soon as possible after the event so that it is not lost. Localities should make an effort to share data amongst themselves and possibly with other entities that may be interested. If data is appropriately stored and shared, an analysis can be completed and trends from the data will improve how communities prepare and react.



7.3 HIGH WATER MARKS

High water marks can help officials determine what areas were affected and to what extent. This information can help officials prioritize more susceptible areas or even perform targeted mitigation projects. To obtain high water marks, officials should make sure to take pictures, record levels, and record geographic points.

The USGS also maintains a national database that include high water mark information for many past flood events.

High water marks should correlate with



those taken in the past to allow for appropriate comparison. Maintaining high water marks can also become a valuable educational tool for local governments in reminding their citizens about past flood events. In addition, collecting observed data helps to validate hydrologic and hydraulic modeling analyses.

For more information on identifying and preserving high water marks, see *Identifying and Preserving High Water Marks, a* USGS publication: https://pubs.usgs.gov/tm/03/a24/tm3a24.pdf.

7.4 NOAA/NWS STORM DATA

The NWS documents impacts (including loss of life, injuries and dollar damages) from floods and flash floods every month on a county-by-county basis. This data is gathered from local media sources, law enforcement, emergency management, spotters, amateur radio and the public. This data is available on-line from January 1996 to the present and in hard-copy (pdf) form back to January, 1959.

https://www.ncdc.noaa.gov/stormevents



CONTACTLIST

ORGANIZATION	PHONE	WEBSITE	SOCIAL MEDIA
FEDERAL			
FEMA	800-621-3362	https://www.fema.gov/	y ▶ f ⊙
FEMA - Region III	215-931-5500	https://www.fema.gov/region-iii-dc-de- md-pa-va-wv	y b f o
USACE - Norfolk District	757-201-7500	http://www.nao.usace.army.mil/	y □ f ○
HUD - Field Office			
SBA - Region III (Mid-Atlantic)	610-382-3092	https://www.sba.gov/offices/regional/iii	y D f O
SBA -Richmond District Office	804-771-2400	https://www.sba.gov/offices/district/va /richmond	y D f O
NWS - Baltimore/Washington D.C.	703-996-2200	https://www.weather.gov/lwx/	y D 0
NWS - Blacksburg	540-552-1401	https://www.weather.gov/rnk/	y D O
NWS - Wakefield	757-899-4200	https://www.weather.gov/akq/	y D O
NWS - Morristown, TN	423-586-3771	https://www.weather.gov/mrx	y D O
NWS - Charleston, WV	304-746-0180	https://www.weather.gov/rlx	y D 0
USGS - Richmond Field Office	804-261-2600	https://www.usgs.gov/ centers/va-wv-water	y D
Virginia NCRS	804-287-1691	https://www.nrcs.usda.gov/wps/portal/nrcs/site/va/home/	y D 0
STATE			
DCR	804-786-6124	http://www.dcr.virginia.gov	У 🗅
VDEM - Headquarters	804-897-6500	http://www.vaemergency.gov/	y □ f ○
VDEM - Emergency Operations Center	804-674-2400	http://www.vaemergency.gov/	y □ f ○
REGIONAL			
Central Virginia Emergency Management Alliance	804-323-2033	http://www.richmondregional.com/CVE MA	yf
VOLUNTEER			
VaVOAD	N/A	http://www.vavoad.org	y f
Federation of Virginia Food Bank	804-521-2500	http://vafoodbanks.org/	y f
American Red Cross	800-733-2767		y D f (0)

COMMUNITY SECTION

ENACTOCINICA NACIONALITA	
EMERGENCY MANAGEMENT	Address
Phone:	Address:
E-mail:	Website:
FLOODPLAIN MANAGER	
Phone:	Address:
E-mail:	Website:
PUBLIC HEALTH	
Phone:	Address:
E-mail:	Website:
ROAD MAINTENANCE/CONSTRUCTIO	N
Phone:	Address:
E-mail:	Website:
PROPERTY ASSESSMENT AND TAX Q	UESTIONS
Phone:	Address:
E-mail:	Website:
HUMAN SERVICES AND HOUSING	
Phone:	Address:
E-mail:	Website:
SOLID WASTE DEPARTMENT	
Phone:	Address:
E-mail:	Website:
POLICE DEPARTMENT	
Phone:	Address:
E-mail:	Website:
BUILDING CODES/INSPECTIONS	
Phone:	Address:
E-mail:	Website:
PLANNING/ZONING	
Phone:	Address:
E-mail:	Website:
FIRE DEPARTMENT/EMS	
Phone:	Address:
E-mail:	Website:
	1



NOTES	



APPENDIX A: COMMONLY USED ABBREVIATIONS

AHPS Advanced Hydrologic Prediction System

AWIPS Advanced Weather Interactive Processing System

CERT Community Emergency Response Team

CRP Conservation Reserve Program

CWRLF Clean Water Revolving Loan Fund

DEQ Virginia Department of Environmental Quality

DHS U.S. Department of Homeland Security

DOE U.S. Department of Energy

DOT U.S. Department of Transportation

DWSRF Drinking Water State Revolving Fund

ECP Emergency Conservation Program

EDA Economic Development Administration

EHP Environmental and Historic Preservation

EMA Emergency Management Agency

EMAC Emergency Management Assistance Compact

EOC Emergency Operations Center

EPA U.S. Environmental Protection Agency

ESC Emergency Services Coordinator

FAA Federal Aviation Administration

FFMA File of File of Management Age

FEMA Federal Emergency Management Agency

FHA Federal Housing Administration
FHWA Federal Highway Administration

FRA Federal Railroad Administration

FTA Federal Transit Administration

FIRM Flood Insurance Rate Map

FSA Farm Service Agency

FMA Flood Mitigation Assistance

HMGP Hazard Mitigation Grant Program

HRPDC Hampton Roads Planning District Commission

HUD U.S. Department of Housing and Urban Development



IDA Cumulative Local Initial Damage Assessment Report

IRS Internal Revenue Service

NFIP National Flood Insurance Program

NFPA National Fire Protection Association

NOAA National Oceanic and Atmospheric Administration

NRCS Natural Resources Conservation Service

NSF National Science Foundation

NWM National Water Model

NWS National Weather Service
PDM Pre-Disaster Mitigation

PDC Planning District Commission

RD Rural Development

RFC River Forecast Center

SBA Small Business Administration

SFHA Special Flood Hazard Area

USACE United States Army Corps of Engineers
USDA United States Department of Agriculture

USGS United States Geological Survey

VAVOAD Virginia Voluntary Organizations Active in Disaster

DCR Virginia Department of Conservation and Recreation

DSIS Dam Safety Inventory System

VAPDC Virginia Association of Planning District Commissions

VCWRLF Virginia Clean Water Revolving Loan Fund

VDEQ Virginia Department of Environmental Quality


VDEM Virginia Department of Emergency Management

VDH Virginia Department of Health

VEOC Virginia Emergency Operations Center
VEE Virginia Environmental Endowment

WFO Weather Forecast Office





Charges for Assistance

Upon request, program services are provided to state, regional, and local governments; eligible Native American Indian tribes; and other nonfederal public agencies without charge. At their option, these entities may provide voluntary contributions toward requested services to expand the scope or accelerate the provision of those services.

Program services also are offered to non-water resource federal agencies and to the private sector on a 100 percent cost recovery basis. For most of these requests, payment is required before services are provided. A schedule of charges is used to recover the cost of services that take up to one day to provide. Letter requests or signed agreements are used to charge for those that take longer.

All requestors are encouraged to furnish available field survey data, maps, historical flood information, etc to help reduce the cost of services.

How to Request Assistance

Agencies, governments, organizations, and individuals interested in flood-related information or assistance should contact the appropriate Corps office indicated on the sheet attached to this brochure.

Information that is readily-available will be provided in response to a telephone request. A letter request is required for assistance that involves developing new data, making a map, or preparing a report. A sample letter request is provided.



Sample Letter for Flood Plain Management Services Program

(DATE)

Ms. Michelle Hamor, CFM Chief, Flood Plain Management Services Section Norfolk District, U.S. Army Corps of Engineers 803 Front Street Norfolk, Virginia 23510

Dear Ms. Hamor:

This is in reference to the U.S. Army Corps of Engineers' (USACE) Flood Plain Management Services Program. We understand that the provision of Section 206 of the Flood Control Act of 1960, as amended, provides authority for USACE to help mitigate flood losses. The (requesting agency, eligible Native American Indian tribe, or local government) requests assistance for (body of water or waterway), located in (city, township or county), in (state).

(Add brief paragraph describing problem or need.)

Property descriptions, (site plans, maps and/or photographs) are enclosed. Upon your review of this initial request, we would like to discuss the availability of information, required schedule, and level of effort required (to negotiate the appropriate charge, if applicable). We understand that FPMS program assistance is provided to public agencies at no charge but we may, at our option, provide voluntary contributions to expand the scope or accelerate the provision of those services.

(Signature of Cooperating Agency)



US Army Corps of Engineers ® Norfolk District

Michelle Hamor, CFM Chief, Flood Plain Management Services Section 803 Front Street Norfolk, Virginia 23510

757-201-7491
michelle.l.hamor@usace.army.mil
www.nao.usace.army.mil/BusinessWithUs/FloodPlainManagement.aspx



The Flood Plain Management ServicegProgram

People who live and work in the flood plain need to know about the flood hazard and the actions that they can take to reduce property damage and to prevent the loss of life caused by flooding. The FPMS Program was developed by the Corps of Engineers specifically to address this need.

Authority, Objective, and Scope

The program's authority stems from Section 206 of the 1960 Flood Control Act (PL 86-645), as amended. Its objective is to foster public understanding of the options for dealing with flood hazards and to promote prudent use and management of the Nation's flood plains.

Land use adjustments based on proper planning and the employment of techniques for controlling and reducing flood damages provide a rational way to balance the advantages and disadvantages of human settlement on flood plains. These adjustments are the key to sound flood plain management.

Types of Assistance

The FPMS program provides the full range of technical services and planning guidance that is needed to support effective flood plain management.



General Technical Services

The program develops or interprets site-specific data on obstructions to flood flows, flood formation, and timing; Flood depths or stages; floodwater velocities; and the extent, duration, and frequency of flooding. It also provides information on natural and cultural flood plain resources of note, as well as flood loss potentials before and after the use of flood plain management measures.

General Planning Assistance

On a larger scale, the program provides assistance and guidance in the form of "Special Studies" on all aspects of flood plain management planning including the possible impacts of off-flood plain land use changes on the physical, socio-economic, and environmental conditions of the flood plain.

This can range from helping a community identify present or future flood plain areas and related problems, to a broad assessment of which of the various remedial measures may be effectively used.

Some of the most common types of "Special Studies" include:

- Flood Plain Delineation/Flood Hazard Evaluation Studies
- Dam Break Analysis Studies
- Hurricane Evacuation Studies
- Flood Warning/Preparedness Studies
- Regulatory Floodway Studies
- Comprehensive Flood Plain Management Studies
- Flood Damage Reduction Studies
- Urbanization Impact Studies
- Stormwater Management Studies
- Flood Proofing Studies
- Inventory of Flood Prone Structures


The program also provides guidance and assistance for meeting standards of the National Flood Insurance Program and for conducting workshops and seminars on structural flood plain management measures, such as flood proofing.



Guides, Pamphlets, and Supporting Studies

Studies are conducted under the program to improve the methods and procedures for mitigating flood damages. Guides and pamphlets are also prepared on flood proofing techniques, flood plain regulations, flood plain occupancy, natural flood plain resources, and other related aspects of flood plain management.

The study findings and the guides and pamphlets are provided free-of-charge to federal agencies; eligible Native American Indian tribes, state, regional, and local governments; and private citizens for their use in addressing the flood hazard.





HOW TO REQUEST ASSISTANCE

State, local government, and tribal officials who are interested in obtaining planning assistance under this program can contact the appropriate Corps office for further details. Alternatively, interested parties can contact the appropriate state or tribal PAS coordinator to request assistance. In either case, the Corps will coordinate all requests for assistance with the state or tribal PAS coordinator to ensure that studies are initiated on state or tribal prioritized needs. The sample request for assistance letter provided in this brochure can be used.

The following map shows the civil works boundaries of each USACE District office that conducts studies in Virginia:



COST SHARING AGREEMENT

SAMPLE REQUEST LETTER

(DATE)

[Virginia USACE Program Manager]
Planning Assistance to States Program Coordinator
Norfolk District, U.S. Army Corps of Engineers
803 Front Street
Norfolk, Virginia 23510

Dear [Virginia USACE Program Manager]:

This is in reference to the U.S. Army Corps of Engineers' (USACE) Planning Assistance to States Program. We understand that the provisions of Section 22 of the Water Resources Development Act of 1974 (Public Law 93-251), as amended, provides authority for USACE to assist in the preparation of comprehensive plans for the development, utilization, and conservation of water and related land resources. The (name of state, eligible Native American Indian tribe, local government, or other non-Federal entity) requests planning assistance for (briefly describe problem or need, including, if appropriate, the name of the body of water or waterway, and city, township, etc), in (county and state).

We would like to discuss the availability of information, required schedule, and level of effort required in order to negotiate the appropriate Cost Sharing Agreement to initiate a Section 22 study. Please contact (name, title, phone number) to arrange further discussion of this inquiry.

(Signature of Cooperating Agency)



US Army Corps of Engineers ® Norfolk District

Richard Harr, PWS, CES Environmental Scientist Virginia Planning Assistance to States Program Manager 803 Front Street Norfolk, Virginia 23507

757-201-7746 richard.m.harr@usace.army.mil

PLANNING ASSISTANCE TO STATES VIRGINIA





AUTHORITY AND SCOPE

The Planning Assistance to States (PAS) Program is authorized by Section 22 of the Water Resources Development Act (WRDA) of 1974 (Public Law 93-251), as amended. This act provides authority for the Corps of Engineers to assist the states, local governments, and other non-Federal entities to include, eligible Native American Indian tribes, in the preparation of comprehensive plans for the development, utilization, and conservation of water and related land resources.

PROGRAM DEVELOPMENT

needed planning assistance The determined by the individual states and tribes. Every year, each state and eligible Native American Indian tribes provides the Corps of Engineers its request for studies under the program, and the Corps then accommodates as many studies as possible within the funding allotment. Typical studies are only planning level of detail; they do not include detailed design for project construction. These studies generally involve the analysis of existing data for planning using standard engineering purposes techniques, although some data collection is often necessary. Most studies become the basis for state, tribal, or local planning decisions.

TYPICAL STUDIES



The program can encompass many types of studies dealing with water resources issues. Types of studies conducted in recent years under the program to include the following:

- Water Supply and Demand Studies
- Water Conservation Studies
- Water Quality Studies
- Environmental Conservation/RestorationStudies
- Wetlands Evaluation Studies
- Dam Safety/Failure Studies
- Flood Damage Reduction Studies
- Flood Plain Management Studies
- Coastal Zone Management Studies

Examples of studies completed in the last few years by the Norfolk District include:

- Shallow Draft Navigation and Sediment Management Plans
- Chesapeake Bay Land Subsidence and Sea Level Change Study
- Small Oyster Restoration Studies
- Stream, Rainfall, and Water Quality Gauging Analysis
- Water Quality Studies to include review of Best Management Practices (BMPs)
- Stormwater Outfall Surveys



FUNDING

The PAS Program is funded annually by Congress. Nationwide annual funds may not exceed \$10 million, with not more than \$500,000 in any one year in any one state. Individual studies, of which there may be more than one per state or tribe per year, generally cost \$25,000 to \$75,000. These studies are cost shared on a 50 percent Federal—50 percent non-Federal basis (may include 100% work in kind).





PROCEDURE FOR GETTING A PROJECT

Local sponsor notifies Corps of the problem by sending a letter of intent



Corps determines if there is a Federal interest



If so, Corps conducts study; sponsor signs Feasibility Cost Sharing Agreement if study cost is over \$100.000



If study report is approved, sponsor signs Project Partnership Agreement and Corps then completes design and constructs project



Operations and maintenance begins

To contact the Continuing Authorities Program Manager, Daniel B. Hughes:

Write:

US Army Corps of Engineers Norfolk District (CENAO-WR-P) 803 Front Street Norfolk, VA 23510-1096

E-mail:

Daniel.B.Hughes@usace.army.mil


Phone:

(757) 201-7539





CONTINUING AUTHORITIES PROGRAM



US Army Corps

of Engineers

Norfolk District

CONTINUING AUTHORITIES PROGRAM

The "Continuing Authorities Program" or "CAP" is a group of legislative authorities that allows the Corps of Engineers to plan, design, and implement water resources projects without the need to obtain specific Congressional authorization for each project. The sponsoring agency may be a state, county, city, tribe, or other group and must cost share in the project. Additional requirements for each of the small project authorities are detailed in this brochure.

STREAMBANK AND SHORELINE EROSION PROTECTION

Section 14 of the Flood Control Act of 1946, as amended

PROJECT SCOPE

Provides for protection of public facilities/ services and historic properties in imminent danger of damage by natural stream or shoreline erosion



STUDY COSTS

Initial \$100,000 = 100% Federal Amount over \$100,000 = 50% Federal and 50% non-Federal

PROJECT COSTS*

Non-Federal sponsor pays 35% of total project costs with a minimum of 5% in cash Maximum Federal costs of \$5,000,000

0&M COSTS

100% Non-Federal

* Cost sharing for lands, easements, rights -of-way, relocations, and disposal areas varies by project authority.

BEACH EROSION AND HURRICANE AND STORM DAMAGE REDUCTION

Section 103 of the River and Harbor Act of 1962, as amended

PROJECT SCOPE

Provides for protection of shoreline properties and facilities against damages caused by storm-driven waves and currents



STUDY COSTS

Initial \$100.000 = 100% Federal Amount over \$100.000 = 50% Federal and 50% non-Federal

PROJECT COSTS*

Non-Federal sponsor pays 35% of total project costs

Maximum Federal costs of \$10,000,000

O&M COSTS

100% Non-Federal

NAVIGATION IMPROVEMENTS

Section 107 of the River and Harbor Act of 1960, as amended

PROJECT SCOPE

Provides for improvements to navigation, including dredging of channels, widening of turning basins, and construction of jetties and navigation aids



STUDY COSTS

Initial \$100.000 = 100% Federal Amount over \$100,000 = 50% Federal and 50% non-Federal

PROJECT COSTS*

Non-Federal sponsor pays 10% of costs during construction & 10% more over a period of up to 30 years for projects 20 feet deep or less for commercial navigation and 50% of costs for recreational navigation Maximum Federal costs of \$10,000,000

0&M COSTS

100% Federal for commercial navigation 100% Non-Federal for recreational navigation

SHORE DAMAGE PREVENTION OR MITIGATION **CAUSED BY FEDERAL NAVIGATION PROJECTS**

Section 111 of the River and Harbor Act of 1968, as amended

PROJECT SCOPE

Provides for prevention/mitigation of erosion-damaged shores caused by Federal navigation works



STUDY COSTS

Initial \$100.000 = 100% Federal Amount over \$100,000 is based on cost-sharing percentages for existing navigation project

PROJECT COSTS*

Cost-sharing percentages based on cost sharing for existing navigation project Maximum Federal costs of \$10.000.000

0&M COSTS

100% Non-Federal

FLOOD CONTROL

Section 205 of the Flood Control Act of 1948. as amended

PROJECT SCOPE

Provides for local protection from flooding by the construction or improvement of flood control works/systems



STUDY COSTS

Initial \$100.000-100% Federal Amount over \$100.000 = 50% Federal and 50% non-Federal

PROJECT COSTS*

Non-Federal sponsor pays 35% of total project costs with a minimum of 5% in cash Maximum Federal costs of \$10.000.000

0&M COSTS

100% Non-Federal

PROJECT MODIFICATIONS FOR THE

SNAGGING AND CLEARING FOR FLOOD

Section 208 of the Flood Control Act of 1954.

materials from the clearing operation only

Amount over \$100.000 = 50% Federal and 50%

Non-Federal sponsor pays 35% of total project

DAMAGE REDUCTION

Provides for local protection

from flooding by channel

clearing and excavation.

construction by use of

with limited embankment

Initial \$100,000 = 100% Federal

costs with a minimum of 5% in cash

Maximum Federal costs of \$500,000

as amended

STUDY COSTS

non-Federal

0&M COSTS

PROJECT COSTS*

100% Non-Federal

PROJECT SCOPE

Development Act of 1986, as amended

PROJECT SCOPE

Provides for improving environmental quality through modifications to Corps structures and operations of Corps structures or



implementation of measures in affected areas

STUDY COSTS

Initial \$100,000 = 100% Federal Amount over \$100,000 = 50% Federal and 50% non-Federal

PROJECT COSTS*

Non-Federal sponsor pays 25% of total project costs, all of which may be in work credited Maximum Federal costs of \$10,000,000

0&M COSTS

100% Non-Federal

BENEFICIAL USES OF DREDGED MATERIAL

Section 204 of the Water Resources Development Act of 1992, as amended

PROJECT SCOPE

Provides for protection. restoration, and creation of aquatic and/or



wetland habitats associated with dredging for authorized navigation projects

STUDY COSTS

100% Federal

PROJECT COSTS*

Non-Federal sponsor pays 35% of total project costs with a minimum of 5% in cash Maximum Federal costs of \$10,000,000

O&M COSTS

100% Non-Federal

AQUATIC ECOSYSTEM RESTORATION

Section 206 of the Water Resources Development Act of 1996, as amended

PROJECT SCOPE

Provides for restoration of degraded aquatic ecosystem structure, function, and dynamic processes to a less degraded, more natural condition



STUDY COSTS

Initial \$100.000 = 100% Federal Amount over \$100.000 = 50% Federal and 50% non-Federal

PROJECT COSTS*

Non-Federal sponsor pays 35% of total project

Maximum Federal costs of \$10,000,000

0&M COSTS

100% Non-Federal

