Appendices

Appendix I:
Additional Information
and Sample Sources

Appendix I: Additional information and Sample Source For Information or Samples Contact

Contact
Greenway and trail organizations
Small business development centers
Greenway and trail organizations
Local land trusts or conservancies, VOF
AASHTO
DEQ
DCR
PDCs, DCR
VDOT, Rail Transportation Division
Rails-to-Trails Conservancy
Local land trusts or conservancies
Scenic America, USFS
DEQ, Waste Division

building materials

Appendix II: Sample Partner Profile

Appendix II: Sample Partner Profile

This sample survey was developed by Jenkins & Quinn for the Cambria County Conservation and Recreation Authority.

- Distribute to key contacts
- Take to interviews with key informants
- Provide copies at initial public meetings

Par	tner Profile
1.	Name
	Address:
	Telephone:
2.	Are you a municipal official?YesNo
	If yes, title:
3.	Do you feel that people using a trail through your
	community would have a positive or negative effect on both
	your property and the area in general?
	Positive Negative
1.	Do you think business opportunities related to the trail
	would develop? Yes No
2.	What do you see as your municipality's role in assisting trial
- 4	development? (Check as many as you think may apply.
3.	preventative maintenance
4.	• capital improvements
5.	refuse removal
6.	use of community recreation funds
7.	police protection
8.	other
9.	Do you think your community is interested in attracting visitors, such as trail users, to your area? Yes No
⁻ 10.	visitors, such as trail users, to your area?YesNo Is there an active organization or person in your community
10.	who is recreation or trail oriented?
11.	Is there a person in your community who is familiar with the
	general history of your area, including the history of the
	railroad or the canal in the vicinity of the trail?
12.	Please use the space below for writing any additional
	comments. Thank you!

Source: Pennsylvania Greenways Partnership

Appendix III:
Sample Permission
Form and
Liability Waiver

Appendix III: Sample Permission Form and Liability Waiver

This is a sample for informational purposes only. Check with your own legal counsel for an instrument appropriate to your needs. Landowners such as utility companies may have a standard form for their own use. Each individual should sign a separate release form. Parent or guardian must sign for persons under age 18. Provide the landowner with your address and phone number. Provide description of any vehicles which will be used on the property.

he time period from	s and assigns, for personal red while on the property o
chrough me, my right to sue [Landowner] their heirs, successors, administrator injury and/or property damage incur [Landowner] This release is also intended to preclaters, executors, administrators, succeining Landowner] additional defendant in any action. This waiver is given in consideration carty named herein to enter upon the Landowner) the time period from	s and assigns, for personal red while on the property o
This release is also intended to preclairing Landowner) Landowner Landowner This release is also intended to preclairing, executors, administrators, succoining Landowner Landowner Additional defendant in any action. This waiver is given in consideration party named herein to enter upon the Landowner) Landowner Landowner he time period from	ude the parties and their sessors and assigns from
njury and/or property damage incur [Landowner] This release is also intended to preclaters, executors, administrators, succeoning Landowner] Idditional defendant in any action. This waiver is given in consideration party named herein to enter upon the Landowner) the time period from	ude the parties and their sessors and assigns from
This release is also intended to preclaters, executors, administrators, succoining Landowner) additional defendant in any action. This waiver is given in consideration party named herein to enter upon the Landowner) he time period from	ude the parties and their sessors and assigns from
neirs, executors, administrators, succeoining Landowner) Idditional defendant in any action. This waiver is given in consideration party named herein to enter upon the Landowner) the time period from	essors and assigns from
Idditional defendant in any action. This waiver is given in consideration party named herein to enter upon the Landowner) the time period from	as all
This waiver is given in consideration party named herein to enter upon the Landowner) he time period from	
Date)to (Date)	lands of during
signed, this day of	, 1999.
Signature)	
Witness)	

Source: Pennsylvania Greenways Partnership

Appendix IV: Sample Trail User Survey

Appendix IV: Sample Trail User Survey

Based on a form developed by the York County Rail Trail Authority. Provide a distribution box, collection box and firm writing surface. Locate in area sheltered from the weather. Collect and re-supply weekly. Compile results monthly or seasonally.

_	The second secon
	Trail User Survey
	Please take a few minutes to give us some helpful information. Thank you for your cooperation.
	Today's date:
4	I was on the trail from am/pm to am/pm
	I/We used the trail to:runbikehike/walkride horseback other (Please describe:)
	I/We use the trail:
	for the first time todaydailyweekly
	monthly seasonally during special events.
	How long did it take you to get to the trail today?
1	How many miles did you travel to get to the trail?
	Did you stop for purchases along the way such as rooms, > = = meals, supplies? Merchant Location
	Item or service purchased
	Amount spent
	Where did you start on the trail?
	Where did you end or how far did you go before returning to start?
	Number in your party:
-	Please indicate the number of trail users by age group that were in your party today:

	-5	_6-12	13-18	19-29
3(0-39	40-49	50-59	60+
Female: 0-	5	6-12	13-18	19-2
)-39	40-49	50-59	60+
35				
Trail condition	War Company of the Control	The second secon		1 =
Excelle	nt	Good	Fair	Poor
Describe what	you liked	most and	east about ve	our trail
experience:			74	
的地名		德 治疗医	1.11 1.15	
to the second	. Ogith			
	100	er former was		
Would you be	interested	in helping	on projects o	or activities
Would you be clated to the t	interested rail? If so	in helping Please pro	ovide your na	ame,
Would you be elated to the taddress, phone	interested rail? If so	in helping Please pro	ovide your na	ame,
Would you be clated to the t	interested rail? If so	in helping Please pro and particu	ovide your na lar interest, i	ame, f any:
Would you be clated to the t	interested rail? If so	in helping Please pro	ovide your na lar interest, i	ame, f any:
Would you be clated to the t	interested rail? If so	in helping Please pro and particu	ovide your na lar interest, i	ame, f any:
Would you be elated to the to didress, phone	interested rail? If so	in helping Please pro and particu	ovide your na lar interest, i	ame, f any:
Would you be elated to the to iddress, phone	interested rail? If so number,	in helping Please pro and particu	ovide your na lar interest, i	ame, f any:
Would you be elated to the to ddress, phone	interested rail? If so number,	in helping Please pro and particu	ovide your na lar interest, i	ame, f any:
Would you be elated to the to ddress, phone	interested rail? If so a number,	in helping Please pro and particu	ovide your na lar interest, i	ame, f any:
Would you be elated to the to didress, phone Name: Celephone: Address:	interested rail? If so a number,	in helping Please pro and particu	ovide your nalar interest, i	ame, f any:

Source: Pennsylvania Greenways Partnership

Appendix V· A Community Value Survey

A Community Values Survey

Which of the following open space, transportation, recreation, and/or environmental resource issues do you believe are most important? (Please indicate a maximum of three issues, ranking them from 1 to 3, with 1

- being the most important.)

 A. Agriculture preservation
- B. Open space conservation
- C. Protection of historic buildings and sites
- D. Natural Resources protection (e.g., groundwater, floodplains, wildlife habitat, important woodlands)
 E. Opportunities for passive recreation (e.g., trails,

scenic views)

A. Acquire open space

- F. Availability of active recreation facilities (e.g., areas for field and court sports, etc.)
- G. Alternative modes of transportation (such as walking trails and safe bicycle facilities throughout the community) which reduce reliance on motor vehi-
- cles H. Other:
- 2. The township plans to use several means to achieve its open space and recreation goals including donation, purchase, and regulation. In some cases, spending township funds may be the most effective approach. Assuming the funds were clearly marked for the stated
 - purpose, would you be willing to have your current municipal taxes matched with grant funds to support the following? (Please indicate your choices with a X.)

- B. Acquire trail easements or rights-of-way
- C. Purchase land for park and recreation facilities
- D. Construct trails throughout the community to provide alternative forms of transportation and recreation
- E. Develop park facilities on existing township landsF. Operate active recreation programs (e.g., youth

leagues)

H. Other: _

- G. Operate community programs (e.g., community fairs, parades, cultural events)
- 2A. Would you be willing to pay increased municipal taxes to support the items you indicated a willingness to support above?

No

Yes

- 3. How well, in your opinion, is the township addressing the following issues? (Indicate one of the following responses for each category: Satisfied, Insufficient Twp. action/regulation, Twp is overly involved, No
 - Opinion/Inadequate Information.)

 A. Environmental resource protection
 - B. Historic resource protection
 - C. Conservation of open space
 - D. Provision of, and access to, recreation facilities and programs

6

E. Protection of existing trail network

Source: Brandywine Conservancy

F. Provision of trails for recreation purposes or as alternative forms of transportation	Investment (including residence(s) rented to another) Industrial/Manufacturing
 Where do you generally participate in recreational activities? (Please check as many as apply.) 	Other:
At home At school	The second secon
	7. Approximately how large is your property?
8	(Check only one)
township.	Less than 1 acre
	1—2 acres
On trails provided by	3—5 acres
At local parks; please specify here	6—10 acres
the local parks, please specify here	11—50 acres
	More than 50 acres
At private recreational sites (e.g., the YMCA, spas, ath- letic clubs); please specify which sites.	Please indicate the type of dwelling in which you live. Single-family detached house
The state of the s	Twin, duplex, or double
Other:	Multippit building (a a
	Multiunit building (e.g., apartment, townhouse,
	condominium)
5 For each of the following manager 1	Mobile home
5. For each of the following recreational activities, please	Nonresident property owner
indicate those in which you and members of your	Other:
household currently participate: Please also note those	TX. Y. —
activities for which you would support actions to make	9: How long have you lived in the township?
more facilities available. (Place a check next to each	Less than 1 year
activity that applies.)	1—5 years
A. Sight-seeing or pleasure driving	
B. Walking/Hiking	5—10 years
C. Jogging	10—25 years
D. Nature enjoyment/contemplation	More than 25 years
E. Fishing	Nonresident property owner
F. Swimming	Would a local network of trails, linked to recre-
G. Boating	ation areas and/or schools, work, or commercial areas
H. Canoeing	make it easier for you and/or your family to travel to
I. Field sports (e.g., softball, baseball, football, soccer)	local destinations or participate in recreation activities?
J. Iennis	Yes No
K. Basketball	
L. Volleyball	If yes, please indicate the types of trail(s) you
M. Bicycling	would prefer:
N. Winter sports (e.g., ice skating, cross-country ski-	Walking/hiking
ing)	Horseback
O. Camping	Bicycle (pedal)
P. Picnicking	Other
Q. Golf	11. Please tally the number of persons in your household
The Market Cold State of the C	in each of the age groups below. Enter the number of
R. Horseback riding	persons in your household in that person's age group.
S. Other equestrian activities	Also would you circle the more for the
T. Community recreational programs	Also, would you circle the mark for the person or per-
U. Other:	sons who is (are) completing this form?
	Males Females Age Groups
What is the principal use of your property?	ge Groups
(Check only one.)	——— 0—5 years
Daridanas1	6—11 years
Residence only Farm	12-18 years
Office Commental	19-45 years
Commercial	45-65 years
	Over 65 years
20	ora objects
	641

12. If trails are created in	Township,
what means would you prefe	r be used? Check all that
you feel are appropriate.	
Create trails beside exis	sting roads
Create trails on former	rail corridors
Create trails on private permission	property with owner's
Require trails to be created division process	ited as part of the sub-
Other means?	
13. For those members of your hing, where is/are their place(s) indicate one place of employning.) Work at home/farm Work inside the township Work outside the township. If please give location:	of employment? (Please nent for each adult work-

Appendix VI: Trail Use Rules and Regulations Guidelines

Appendix VI: Trail Use Rules and Regulations Guidelines

Trail use rules and regulations clarify what is expected of users and will vary greatly depending on the nature of terrain, facilities, and user groups. Consider the following in all cases:

- · Give reasons for the rules
- Provide a brief statement of the type of trail experience sought
- · Print rules in brochures and on maps
- · Post regulations prominently at trail heads

Rules and regulations should address the following:

- Trail uses permitted or prohibited
- Hours of operation (usually from dusk to dawn)
- Trash policy (usually Carry In, Carry Out)
- Fire policy (if, where, and when fires are permissible)
- Wildlife protection policy (usually do not collect or disturb wildlife)
- Use limitation (usually stay on the trail and stay out of marked sensitive areas)
- Speed limit (for bicycles and motorized vehicles)
- Lane usage (for multi-use trail) or direction of travel (for one-way loops)
- Pet walking policy (usually dogs must be on leash at all times and curb your dog)

Source: Pennsylvania Greenways Partnership

Appendix VII: Trail Assessment Form

Appendix VII: Trail Assessment Form

- · Train volunteers to use this form by assessing a section together
- Divide the trail into tenth mile segments and mark with stakes
- Document with photos before and after improvements

Date:	A TO THE PROPERTY OF A SECURE AND A SECURE AND A SECURE ASSESSMENT AND A SECURE ASSESSMENT ASSESSME
Gradient:	
Trail Surface Width:	ce Material:
Height of o	verhanging vegetation:
Condition of	of trail surface:
(rough, smo	both, level, uneven, pitted, rutted)
Drainage:	Draining onto or across trail bed Draining off trail bed
	Water standing on trail bed
	d culverts:
	d culverts: ondition, apparent effectiveness)
(list size, co	
(list size, co	ondition, apparent effectiveness)
(list size, co Utility Cro (undergrou Road and r	ondition, apparent effectiveness) ssings: nd, above ground) ailroad crossings:
(list size, co Utility Cro (undergrou Road and r (describe a	ondition, apparent effectiveness) ssings: nd, above ground) ailroad crossings: ccess, parking, sight lines, general appearance)
(list size, co Utility Croa (undergrou Road and r (describe a Adjacent la	ondition, apparent effectiveness) ssings: nd, above ground) ailroad crossings: ccess, parking, sight lines, general appearance) and use:
(list size, co Utility Croa (undergrou Road and r (describe a Adjacent la	ondition, apparent effectiveness) ssings: nd, above ground) ailroad crossings: ccess, parking, sight lines, general appearance)
(list size, co Utility Croa (undergrou Road and ra (describe a Adjacent la (farm, fore) Potential et	ondition, apparent effectiveness) ssings: nd, above ground) ailroad crossings: ccess, parking, sight lines, general appearance) and use: st, residence, industrial, commercial, other) nvironmental hazards:
(list size, co Utility Cro- (undergrou Road and r (describe a Adjacent la (farm, fore- Potential ed (dumping,	ondition, apparent effectiveness) ssings: nd, above ground) ailroad crossings: ccess, parking, sight lines, general appearance) and use: st, residence, industrial, commercial, other) nvironmental hazards:
(list size, co Utility Croa (undergrou Road and ra (describe a Adjacent la (farm, fore) Potential ed (dumping, Potential al	ondition, apparent effectiveness) ssings: nd, above ground) ailroad crossings: ccess, parking, sight lines, general appearance) and use: st, residence, industrial, commercial, other) nvironmental hazards:

Source: Pennsylvania Greenways Partnership

Appendix VIII:
Model Easement
for a Trail

Mod 1 Easement for a Trail

THIS GRANT OF EASEMENT AND DECLARATION OF RESTRICTIVE COVENANTS, hereinafter referred to as the "Easement" made the day of in the year of our Lord One Thousand Nine Hundred and Ninety(199_). BETWEEN, (husband and wife) (single man) (single woman), having an address of, party of the first part, hereinafter called "Grantor",	WHEREAS, the Trail Easement Area contains greater than miles of frontage along Road and Road, and the public travelling these roads are afforded scenic views of the forestlands, grasslands, farm fields, and wetlands, whose beauty and open character shall be available for outdoor recreation and transportation by and the education of the general public by this Easement; and Township
AND TOWNSHIP OF, party of the second part, hereinafter called "Grantee," WITNESSETH;	comprehensive Plan, adopted in 19, sets forth general community goals, which include [Indicate here any goa which would directly or indirectly relate to the development of the trails system]; and WHEREAS, the
WHEREAS, Grantor is the owner of certain tracts of ground located in Township, County, Commonwealth of Pennsylvania, containing acres of land, more or less, hereinafter called the "Trail Easement Area", which includes the following parcels; as shown on a plan entitled dated, 199, last revised	Ordinance, adopted in 19, defines community objective which include "Securing and protecting pedestrian and non-motorized transportation facilities consistent with the transportation plan and trails map" and to this end the township requires dedication of land for transportation and recreation purposes; and WHEREAS, Grantor further intends, as owner of the Property, to convey to Grantee the right to preserve and
n prepared for, and further revised on, attached hereto and made a part hereof as Exhibit "A", and as described by legal descriptions, attached hereto and made a part hereof as Exhibit "B"; and	Trail Easement Area in perpetuity; and WHEREAS, Grantee is a publicly-supported, tax- exempt non-profit organization, qualified under Section 501(c)3 and 170(h) of the Internal Revenue Code, whose
WHEREAS, the trail easement area contains eet/miles of public trail(s) which, by this Easement, will be available for outdoor recreation and transportation by and the education of the general public; and	primary purpose is the; and WHEREAS, Grantee agrees by accepting this Easement to honor the intentions of Grantor stated herein and to preserve and protect in perpetuity the Recreation and Transportation Values of the Trail Easement Area for the

Source: Brandywine Conservancy

benefit of this generation and generations to come.

NOW THEREFORE, for and in consideration of the above and the mutual covenants, terms, conditions, restrictions, and promises herein contained, pursuant to the laws of __[state]__ and in particular __[specific statutory authority]__, and for the further consideration of the sum of Five Dollars (\$5.00), lawful money of the United States of America, in hand paid by Grantee to Grantor, the receipt of which is hereby acknowledged, the parties hereto, intending to be legally bound, do hereby mutually agree, grant, convey, and declare as follows:

STATEMENT OF GRANT

Grantor hereby voluntarily, unconditionally and absolutely grants and conveys unto Grantee, its successors and assigns, an Easement in Gross and a Declaration of Restrictive Covenants, in perpetuity, over the Trail Easement Area, as more particularly hereinafter set forth exclusively for the purposes of preserving and protecting the present natural, scenic, open space, educational, and recreation and transportation values of the Trail Easement Area (such purposes hereinafter referred to as the "Recreation and Transportation Purposes"). Grantee hereby accepts the Easement and agrees to hold it exclusively for such Recreation and Transportation Purposes.

2. PUBLIC ACCESS

In furtherance of the Transportation and Recreation Purposes of this Easement set forth in Paragraph 1 above, Grantor hereby declares and covenants that the general public shall have and be allowed regular access to the Trail Easement Area for the transportation and recreation scientific, and educational purposes described in sub-paragraph A and subject to the limitations contained in sub-paragraphs B, C, and D of this Paragraph 2.

As used herein, Trail is defined as: A corridor of at least ten (10) feet in width through which passes, or will pass, a trail as part of the ______ Township Comprehensive Trail System or as otherwise authorized by the Township. A trail is to serve transportation and recreation functions for one or more of the following: walkers, runners, bicyclists, horseback riders, and cross-country skiers; trails shall exclude all motorized vehicles except as authorized by the Township for maintenance, management and emergency purposes. Trail Easement Area is defined as: the area (a minimum of twenty (20) feet wide) that contains the trail and is restricted from development which would inhibit the use of the trail.

A. The public shall be permitted access to the "Trail Easement Area", as shown on Exhibit "A", for the following activities, except to the extent that Grantee may determine that such activities are inconsistent with the Conservation Purposes for which this Easement is granted:

(i) Nature study and scientific research, including bird watching and the study of fauna and flora, supervised by an organization described in Section 170(h)(3) of the Internal Revenue Code

- (ii) Horseback riding;
- (iii) Cross-country skiing;
- (iv) Hiking, biking and jogging; and
- (v) Painting, sketching, and photography.
- B. Public access to the Trail Easement Area shall be restricted to the "Trail Easement Area" as shown on Exhibit "A". Grantee retains the right, as it may deem necessary, in order to preserve and protect the Transportation and Recreation Values of the Trail Easement Area and the Transportation and Recreation Purposes to repair the Trail Easement Area, relocate60 the Trail within the Trail Easement Area, or temporarily prohibit public access to the Trail Easement Area.

C. The activities described in sub-paragraph A of this Paragraph 2 shall be conducted in such a manner as to preserve and protect the Transportation and Recreation Values of the Trail Easement Area, and in this connection the following specific limitations shall apply with respect to use of the Trail Easement Area by the general public and shall be enforceable by Grantor and/or Grantee:

- (i) Use of any motorized vehicle or similar mechanical means of locomotion, including automobiles, motorcycles, snowmobiles, or other all-terrain vehicles shall be prohibited;
- (ii) Smoking of tobacco or other substances, or lighting of fires of any kind shall be prohibited;
- (iii) Consumption of alcoholic beverages or use of any kind of stimulant or drug shall be prohibited;
- (iv) Trapping or hunting with firearms, bow and arrow, or any other form of arms or weapons shall be prohibited;
 and
- (v) Overnight camping or sleeping shall be prohibited. Grantee shall have the right to impose any additional limitations with respect to the Trail Easement Area, as it deems necessary or appropriate in order to preserve and protect the Transportation and Recreation Values of the Trail Easement Area and the Transportation and Recreation Purposes for which this Easement is donated.
- D. Grantee shall have the right to require Grantor to keep the Trail Easement Area free from obstructions which prevent reasonable pedestrian (and equestrian) access to and along the Trail Easement Area including but not limited to structures, fences and fallen trees.

3. NOTICE

All notices, consents, approvals, or other communication hereunder shall be in writing and shall be deemed properly given if sent by U.S. certified mail, return receipt requested, addressed to the appropriate party or successor in interest, at the address most recently provided.

4. PROHIBITION OF PUBLIC ACCESS

Nothing herein shall be construed as a grant to the general public, or to a person or persons, the right to enter upon any part of the Grantor's property other than as described in Paragraphs 2, herein. Grantor reserves unto themselves and its successors in title to the Trail Easement

Area, all rights, privileges, powers, and immunities, including the right of exclusive possession and enjoyment, subject only to the terms and covenants of this Easement.

- 5. ENFORCEMENT RIGHTS OF GRANTEE
- A. To accomplish the purposes of this Easement the following rights are conveyed to Grantee by this Easement:
- (i) To preserve and protect the Transportation and Recreation Values of the Trail Easement Area;
- (ii) To prevent any activity on or use of the Trail Easement Area that is inconsistent with the purpose of this Easement and to require the restoration of such areas or features of the Trail Easement Area that may be damaged by any inconsistent activity or use, pursuant to subparagraphs B, C, and D of this Paragraph 5.

B. In the event that a violation of the terms of this Easement by Grantor or by a third party comes to the attention of Grantee, Grantee shall notify Grantor in writing of such violation and demand corrective action sufficient to cure the violation, and where the violation involves injury to the Trail Easement Area resulting from any use or activity inconsistent with the purposes of this Easement, to restore the portion of the Trail Easement Area so injured. If Grantor fails to cure the violation within thirty (30) days after receipt of such notice thereof from Grantee, or under circumstance where the violation cannot reasonably be assured within the thirty (30) day period, fails to begin curing such violation within the thirty (30) day period, or fails to continue diligently to cure such violation until finally cured, Grantee may bring an action at law or in equity in a court of competent jurisdiction to enforce the terms of this Easement, to enjoin the violation, ex parte as necessary, by temporary or permanent injunction, to recover any damages to which it may be entitled for violation of the terms of this Easement or injury to any Transportation and Recreation Values protected by the terms of this Easement, including damages for the loss of scenic, aesthetic, or environmental values, and to require the restoration of the Trail Easement Area to the condition that existing prior to any such injury. Without limiting Grantor's liability therefor, Grantee, in its sole discretion, may apply any damages recovered to the cost of undertaking any corrective action on the Trail Easement Area. If Grantee, in its sole discretion, determines that circumstance require immediate action to prevent or mitigate significant damage to the Recreation and Transportation Values of the Trail Easement Area, Grantee may pursue its remedies under this Paragraph 5 without prior notice to Grantor or without waiting for the period provided for cure to expire.

C. Grantee's rights under this Paragraph 5 apply equally in the event of either actual or threatened violations of the terms of this Easement, and Grantor agrees that Grantee's remedies at law for any violation of the terms of this easement are inadequate and that Grantee shall be entitled to the injunctive relief described in this Paragraph,

both prohibitive and mandatory, in addition to such other relief to which Grantee may be entitled, including specific performance of the terms of this Easement, without necessity of proving either actual damages or the inadequacy of otherwise available legal remedies.

- D. Any costs incurred by Grantee in enforcing the terms of this Easement against Grantor, including, without limitation, costs of suit and attorneys' fees, and any costs or restoration necessitated by Grantor's violation of the terms of this Easement shall be borne by Grantor.
- 6. MAINTENANCE AND ASSESSMENT OBLIGA-TIONS OF GRANTEE

Note: Obligations may vary depending on whether the municipality holds the Trail Easement Area by easement or by ownership. If it holds the area by ownership or if it agrees through the easement to accept responsibilities, it is responsible for maintenance and assessment. In general, the municipality should be-prepared to accept maintenance responsibilities except where the trail is on high traffic-generating properties much as commercial higher density residential or institutional properties for example municipally owned trails are generally not assessed taxes. Where trail easement areas remain in private ownership, the municipality should support waiver of assessment by county assessment offices.

Grantee shall be [if trail is to be publicly owned and maintained] under no obligation to maintain the Trail Easement Area, or any portion thereof, or pay taxes or assessments thereon. Any action by Grantee such as maintenance of the Trail Easement Area or any other act by Grantor [Grantee-if privately held] to protect the Trail Easement Area shall be deemed merely a gratuitous act which shall create no obligation on the part of Grantor [Grantee].

7. SUCCESSORS IN INTEREST

Except where the context requires otherwise, the term "Grantor" and "Grantee", as used in this instrument, and any pronouns used in place thereof, shall mean and include, respectively, Grantor and his personal representatives, heirs, successors in title, and assigns, and Grantee and its successors and assigns.

8. STATEMENT OF COMPLIANCE

Grantor hereby agrees to request in writing at least thirty (30) days prior to the sale, transfer, or long term [ten (10) years or more] lease of the property containing the Trail Easement Area, or any portion thereof, a written instrument from Grantee stating that Grantor is in compliance with the terms and conditions of this Easement, or if Grantor is not in compliance with the terms and conditions of this Easement, stating what violations of this Easement exist. Grantee agrees in such cases or at any other time to acknowledge, execute, and deliver to Grantor or to any mortgagee, transferee, purchaser, or lessee such a written instrument concerning compliance within thirty (30) days of written request from Grantor. Grantor shall

provide a copy of Grantee's compliance statement to any purchaser, mortgagee, lessee, or assignee and shall advise Grantee in writing at least ten (10) days in advance of any transfer, long term lease, or sale of the Trail Easement Area, or any portion thereof. Any costs incurred by Grantee in determining compliance and advising Grantor as to compliance or costs incurred as a result of Grantor's failure to notify Grantee of transfer, sale, assignment, or long term lease of the Trail Easement Area, or any portion

failure to notify Grantee of transfer, sale, assignment, or long term lease of the Trail Easement Area, or any portion thereof, shall be paid by Grantor, [if the municipality does not agree to absorb such costs] his successors or assigns.

9. LIMITATION OF GRANTOR LIABILITY

9. LIMITATION OF GRANTOR LIABILITY
Grantor, and each subsequent owner of the Trail
Easement Area, shall have no personal liability for the
observance or performance of the covenants and obligations of Grantor hereunder after such party has conveyed
his, her, its, or their interest in the Trail Easement Area,
provided that the provisions of Paragraph 8, above, have
been fulfilled and all obligations thereunder discharged.
10. HOLD HARMLESS
Grantee, and each subsequent holder of the Trail

Easement Area, shall hold harmless, indemnify, and defend Grantor and its heirs, personal representatives, successors, and assigns from and against all liability, penalties, costs, losses, damages, expenses, causes of action, claims, demands, or judgements, including, without limitation, reasonable attorneys' fees, arising from or in any way con-

reasonable attorneys' fees, arising from or in any way connected with: (1) injury to or the death of any person, or physical damage to any property, resulting from any act, omission, condition, or other matter related to or occurring on or about the Trail Easement Area, regardless of cause, unless due solely to the gross negligence or willful

misconduct of the Grantor and its heirs, personal representatives, successors, and assigns; (2) the obligations specified in Paragraph 6, herein; and (3) the existence or administration of this Easement.

11. STIPULATED VALUE OF GRANTEE'S INTEREST A. Grantor acknowledges that this Easement constitutes a real property interest in the Trail Easement Area immediately vested in Grantee, and that such interest has a fair market value. For purposes of allocating net proceeds

in an extinguishment of all or part of this Easement pursuant to Paragraph 12 herein, the share of Grantee's interest shall not be less than the percentage that the fair market value of this Easement on the date hereof bears to the fair market value of the Trail Easement Area prior to considering the effects of this Easement (hereinafter called the "Easement Percentage").

The values for calculating the Easement Percentage shall be based upon a Qualified Appraisal obtained by Grantor for federal income tax purposes. Upon receipt of such Qualified Appraisal, Grantor shall provide a copy of the Qualified Appraisal to Grantee. In the event that Grantor does not obtain a Qualified Appraisal, the Easement Percentage shall be thirty five (35) percent of

fair market value.

B. Grantor and Grantee, and any successors in interests, shall exhaust all legal remedies in order to preserve and protect the Transportation and Recreation Purposes of this Easement. Grantor shall cooperate with Grantee in Grantee's performance of its obligations under this Paragraph 11.

C. In the event that all or part of this Easement is taken in exercise of eminent domain by public, corporate, or other authority so as to abrogate the transportation and recreation goals imposed by this Easement, Grantor and Grantee shall join in appropriate action at the time of such taking to recover the full value of the taking and all incidental or direct damages resulting from the taking. All reasonable expenses incurred by Grantor and Grantee in an effort to prevent a taking or in an effort to recover the full value of a taking shall be shared on an equal basis out of any recovered proceeds except in the event that (i) Grantor and Grantee agree in writing to an alternative means for sharing such expenses, or (ii) all or part of this Easement is extinguished as a result of a judicial proceeding brought by or on behalf of Grantor which, in that event, then all expenses shall be paid by Grantor.

12. EXTINGUISHMENT OF EASEMENT AND DISTRIBUTION OF NET PROCEEDS

A. In the event that all or part of the Trail Easement

Area interests subject to this Easement are involuntarily extinguished by (i) an action in eminent domain, (ii) other judicial proceedings, or (iii) settlement is reached between Grantor, Grantee, and condemner under threat of condemnation, and Grantor joins with Grantee in accordance with Paragraph 11.B. and 11.C. above, Grantee's share of any proceeds recovered from any compensation in eminent domain or judicial proceedings or from the first lawful sale of the Trail Easement Area, after the restrictions within this Easement have been extinguished, shall equal the Easement Percentage, provided that a larger percentage has not been stipulated by agreement between Grantee and Grantor.

B. In the event that all or part of the Trail Easement Area interests subject to this Easement are extinguished by (i) an action in eminent domain, (ii) other judicial proceedings, or (iii) settlement is reached between Grantor, Grantee, and condemner under threat of condemnation, where such action is brought by or on behalf of Grantor or where Grantor does not join with Grantee in accordance with Paragraph 11.B. and 11.C. above, the value of the interests so taken shall be determined by an independent appraisal and the net proceeds recovered from any compensation in eminent domain or judicial proceedings or from the first lawful sale of the Trail Easement Area after the restrictions within this Easement have been extinguished, shall be distributed between Grantor and Grantee in accordance with the findings of an independent appraisal of the interests taken which has been conducted

by a Qualified Appraiser. Provided, however, that in no event shall Grantee's share of said net proceeds be less than the Easement Percentage.

C. Grantee shall use its share of any net proceeds recovered, as described in this Paragraph 12, exclusively for the protection or acquisition of interests in land or for Transportation and Recreation Purposes or for improvement to the trails system.

For purposes of this Paragraph, proceeds shall not include an amount equal to the fair market value of any Improvements by the Grantor to the Trail Easement Area affected by the condemnation or judicial action or any improvements to the Trail Easement Area by the Grantee, which were not included in the calculations by which the Easement Percentage was established.

13. FAILURE OF GRANTEE TO ENFORCE

If at any time any organization, agency, or person having rights or duties hereunder as Grantee shall fail to enforce the restrictions set forth in this Easement, Grantor, or any governmental unit of County, shall have the right to bring suit against Grantee for specific performance.

14. TRANSFER OF GRANTEE'S INTEREST

A. Grantee, its successors and assigns, shall have the right to assign either wholly or partially its right, title, and interest hereunder only to an organization able to enforce the restrictions contained herein which has purposes similar to those of Grantee, and which encompasses the purposes set forth in this Easement. Such an organization must at the time of the assignment be a governmental unit qualified organization within the meaning of Section 170(h)(3) of the Internal Revenue Code of 1986 (or its successor provisions), hereinafter the "Code", and one which is organized or operated primarily or substantially for one of the conservation purposes specified in Section 170(h)(4)(A) of the Code. Any transfer or assignment of benefits by Grantee, its successors or assigns, must require the transferee or assignee to carry out the Transportation and Recreation Purposes of this Easement.

B. In the event Grantee shall cease to exist or to be a qualified organization as described in Subparagraph 14.A., herein, its rights and duties hereunder shall become vested in and fall upon one of the following named entities, or such other qualified organization as may then be determined, to the extent such entity shall evidence acceptance of and agree to fully enforce same:

mined, to	o the extent such entity shall eviden	ce acceptance
of and ag	gree to fully enforce same:	
(i)	Land Trust;	
(ii)	Valley Association;	
(iii)	The Nature Conservancy;	
(iv)	Watershed Association;	
(v)	The Township(s) of	, political sub-
division((s) of County and the	-
Commo	nwealth of Pennsylvania;	

Commonwealth of Pennsylvania; or

County, a political subdivision of the

(vii) Such other organizations as may be designated under the doctrine of cy pres by a court of competent jurisdiction; provided, however, that at the time of such designation, such entity shall be an organization as described in Subparagraph 14.A. herein.

[Use the following paragraph only if funds were received by a private organization or a municipality as Grantee.]

C. Upon the occurrence of any transfer or assignment of this Easement, Grantee shall also transfer to the transferee or assignee the then-value of any endowment funds received by Grantee from Grantor to support Grantee's obligation to monitor and enforce of this Easement, and the transferee shall hold such funds for such purposes and be subject to the provisions of this subparagraph C.

15. EASEMENT IN PERPETUITY

The provisions hereof shall inure to and be binding upon the heirs, executors, administrators, devises, successors, and assigns, as the case may be, of the parties hereto and shall be covenants running with the land in perpetuity.

16. SEVERABILITY

This Easement shall be construed in its entirety, however, in the event that any provision or restriction of this Easement or the application thereof to any person or circumstance is found to be invalid, the remainder of the provisions and restrictions of this Easement, and the application of such provision or restriction to persons or circumstances other than those as to which it is found to be invalid, shall not be affected thereby.

17. ACKNOWLEDGEMENTS

£ 100

A. Grantor attests that Grantor is the owner of the Trail Easement Area and that the Trail Easement Area is not subject to a mortgage as of the date of this Easement. [Alternatively, a subordination agreement from the mortgagor for the Trail Easement Area must be obtained. Most mortgage companies will do so if the mortgage is for less than property value.]

IN WITNESS WHEREOF, and again stating their intention to be legally bound hereby, the said parties have hereunto set their hands and respective seals on the day and year first above written.

WITNESS	
ВУ	
(SEAL)	
ATTEST	,
	•
) ss.

Same

sonally to be such, and severally acknown Indenture to be their deed.	wledged this
GIVEN under my hand and seal of o	office, the day and
year aforesaid.	
Notary Public	
-	,
) ss.
··)

, party to this Indenture, known to me per-

BE IT REMEMBERED that on this day of______, 199___, personally appeared before me, the Subscriber, a Notary Public for the State and County aforesaid,

existing under the laws of the State of Delaware, party to this Agreement, and acknowledge this Indenture to be his act and deed and the act and deed of said corporation; that the signature of the President thereto is in his own proper handwriting and the seal affixed is the common and corporate seal of said corporation, and that his act of sealing, executing, acknowledging and delivering said Indenture was duly authorized by a resolution of the Board of Directors of said corporation.

day of _

BE IT REMEMBERED that on this

GIVEN under my Hand and Seal of Office, the day and year aforesaid.

Notary Public

Appendix IX. Trail Construction Costs

TRAIL CONSTRUCTION COSTS

Type of Work	Unit	Cost per Unit
Surveying/Staking	1,000 LF	\$15,000
Clearing/Stump Removal	acre	8,000
Grading (10' wide trail bed)	1,000 LF	10,000
Culvert (8" galvanized steel, 10' long)	each	300
Check Dam	each	200
Seeding (by hand)	acre	2,000
Wood Chip Tread (6' wide)	1,000 LF	1,300
Crushed Stone Tread (6' wide)	1,000 LF	7,500
2" thick asphalt tread (6' wide)	1000 LF	12,000
Large Sign (wood face and post)	each	200
Small Sign (wood face and post)	each	100
Bench (wood with iron frame)	each	400
Trash Can (fiberglass)	each	250

LF = linear feet

Appendix X: Federal Highway **Administration Funding**

for Bicycle and

Pedestrian Projects

Federal Highway Administration Funding for Bicycle and Pedestrian Projects

Bicycle and pedestrian projects are broadly eligible for funding from most of the major Federal-aid highway, transit, safety, and other programs. Bicycle projects must be "principally for transportation, rather than recreation, purposes" and must be designed and located pursuant to the transportation plans required of States and Metropolitan Planning Organizations.

FEDERAL-AID HIGHWAY PROGRAM

National Highway System funds may be used to construct bicycle transportation facilities and pedestrian walkways on land adjacent to any highway on the National Highway System including Interstate highways.

Surface Transportation Program (STP) funds may be used for either the construction of bicycle transportation facilities and pedestrian walkways, or nonconstruction projects (such as maps, brochures, and public service announcements) related to safe bicycle use and walking. TEA-21 adds "the modification of public sidewalks to comply with the Americans with Disabilities Act" as an activity that is specifically eligible for these funds.

Ten percent of each State's annual STP funds are set aside for *Transportation Enhancement Activities (TEAs)*. The law provides a specific list of activities that are eligible TEAs and this list includes "provision of facilities for pedestrians and bicycles, provision of safety and educational activities for pedestrians and bicyclists," and the "preservation of abandoned railway corridors (including the conversion and use thereof for pedestrian and bicycle trails)."

Another 10 percent of each State's STP funds is set aside for the *Hazard Elimination* and *Railway-Highway Crossing programs*, which address bicycle and pedestrian safety issues. Each State is required to implement a Hazard Elimination Program to identify and correct locations that may constitute a danger to motorists, bicyclists, and pedestrians. Funds may be used for activities including 1) a survey of hazardous locations and 2) projects on any publicly owned bicycle or pedestrian pathway or trail, or 3) any safety-related traffic calming measure. Improvements to railway-highway crossings "shall take into account bicycle safety."

Congestion Mitigation and Air Quality Improvement Program funds may be used for either the construction of bicycle transportation facilities and pedestrian walkways, or nonconstruction projects (such as maps, brochures, and public service announcements) related to safe bicycle use.

Recreational Trails Program funds may be used for all kinds of trail projects. Of the funds apportioned to a State, 30 percent must be used for motorized trail uses, 30

percent for nonmotorized trail uses, and 40 percent for diverse trail uses (any combination).

Provision for pedestrians and bicyclists are eligible under the various categories of the *Federal Lands Highway Program* in conjunction with roads, highways, and parkways. Priority for funding projects is determined by the appropriate Federal Land Agency or Tribal government.

National Scenic Byways Program funds may be used for construction of a facility along a scenic byway for pedestrians and bicyclists.

Job Access and Reverse Commute Grants are available to support projects, including bicycle-related services, designed to transport welfare recipients and eligible low-income individuals to and from employment.

High Priority Projects and Designated Transportation Enhancement Activities identified by TEA-21 include numerous bicycle, pedestrian, trail, and traffic calming projects in communities throughout the country.

FEDERAL TRANSIT PROGRAM

Urbanized Area transit funds to be used for improving bicycle and pedestrian access to transit facilities and vehicles. Eligible activities include investments in "pedestrian and bicycle access to a mass transportation facility" that establishes or enhances coordination between mass transportation and other transportation.

TEA-21 also created a Transit Enhancement Activity program with at 1 percent set-

aside of Urbanized Area Formula Grant funds designated for, among other things, pedestrian access and walkways, and "bicycle access, including bicycle storage facilities and installation equipment for transporting bicycles on mass transportation

Title 49 U.S.C. (as amended by TEA-21) allows the Urbanized Area Formula Grants,

Capital Investment Grants and Loans, and Formula Program for Other than

HIGHWAY SAFETY PROGRAMS

vehicles."

Pedestrian and bicyclist safety remain priority areas for **State and Community Highway Safety Grants** funded by the Section 402 formula grant program. A State is eligible for these grants by submitting a Performance plan (establishing goals and performance measures for improving highway safety) and a Highway Safety Plan (describing activities to achieve those goals.)

Research, development, demonstrations, and training to improve highway safety (including bicycle and pedestrian safety) is carried out under the Highway Safety Research and Development (Section 403) program.

FEDERAL/STATE MATCHING REQUIREMENTS

In general, the Federal share of the costs of transportation projects is 80 percent with a 20 percent State or local match. However, there are a number of exceptions to this rule.

- Federal Lands Highway projects and Section 402 Highway Safety funds are 100 percent federally funded.
- Bicycle-related Transit Enhancement Activities are 95 percent federally funded.
- Hazard elimination projects are 90 percent federally funded. Bicycle-related transit projects (other than Transit Enhancement Activities) may be up to 90 percent federally funded.
- Individual Transportation Enhancement Activity projects under the STP can have a Federal match higher or lower than 80 percent. However, the overall Federal share of each State's Transportation Enhancement Program must be 80 percent.
- States with higher percentages of Federal Lands have higher Federal shares calculated in proportion to their percentage of Federal lands.
- The State and/or local funds used to match Federal-aid highway projects may include in-kind contributions (such as donations). Funds from other Federal programs may also be used to match Transportation Enhancement, Scenic Byways, and Recreational Trails program funds. A Federal agency project sponsor may provide matching funds to Recreational Trails funds provided the Federal share does not exceed 95 percent.

Appendix XI:
Code of Virginia
Section 29.1-509
The Liability Law

Virginia Code § 29.1-509

Duty of care and liability for damages of landowners to hunters, fishermen, sightseers, etc.

A. For the purpose of this section:

"Fee" means any payment or payments of money to a landowner for use of the premises or in order to engage in any activity described in subsections B and C of this section, but does not include rentals or similar fees received by a landowner from governmental sources or payments received by a landowner from incidental sales of forest products to an individual for his personal use, or any action taken by another to improve the land or access to the land for the purposes set forth in subsections B and C of this section or remedying damage caused by such uses.

"Land" or "premises" means real property, whether rural or urban, waters, boats, private ways, natural growth, trees and any building or structure which might be located on such real property, waters, boats, private ways and natural growth.

"Landowner" means the legal title holder, lessee, occupant or any other person in control of land or premises.

- B. A landowner shall owe no duty of care to keep land or premises safe for entry or use by others for hunting, fishing, trapping, camping, participation in water sports, boating, hiking, rock climbing, sightseeing, hang gliding, skydiving, horseback riding, foxhunting, racing, bicycle riding or collecting, gathering, cutting or removing firewood, for any other recreational use, or for use of an easement granted to the Commonwealth or any agency thereof to permit public passage across such land for access to a public park, historic site, or other public recreational area. No landowner shall be required to give any warning of hazardous conditions or uses of, structures on, or activities on such land or premises to any person entering on the land or premises for such purposes, except as provided in subsection D.
- C. Any landowner who gives permission, express or implied, to another person to hunt, fish, launch and retrieve boats, swim, ride, foxhunt, trap, camp, hike, rock climb, hang glide, skydive, sightsee, engage in races, to collect, gather, cut or remove forest products upon land or premises for the personal use of such person, or for the use of an easement as set forth in subsection B does not thereby:
- 1. Impliedly or expressly represent that the premises are safe for such purposes; or
- 2. Constitute the person to whom such permission has been granted an invitee to whom a duty of care is owed; or
- 3. Assume responsibility for or incur liability for any intentional or negligent acts of such person or any other person, except as provided in subsection D.
- D. Nothing contained in this section, except as provided in subsection E, shall limit the liability of a landowner which may otherwise arise or exist by reason of his gross negligence or willful or malicious failure to guard or warn against a dangerous condition, use, structure, or activity. The provisions of this section shall not limit the liability of a landowner which may otherwise arise or exist when the landowner receives a fee for use of the premises or to engage in any activity described in subsections B and C of this section. Nothing contained in this section shall relieve any

sponsor or operator of any sporting event or competition including but not limited to a race or triathlon of the duty to exercise ordinary care in such events.



E. For purposes of this section, whenever any person enters into an agreement with, or grants an easement to, the Commonwealth or any agency thereof, any county, city, or town, or with any local or regional authority created by law for public park, historic site or recreational purposes, concerning the use of, or access over, his land by the public for any of the purposes enumerated in subsections B and C of this section, the government, agency, county, city, town, or authority with which the agreement is made shall hold a person harmless from all liability and be responsible for providing, or for paying the cost of, all reasonable legal services required by any person entitled to the benefit of this section as the result of a claim or suit attempting to impose liability. Any action against the Commonwealth, or any agency, thereof, for negligence arising out of a use of land covered by this section shall be subject to the provisions of the Virginia Tort Claims Act (§8.01-195.1 et seq.). Any provisions in a lease or other agreement which purports to waive the benefits of this section shall be invalid, and any action against any county, city, town, or local or regional authority shall be subject to the provisions of §15.2-1809, where applicable.



Appendix XII: Equine Documents

Approved March 20, 1991

Be it enacted by the General Assembly of Virginia:

1. That the Code of Virginia is amended by adding in Title 3.1 a chapter numbered 27.5, consisting of sections numbered 3.1-796.130 through 3.1-796.133 as follows:

CHAPTER 27.5. EQUINE ACTIVITY LIABILITY ACT

§ 3.1-796.130. Definitions. - As used in this chapter, unless the context requires a different meaning:

"Directly engages in an equine activity" means a person who rides, trains, drives, or is a passenger upon an equine, whether mounted or unmounted, but does not mean a spectator at an equine activity or a person who participates in the equine activity but does not ride, train, drive, or ride as a passenger upon an equine.

"Equine" means a horse, pony, mule, donkey, or hinny

"Equine activity" means (i) equine shows, fairs, competitions, performances, or parades that involve any or all breeds of equines and any of the equine disciplines, including, but not limited to, dressage, hunter and jumper horse shows, grand prix jumping, three-day events, combined training, rodeos, driving, pulling, cutting, polo, steeple chasing, endurance trail riding, and western games, and hunting; (ii) equine training or teaching activities; (iii) boarding equines; (iv) riding, inspecting, or evaluating an equine belonging to another whether or not the owner has received some monetary consideration or other thing of value for the use of the equine or is permitting a prospective purchaser of the equine to ride, inspect, or evaluate the equine; and (v) rides, trips, hunts, or other equine activities of any type however informal or impromptu that are sponsored by an equine activity sponsor.

"Equine activity sponsor" means any person or his agent who, for profit or not for profit sponsors, organizes, or provides the facilities for an equine activity, including but not limited to pony clubs, 4-H clubs, hunt clubs, riding clubs, school- and college-sponsored classes and programs, therapeutic riding programs, and operators, instructors, and promoters of equine facilities, including but not limited to stables, clubhouses, ponyride strings, fairs, and arenas at which the activity is held.

"Equine professional" means a person or his agent engaged for compensation in (i) instructing a participant or renting to a participant an equine for the purpose of riding, driving, or being a passenger upon an equine of (ii) renting equipment or tack to a participant.

"Participant" means any person, whether amateur or professional, who directly engages in an equine activity, whether or not a fee is paid to participate in the equine activity.

949

- § 3.1-796.131. Horse racing excluded. The provisions of this chapter shall not apply to horse racing, as that term is defined by § 59.1-365.
- § 3.1-796.132. Liability limited; liability actions prohibited. A. Except as provided in § 3.1-796.133, an equine activity sponsor or an equine professional shall not be liable for an injury to or death of a participant engaged in an equine activity.
- B. Except as provided in § 3.1-796.133, no participant or parent or guardian of a participant who has knowingly executed a waiver of his rights to sue or agrees to assume all risks specifically enumerated under this subsection may maintain an action against or recover from an equine activity sponsor or an equine professional for an injury to or the death of a participant engaged in an equine activity. The waiver shall give notice to the participant of the risks inherent in equine activities, including (i) the propensity of an equine to behave in dangerous ways which may result ininjury to the participant; (ii) the inability to predict an equine's reaction to sound, movements, objects, persons, or animals; and (iii) hazards of surface or subsurface conditions. The waiver shall remain valid unless expressly revoked by the participant or parent or guardian of a minor. In the case of school and college sponsored classes and programs, waivers executed by a participant or parent or guardian of a participant shall apply to all equine activities in which the participant is involved in the next succeeding twelve month period unless earlier expressly revoked in writing.
- § 3.1-796.133. Liability of equine activity sponsors, equine professionals. No provision of this chapter shall prevent or limit the liability of an equine activity sponsor or equine professional who:
 - 1. Intentionally injures the participant
 - 2. Commits an act or omission that constitutes negligence for the safety of the participant and such act or omission caused the injury, unless such participant, parent, or guardian has expressly assumed the risk causing the injury in accordance with § 3.1-796.132 B; or
 - 3. Knowingly provides faulty equipment or tack and such equipment or tack causes the injury or death of the participant.

Equine Activity Release, Waiver or Right of Sue And Assumption of All Risks

The Equine Liability Release, Waiver of Right to Sue and Assumption of All Risks Agreement ("this Agreement") is hereby given by the undersigned to the _______, an equine activity sponsor and to the sponsor as agent for and for the benefit of each owner of land upon which an equine activity to which this Agreement relates is

2.

3.

3, above.

"sponsor" or "owner" as their relationships may determine) provides as follows:

In consideration for the opportunities provided by the sponsor and each owner to the undersigned "participant" (including any minor participant for whom he signs this Agreement) for the enjoyment of equine activities as a participant, the undersigned "participant" (including any minor participant for whom he signs this agreement) hereby agrees as follows:

conducted ("owner") and each partner, officer, agent, employee, director, shareholder, member, heir, personal representative, successor and assign of the sponsor and of each owner (who shall be included within the words

- 1. This Agreement is given under the Virginia Equine Activity Liability Act (Code of Virginia § 3.1-796.130 et seq) and the Duty of Care and Liability for Damages of Landowners to Hunters, Fisherman, Sightseers, ect (§ 29.1.509), as they may now provide or be hereafter amended (the "Acts"). All terms defined by the Acts shall have the same meaning herein, and the Acts are hereby incorporated in this Agreement by reference. This Agreement shall be so construed as to provide to the sponsor and owner the fullest protection of a release,
 - waiver of right to sue and assumption of all risks which is afforded to the sponsor and owners by the Acts.

 All pronouns shall be construed to include the masculine, feminine or neuter as well as the plural or singular, as may be appropriate to facilitate the construction of this Agreement in the light of the facts presented.
 - injury of the participant or damage to the participant's property (the "Risks"), including but not limited to:

 (i) the propensity of an equine to behave in dangerous ways or to trip and/or fall;

The participant hereby acknowledges that he has full and complete notice and understanding of the Acts and of all the risks inherent in equine activities which may cause, contribute to or result in the death or personal

- (ii) the inability of anyone whomsoever to predict or foresee an equine's reaction to excitement, weather conditions, sound, movements, objects, persons, animals, reptiles, birds or insects, and the effects of such reactions;
 - the hazards of surface or subsurface conditions, including but not limited to objects or conditions on, under or protruding from the surface, both latent and patent; the hazards which rocks, cliffs, hills, fences, trees, stumps, logs, bridges, ditches and other debris and obstacles, and any equine activity in connection therewith, may foreseeably or unforeseeably present;
- obstacles, and any equine activity in connection therewith, may foreseeably or unforeseeably present;

 the dangers and risks of becoming entangled in tack, harness, or vehicles used in an equine activity for any reason whatsoever or for no identifiable reason and

 any negligent act or omission by the sponsor or any owner which causes or results in the death or
- 4. The participant hereby RELEASES and WAIVES all rights which he may have or hereafter have against the sponsor and each owner for death, personal injury or property damage which is in any way associated with the Risks; he does hereby WAIVE his right to sue or to bring any action against the sponsor and each owner from and to HOLD the sponsor and each owner HARMLESS against any such suit or action; and he hereby expressly ASSUMES ALL RISKS AND DANGERS of death, personal injury and property damage which are in any way associated with the Risks enumerated in paragraph

personal injury of the participant or damage to the participant's property.

	sickness caused by or incurred in the course of an equine activity.
6.	I agree to abide by all of the rules of the I understand that distance riding involves being in remote areas for extended periods of time, far from communications, transportation, and medical facilities; that these areas have many natural and man made hazards, which facility management cannot anticipate, identify, modify, or eliminate. I agree to take full responsibility for myself and the animal I am riding.
7.	This Agreement shall remain valid and in full force and effect from and after the date opposite the signature of the participant until expressly revoked by the participant in a written notice personally delivered to the sponsor.
8.	To the extent possible, this Agreement shall be construed in such manner as will render it, and each provision of it, fully enforceable; but if any provision of this Agreement shall be unenforceable, such provision (or so much thereof as in unenforceable) shall be deleted and the remainder of this agreement shall continue in full force and effect.
9.	If this Agreement is executed by the undersigned participant for and on behalf of a minor participant named below, the undersigned participant hereby warrants and represents that he is in fact the legal parent or guardian of such minor, with full rights of custody and control; that this Agreement is given on behalf of and is intended to be binding upon said minor participant, his heirs, personal representatives, successors and assigns; and the undersigned participant as if it were entered into solely on his own behalf.
10.	This Agreement shall be binding upon the heirs, personal representatives, successors and assigns of the participant.
11.	I have fully read and fully understand the foregoing Equine Liability Release, Waiver of Right to Sue and Assumption of All Risks. I have consulted and relied upon my own advisors on all questions in connection therewith, and I have not relied upon the sponsor or any owner for advice or explanation in connection therewith.
D	Name: Date:
Print 1	Participant Date.
Signa	ture:
Print :	name of the minor participant for whom you are signing, if any.

The participant hereby authorizes and consents to any emergency medical care, which may at the time, appear reasonably appropriate under the circumstances as a result of injury or

5.

RULES AND REGULATIONS

2 VAC 5-70-10 through 2 VAC 5-70-50

(Previously VR 115-02-05)

Pertaining to the

HEALTH REQUIREMENTS GOVERNING THE CONTROL OF EQUINE INFECTIOUS ANEMIA IN VIRGINIA

Virginia Department of Agriculture and Consumer Services



DIVISION OF ANIMAL INDUSTRY SERVICES

Office of Veterinary Services P. O. Box 1163 Richmond, VA 23218 804-786-2483

RULES AND REGULATIONS

Pertaining to the
Health Requirements Governing the Control of
Equine Infectious Anemia in Virginia
(Previously VR 115-02-05)

Promulgated Pursuant to

Sections 3.1-724 through 3.1-730

of the

Code of Virginia of 1950

Adopted November 27, 1985 Reprinted June 1998

REGULATIONS 2 VAC 5-70-10 through 2 VAC 5-70-50

Pertaining to the HEALTH REQUIREMENTS GOVERNING THE CONTROL OF EQUINE INFECTIOUS ANEMIA IN VIRGINIA

Pursuant to the authority in Sections 3.1-724 through 3.1-730 of the Code of Virginia (1950) as amended, the Board of Agriculture and Consumer Services hereby adopts the following Rules and Regulations relating to the Health Requirements Governing the Control of Equine Infectious Anemia in Virginia.

2 VAC 5-70-10. Definitions.

The following words and terms, when used in these regulations, shall have the following meaning, unless the context clearly indicates otherwise:

"Accredited veterinarian" means a licensed veterinarian approved by the United States Department of Agriculture/Animal and Plant Health Inspection Service (hereinafter referred to as USDA-APHIS) and State Veterinarian.

"Approved laboratory" means a laboratory approved by USDA-APHIS or the State Veterinarian to conduct the official test for equine infectious anemia.

"Approved veterinarian" means a state-federal regulatory veterinarian, an accredited veterinarian, or other veterinarian approved by the State Veterinarian for special testing.

"Department" means the Virginia Department of Agriculture and Consumer Services.

"Equine Infectious Anemia" (EIA or Swamp Fever) means a contagioùs and infectious disease of horses, characterized by a variety of symptoms related to anemia. It may be acute, subacute, or chronic in nature and may terminate in death. The virus remains in the blood of infected animals throughout their lifetime. The virus may be spread from horse to horse via biting flies, mosquitoes, hypodermic needles, or blood-letting procedures.

"Horse" includes all horselike animals embracing all members of the equine species including horses, ponies, the asinine species, and burros. It also includes hybrid offspring of the equine and asinine species by whatever name they may be known, such as mules, hinnies, and donkeys.

"Interstate health certificate" means a legible record covering the health requirements for importing horses into Virginia, executed on an approved form of the state of origin, and bearing the endorsement of the livestock health official of that state.

"Licensed veterinarian" means a veterinarian who has graduated from a recognized college of veterinary medicine and has been examined and found proficient by the Virginia State Board of Veterinary Medicine.

"Official test" means the agar gel immunodiffusion test (Coggins AGID).

"Reactor" means a horse over eight (8) months of age that reacts positively to an official test performed by an approved laboratory.

"State-Federal Regulatory Veterinarian" means a veterinarian employed by the State Veterinarian or USDA-APHIS.

"State Veterinarian" means a Virginia Department of Agriculture and Consumer Services veterinarian employed by the Commissioner of Agriculture and Consumer Services who is responsible for the animal health programs in the Commonwealth of Virginia.

"Veterinary services" means services of USDA, APHIS.

2 VAC 5-70-20. Testing requirements for horses exhibited at shows, fairs, or other exhibitions in Virginia.

All horses assembled at a show, fair, race, meet, or other such function in Virginia, must be accompanied by a report of an official negative test for equine infectious anemia conducted within 12 months prior to such event. The person in charge will ensure that a copy of the official negative test results accompanies each horse in the event and shall make such reports available for inspection by a representative of the State Veterinarian upon request. The person in charge shall exclude any horse which is not accompanied by a negative test report.

2 VAC 5-70-30. Alternate testing requirements for horses assembled for sale or auction in Virginia.

Horses may be assembled at a sale or auction without a negative test for equine infectious anemia, provided that the State Veterinarian so approves, and that the following requirements are met:

- A. All horses, while assembled at the sale or auction, shall have blood samples drawn for equine infectious anemia testing.
- B. Horses consigned or sold for immediate slaughter to an official slaughtering establishment are exempt from equine infectious anemia testing. Such horses shall be identified in a manner approved by the State Veterinarian, and a written permit shall be issued for their transfer to the slaughtering establishment.
- C. The owner or manager of the sale or auction shall employ a licensed accredited veterinarian, who shall draw blood samples from all horses required to be tested, and shall record all visible markings or other permanent identification for each horse bled.
- D. The owner or manager shall announce, prior to the sale or auction, that all non-slaughter horses will be tested. Each buyer of a non-slaughter horse or horses at the sale or auction shall sign a release form, signifying his agreement to maintain such horse or horses at a specified location until notified of the results of the test. Horses that prove negative to the test may move in normal trade channels. Owners of horses that react to the test must comply with section 2 VAC 5-70-40 of this regulation.
- E. The State Veterinarian may grant such exceptions to these requirements as he feels the circumstances warrant and that are not in variance with other rules and regulations of the Commonwealth of Virginia.

A. Horses which have reacted positive to the official test shall be guarantined to the premises where

Reactors to the official test.

premises without the approval of the State Veterinarian.

2 VAC 5-70-40.

D.

Α.

В.

- tested by a State-Federal Regional Veterinarian.
- B. When a reactor is disclosed on a premises, and such testing does not constitute a complete herd test, then all horses on such premises shall be tested, including the test-positive animal. The required testing will be for the purpose of detecting additional infection and to confirm the identity of the reactors. Such testing will be performed under the supervision of a representative of the State Veterinarian. Additional testing may be required by the State Veterinarian to clarify the equine infectious anemia status of horses on the premises.
- C. Reactor animals shall be permanently identified by a freeze brand, using the official Commonwealth of Virginia code identification (52A) placed under the mane. The branding of such reactors will be performed by or under the supervision of a representative of the State Veterinarian.

Negative horses on the premises where a reactor animal is disclosed may not be removed from such

- E. Virginia horses under eight (8) months of age which have reacted to the official test shall be placed under written quarantine and retested when they become eight (8) months of age. If such animals are reactors when they are eight (8) months of age, they shall be subject to the same regulation as
- F. When a reactor is disclosed, a thorough investigation shall be made to determine the source of disease and to determine whether spread has occurred. Depending upon these findings, additional testing may be required by the State Veterinarian.
- 2 VAC 5-70-50. Disposition of reactor animals.

the adult infected animal.

responsibility and at his or her expense, but will be done under the supervision of a representative of the State Veterinarian.

Reactor horses may be further identified as required by the State Veterinarian and sold:

Reactor horses may be humanely destroyed. The destruction of such horses shall be the owner's

- 1. Under permit to an approved slaughter establishment,
- 2. To a market for sale to an approved slaughter establishment, or
- 3. For rendering or research purposes.
- C. At owner's option, reactor horses may be retained under quarantine and held in isolation from all other horses on the premises. Provisions may be made under terms specified by the State veterinarian for the use of such reactor animals by the owner or his agent in such a manner that there is no risk of spreading equine infectious anemia. The terms and conditions shall be made part of the quarantine document. The restrictions placed on the movement and maintenance of reactor animals shall be permanent or until such animals die, are destroyed, or are cleansed of the carrier state.
- D. When reactor animals are quarantined as provided herein, all other horses on the premises may be required to be tested every six (6) months if deemed necessary by the State Veterinarian.

E. Whenever it has been determined that the provisions of the quarantine and isolation are not being maintained, the State Veterinarian may require that all horses on the premises be placed under quarantine. This quarantine shall remain in effect until the State Veterinarian has determined that the threat to the health of other horses no longer exists.

ng ddes n beluding t al infector



Location of Event:

Name of Event: Virginia Department of Agriculture and Consumer Services
Office of Veterinary Services
P. O. Box 1163
Richmond, VA 23218
804-786-2483
Send original form to appropriate Regional Office

EQUINE EVENT REPORT (Equidae with Official EIA Test)

I hereby certify that all equidae (horses, mules, etc.) assembled for this event were accompanied by a report of an official negative test for equine infectious anemia conducted within 12 months prior to the event.

 _	_	-
		Address (City State Zin)
		ignature - Sale/Show Chairman/Manager

Signature - Sale/Show Chairman/Manager	Address (City, State, Zip)
	LIST OF EXHIBITING EQUIDAE

Address (City, State, Zip)	LIST OF EXHIBITING EQUIDAE	Owner's Address
Signature - Sale/Show Chairman/Manager		Name of Owner

Address (City, State, Zip)	ST OF EXHIBITING EQUIDAE	Owner's Address Equidae Name Test Date State Lab Access N
Signature - Sale/Ollow Citaliniani/vialiage		Name of Owner C

radicas (orly, oracs, tip)	LIST OF EXHIBITING EQUIDAE	Owner's Address Equidae Name Test Date State Lab Access. No
,		
		Name of Owner
-		

	Lab Access. N
	le State
	ne Test Dai
	Equidae Name
ING EQUIDAE	
T OF EXHIBIT	wner's Address
SIT	Ö
	Name of Owner
	Name

Š

~

က

4 2 9

ω

LIST OF EXHIBITING EQUIDAE	Owner's Address Equidae Name Test Date I ab Access No
	of Owner

LIST OF EXHIBITING EQUIDAE	Name of Owner Fauidae Name Fauidae Name State State
	Ž

	ss. No.
	ib Access. No
	ě
	b Acc
•	⋖
	2
	Test Date State
	Ø
	ល
	တ

	Test Date
	6
	est Da
	est
	Ü

	me
	Ĕ
	ā
	Z
	Ξquidae Name
	8
	5
	P

11	
7	
7	
Ξ	
\supseteq	
Į	
Ц	
פ	
ž	
Ξ	
Ξ	er's Address
מ	dress
Ē	wner's Addres
₹	Addr
цÌ	181
1	6
₹	1 %
_	2
_	Ş
2	
┙	
	3330
	vner
	ا≰ا
	Ó
	%
	e e
	g
	 1 1 2 2 2 2 2 3 2 3 2 3 2 3 2 3 2 3 2 3

(SVO) 76/9

VDACS-03028

7

7

9

თ

7

	CACHINE EVENT NET ONI (VEACO-00020A)	20200		1	1	2000	COLUMN AND CLEAR
No.	Name of Owner		Owner's Address	Equidae Name	lest Date	State	Lab Access. No.
16							
17							
18							
19							
20				at.			
21							
22							
23							
24							
25					t		
26							
27							
28							
29							
30	(japa di Dwije)		Contract Vision des	Ednigas yattle	alaid lee	0)63	Ерб Ассава: Мо
31	And the second s		TIST OF EVHISHING ECOLIDAE				
32							
33	ALTO BINE CASON						
34	ο μείνει μου ολή οποίμρο θα πετηγήλο	Boss (25)	aged for gay feecing water second/asugary by a subduling set for	person based quadragery lasts	pure lateration		conducted within 13.
35	CAME						
36			Control of the Association and the second				0.00
37							
38	The Court and Marian Branch of the Court of	Tim Exchalle					
39	91 ug 0 su 16	83 E8	esbiup3)	With Official EIA	(faoT		
40	and constraints and	and for	EQUIN	EVENT BE	1087		
	L		(•
	audiquisarine uniqui						



Virginia Department of Agriculture and Consumer Services
Office of Veterinary Services
P. O. Box 1163
Richmond, VA 23218
804-786-2483
Send original form to appropriate Regional Office

	ļ
	Į
نن	ı
=	ı
_	1
മ	ı
Ų.	ı
	ı
ш	1
_	ı
-	ı
₻	ì
_	1
(t)	1
×	1
ate	1
	1
$^{\circ}$	1
_	ı

-____

Location of Event:

Name of Event:

I hereby certify that the below listed equidae were denied entry into this event because of improper, falsified, or no report of an official negative test for equine infectious anemia.

Signature - Sale/Show Chairman/Manager

Address (City, State, Zip)

		EQUIDAE DENIED ENTRY		•
S N	Name of Owner	Address	Equidae Name	Reason
_				
- 2				
· 6				
4				
5	-			
9	-			
7				
<u>.</u>		-		
6				
10				
=======================================				
12				
13				
4				
7.				

1/96 (OVS)



J. Carlton Courter, III Commissioner

COMMONWEALTH of VIRGINIA

Department of Agriculture and Consumer Services Division of Animal Industry Services Office of Veterinary Services

PO Box 1163, Richmond, Virginia 23218
Phone: 804/786-2483 • Fax: 804/371-2380 • Hearing Impaired: 800/828-1120
http://www.state.va.us/~vdacs/vdacs.htm

September 29, 1998

Mr. Scott Shanklin Bear Creek State Park Rt. 1, Box 253 Cumberland, VA 23040

Dear Mr. Shanklin:

For your information and use, I am enclosing copies of Virginia Regulation VR 115-02-05, Rules and Regulations Pertaining to the Health Requirements Governing the Control of Equine Infectious Anemia (EIA) in Virginia. Note that section 2 of this regulation indicates the responsibilities of management involved in shows, fairs, races, meets, and other such functions as to a required official negative test report for EIA to accompany each horse assembled for the event.

To assist equine event managers in keeping the required report of entries and evidence of a negative EIA test, I have enclosed forms which may be used for this purpose. The report can be easily made at the same time each animal is checked into the event. After the event, the original should be sent to this office, with the event management retaining a copy (xerox or carbon) for their files.

Please note that one of the enclosed forms is for reporting all equines with negative results; i.e., Equine Event Report (Equidae with Official EIA Test), as well as a Continuation Sheet. The other form is to report all horses denied entry because of improper or no official negative test for EIA; i.e., Equine Event Report (Equidae [horses, mules, etc.] Denied Entry. In addition, a sample copy of the official EIA test record is enclosed, with pertinent blocks on the form circled to indicate where the information needed to fill out the Equine Event Report can be found.

Please feel free to make as many copies of the Equine Event Report forms as you need. We appreciate your assistance in protecting Virginia's equine industry, and if you have any questions, please contact us [telephone: (804) 786-2483].

Sincerely.

R. D. Whiting,, D.V.M.

Program Coordinator Veterinary Services

Enclosures:

EQUINE INFECTIO	ATMENT OF AGRICULTURE ANT HEALTH INSPECTION SI US ANEMIA LABORAT Mominiscitum 55581	ERVICE	1. ACCESSION MUNO	in .	2. 0475
2. NAME AND ADDRESS OF OWNER (SI			4. HAME AND ADDRES	S WHERE HORSE IS STABLED	(Street, City, State and Zo Code)
	Cel No ACL			Tel. No. · AC (
S. NAME AND ADDRESS OF VETERINARI	AN (Street, City, State and Z	ip Code. Print name and a	ddress legibly for window	6. MARKET TEST	YES TO NO.
, , , , , , , , , , , , , , , , , , ,			of Agridultura	7. NAME AND ADDRESS State and Zip Code)	OF AUCTION MARKET (Stroot, City,
	AM	7/2	1/17/08 :	Tel. No AG (
S. FEDERALLY ACCREDITED VET.	I hereby certily that	Had blood specimen supin	itted with this form was draw		bed below on the date indicated.
YES NO	10. SIGNATURE OF VETER			11. TELEPHONE NO.	12. DATE SAMPLE DRAWN
13.		IDEN	TIFICATION DATA	ACI	
	ATTOO/BRAND NO	NAME OF HOR		REG.NO. U.S.	AV BREEDOM LAGE SEX
					Dear Mr. Shanklin
LEFT SIDE A	B SEE REVERSE SIDE OF PART		5 3 2 2 D	3 2 A B	RIGHT SIDE
15. DESCRIPTION AND REMARKS (Latt	Side)	A :		L 16. DESCRIPTION AND	REMARKS (Right Side)
Appreciate use contact us	aw ham my s	B RIGHT OF RIGHT OF LEFT OR LE	A OFF FORE LEG	20. REMARKS M. V	Program Coordina Vetermany Service
VC 500M 10 11		L	The state of the s		Enclasures
VS FORM 10-11 Ruplacos ((APR 90)	PHIS Form 8011 (JUN 89)) which may be used		DEST 1 . VETE	RINARIAN/SLIRMITTER

Appendix XIII:

Managing Multiple Use

Trail Conflict

Multiple Use Trail Management: Challenges faced by multiple use trail managers

The challenges of multiple use trails focus on user safety, protecting natural resources, and providing high-quality user experiences. Managers can meet the potential challenges through good trail design, information and education efforts and programs, user involvement and regulations and enforcement.

a. Maintain user Safety

Threats to user safety

- -collisions and near misses among users and/or vehicles
- -reckless and irresponsible behavior
- -poor user preparation and judgement
- -unsafe conditions related to trail use
- -unsafe conditions not related to trail use
- -poor trail design, construcction, maintenance or management
- -other hazards

Factors to control to improve user safety

- -user speed, or speed differential
- -mass of user and vehicle
- -sight distances
- -trail width
- -trail surface
- -congestion
- -users overtaking one other without warning
- -trail difficulty
- -user skill level and experience
- -user espectation an preparedness
- -emergency procedures
- -on-site managmenet presence

b. Protecting Natural Resources

Minimizing environmental impacts is a high priority. Negative resource impacts not only are undesireable because of Virginia State Park's mission, but also affect user satisfaction.

Factors that influence the amount of resource damage caused by trail use:

- -Soil characteristics
- -slope
- -exposures

- -elevation
- -type of ecosystem
- -type of wildlife
- type of vegetation in trail
- -type of vegetation and terrain beside trail
- -quality of trail design and construction
- -le vel of maintenance
- -type of use
- -concentration or dispersal of use
- -season of use
- -difficulty of terrain
- -up or down hill traffic direction
- -style of use or technique
- c. Providing High quality experience

near misses among responsible behavi paration and judger one related to trail use

Threats to quality experience

- -crowding
- -conflict--activity styles, resource specificity, mode of experience, tolerance for lifestyle diversity

Moore, Roger L. (1994). <u>Conflicts on Multiple-Use Trails: Synthesis of the Literature and the State of the Practice</u>. Federal Highway Administration, Intermedal Division, FHWA-PD-94-031.



Appendix XIV Trail Log & Inspection Form

Virginia State Parks Trail Log and Inspection

rail Name:			and dis	-		V	
ype of Usage:							
ength:							
rail Width:							
rail Grade:							
surfacing/Tread Materia Difficulty Rating:	1:						
Design Capacity (circle of Completed By:	one): He	eavy Mo	oderate Date	Low e:			
General Conditions/Assessn	ient		Ir	spection 1	Date		
	Good	Fa	ir 1	Poor		Notes	
Tread/Surface					-		
Surface Erosion	1					0	
Surface Drainage							
Trail CorridorVertical & Horizontal							
Usage Limit	(Below)	(Norm	al) (At	oove)			
Blaze Condition							
Sign Condition							
Routine Maintenance			I	nspection	Date_		
	Needed	Not Needed	Done At Inspection	Date V Compl	A CONTRACTOR	Notes	
Dead Wood, Brush,Tree Removal							
Pruning, trimming, grooming	\$15°						
Trash Removal/Pickup	460						
Grading Tread		Debotosis					
Cleaning/Repair of Drainage Structures							
Sign Repair							
Blaze Repair/Replace							
Vista Maintainence							

Structure Condition		Inspection Date_					
Structure Location (mileage)	Structure Description	Condition of wood good/repair/replace	Condition of hardware good/repair/replace	Is it safe?	List work needed for structure integrity/public safety		
				-			
		-					
				<u> </u>			
	ments/Evaluation			Ðate			
_							
Reviewed By	:			Date			
					6/1/99		

Appendix XV· Virginia Tort Claims Act

Virginia Tort Claims Act

Title 8.01

8.01-195.1	Short Title
8.01-195.2	Definitions The Land Control of the Land Contr
8.01-195.3	Commonwealth Liability for Damages
	Jurisdiction of Claims
8.01-195.5	Settlement of Certain Cases
8.01-195.6	Notice of Claim
	Statute of Limitations are said of vibranamed to Ale together are said land to the pro-
	Release of Further Claims nous requires monthly no their palenter than the monthly required
8.01-195.9	Claims Evaluation Program
o ds state	ool hearth as defined in Sect. 1 stempt since annexes not are seened to

a district or districts whice from District is a party will such district or districts tent. § 8.01-195.1

Short title

This article shall be known and may be cited as the "Virginia Tort Claims Act."

§ 8.01-195.2

Definitions

As used in this article:

"Agency" means any department, institution, authority, instrumentality, board or other administrative agency of the government of the Commonwealth of Virginia and any transportation district created pursuant to Chapter 32 (§ 15.1-1342 et seq.) of Title 15.1 and Chapter 630 of the 1964 Acts of Assembly.

"Employee" means any officer, employee or agent of any agency, or any person acting on behalf of an agency in an official capacity, temporarily or permanently in the service of the Commonwealth, or any transportation district, whether with or without compensation.

"School boards" as defined in §22.1-1 are not state agencies nor are employees of school boards state employees.

"Transportation district" shall be limited to any transportation district or districts which have entered into an agreement in which the Northern Virginia Transportation District is a party with any firm or corporation as an agent to provide passenger rail services for such district or districts while such firm or corporation is performing in accordance with such agreement.

Commonwealth, transportation district or locality liable for damages in certain cases

§ 8.01-195.3

this article:

Subject to the provisions of this article, the Commonwealth shall be liable for claims for money only accruing on or after July 1, 1982, and any transportation district shall be liable for claims for money only accruing on or after July 1, 1986, on account of damage to or loss of property or personal injury

scope of his employment under circumstances where the Commonwealth or transportation district, if a private person, would be liable to the claimant for such damage, loss, injury or death. However, except to the extent that a transportation district contracts to do so pursuant to §13.243123, neither the Commonwealth nor any transportation district shall be liable for interest prior to judgment or for punitive damages. The amount recoverable by any claimant shall not exceed (i) \$25,000 for causes of

or death caused by the negligent or wrongful act or omission of any employee while acting within the

- putitive damages. The amount recoverable by any claimant shall not exceed (i) \$25,000 for causes of action accruing prior to July 1, 1988, \$75,000 for causes of action accruing on or after July 1, 1988, or \$100,000 for causes of action accruing on or after July 1, 1993, or (ii) the maximum limits of any liability policy maintained to insure against such negligence or other tort, if such policy is in force at the time of the act or omission complained of, whichever is greater, exclusive of interest and costs. Notwithstanding any provision hereof, the individual immunity of judges, the Attorney General, attorneys for the Commonwealth, and other public officers, their agents and employees from tort claims for damages is hereby preserved to the extent and degree that such persons presently are
- Any claim against the Commonwealth based upon an act or omission which occurred prior to July 1, 1982.
 Any claim against a transportation district based upon an act or omission which occurred prior to July 1, 1986.

immunized. Any recovery based on the following claims are hereby excluded from the provisions of

- 2. Any claim based upon an act or omission of the General Assembly or district commission of any transportation district, or any member or staff thereof acting in his official capacity, or to the legislative function of any agency subject to the provisions of this article.
- 3. Any claim based upon an act or omission of any court of the Commonwealth, or any member thereof acting in his official capacity, or to the judicial functions of any agency subject to the provisions of this article.

 4. Any claim based upon an act or omission of an officer agent or capacity as a second or capacity.
- 4. Any claim based upon an act or omission of an officer, agent or employee of any agency of government in the execution of a lawful order of any court.
 5. Any claim arising in connection with the assessment or collection of taxes
- 5. Any claim arising in connection with the assessment or collection of taxes.6. Any claim arising out of the institution or prosecution of any judicial or administrative proceeding, even if without probable cause.
- 7. Any claim by an inmate of a state correctional facility, as defined in §53 (-1), unless the claimant verifies under oath, by affidavit, that he has exhausted his remedies under the adult institutional inmate grievance procedures promulgated by the Department of Corrections. The time for filing the notice of tort claim shall be tolled during the pendency of the grievance procedure.

8. Any claim arising from the failure of a computer, software program, database, network, information system, firmware or any other device, whether operated by or on behalf of the Commonwealth of Virginia or one of its agencies, to interpret, produce, calculate, generate, or account for a date which is compatible with the "Year 2000" date change.

Nothing contained herein shall operate to reduce or limit the extent to which the Commonwealth or any transportation district, agency or employee was deemed liable for negligence as of July 1, 1982, nor shall any provision of this article be applicable to any county, city or town in the Commonwealth or be so construed as to remove or in any way diminish the sovereign immunity of any county, city or town in the Commonwealth.

§ 8.01-195.4

Jurisdiction of claims under this article; right to jury trial; service on Commonwealth or locality

The general district courts shall have exclusive original jurisdiction to hear, determine, and render judgment on any claim against the Commonwealth or any transportation district cognizable under this article when the amount of the claim does not exceed \$1,000, exclusive of interest and any attorneys' fees. Jurisdiction shall be concurrent with the circuit courts when the amount of the claim exceeds \$1,000 but does not exceed \$10,000, exclusive of interest and such attorneys' fees. Jurisdiction of claims when the amount exceeds \$10,000 shall be limited to the circuit courts of the Commonwealth. The parties to any such action in the circuit courts shall be entitled to a trial by jury.

In all actions against the Commonwealth commenced pursuant to this article, the Commonwealth-shall be a proper party defendant, and service of process shall be made on the Attorney General. The notice of claim shall be filed pursuant to §8.01-195.6 on the Director of the Division of Risk Management or the Attorney General. In all such actions against a transportation district, the district shall be a proper party and service of process and notices shall be made on the chairman of the commission of the transportation district.

§ 8.01-195.5

Settlement of certain cases

The Attorney General shall have authority in accordance with §2.1-127 to compromise and settle claims against the Commonwealth cognizable under this article.

The chairman of the commission for a transportation district against which a claim was filed pursuant to this article, or such other person as may be designated by the commission, shall have the authority to compromise, settle and discharge the claim provided (i) the proposed settlement and reasons therefor are submitted to the commission in writing and approved by its members or (ii) the settlement is made in accordance with a written policy approved by the transportation district commission for such settlements. The Director of the Division of Risk Management may adjust, compromise and settle claims against the Commonwealth cognizable under this article prior to the commencement of suit unless otherwise directed by the Attorney General.

§ 8.01-195.6

Notice of claim

Every claim cognizable against the Commonwealth or a transportation district shall be forever barred unless the claimant or his agent, attorney or representative has filed a written statement of the nature of the claim, which includes the time and place at which the injury is alleged to have occurred and the agency or agencies alleged to be liable. The statement shall be filed with the Director of the Division of Risk Management or the Attorney General within one year after such cause of action accrued if the claim is against the Commonwealth. If the claim is against a transportation district the statement shall be filed with the chairman of the commission of the transportation district within one year after the cause of action accrued. However, if the claimant was under a disability at the time the cause of action accrued, the tolling provisions of §8.01-229 shall apply. The claimant or his agent, attorney or representative shall, in a claim cognizable against the Commonwealth, mail the notice of claim via the United States Postal Service by certified mail, return receipt requested, addressed to the Director of the Division of Risk Management or the Attorney General in Richmond. The notice, in a claim cognizable against a transportation district, shall be mailed via the United States Postal Service by certified mail, return receipt requested, addressed to the commission of the transportation district.

In any action contesting the filing of the notice of claim, the burden of proof shall be on the claimant to establish mailing and receipt of the notice in conformity with this section. The signed return receipt indicating delivery to the Director of the Division of Risk Management, the Attorney General, or the chairman of the commission of the transportation district, when admitted into evidence, shall be prima facie evidence of filing of the notice under this section. The date on which the return receipt is signed by the Director, the Attorney General, or the chairman shall be prima facie evidence of the date of filing for purposes of compliance with this section.

Claims against the Commonwealth involving medical malpractice shall be subject to the provisions of this article and to the provisions of Chapter 21.1 (§8.01-581.1 et seq.) of this title. However, the recovery in such a claim involving medical malpractice shall not exceed the limits imposed by § 8.01-195.3.

§ 8.01-195.7

Statute of limitations

Every claim cognizable against the Commonwealth or a transportation district under this article shall be forever barred, unless within one year after the cause of action accrues to the claimant the notice of claim required by § 8.01-195.6 is properly filed. An action may be commenced pursuant to § 8.01-195.4 (i) upon denial of the claim by the Attorney General or the Director of the Division of Risk Management or, in the case of a transportation district, by the chairman of the commission of that district or (ii) after the expiration of six months from the date of filing the notice of claim unless, within that period, the claim has been compromised and discharged pursuant to §8.01-195.5. All claims against the Commonwealth or a transportation district under this article shall be forever barred unless such action is commenced within eighteen months of the filing of the notice of claim.

The limitations periods prescribed by this section and §8.01-195.6 shall be subject to the tolling provision of §8.01-229 and the pleading provision of §8.01-235. Additionally, claims involving medical malpractice in which the notice required by this section and §8.01-195.6 has been given shall be subject to the provisions of §8.01-581.9. Notwithstanding the provisions of this section, if notice of claim against the Commonwealth was filed prior to July 1, 1984, any claimant so filing shall have two years from the date such notice was filed within which to commence an action pursuant to

§ 8.01-195.8

Release of further claims

Notwithstanding any provision of this article, the liability for any claim or judgment cognizable under this article shall be conditioned upon the execution by the claimant of a release of all claims against the Commonwealth, its political subdivisions, agencies, and instrumentalities or against the transportation district, and against any officer or employee of the Commonwealth or the transportation district in connection with, or arising out of, the occurrence complained of.

§ 8.01-195.9

Claims evaluation program

The Division of Risk Management of the Department of General Services and the Attorney General shall develop cooperatively an actuarially sound program for identifying, evaluating and setting reserves for the payment of claims cognizable under this article.

Appendix XVI: Recreational Use Statute

§ 29.1-509

Duty of care and liability for damages of landowners to hunters, fishermen, sightseers, etc.

A. T. ...

A. For the purpose of this section:

"Fee" means any payment or payments of money to a landowner for use of the premises or in order to engage in any activity described in subsections B and C of this section, but does not include rentals or similar fees received by a landowner from governmental sources or payments received by a landowner from incidental sales of forest products to an individual for his personal use, or any action taken by another to improve the land or access to the land for the purposes set forth in subsections B and C of this section or remedying damage caused by such uses.

"Land" or "premises" means real property, whether rural or urban, waters, boats, private ways, natural

growth, trees and any building or structure which might be located on such real property, waters, boats, private ways and natural growth.

"Landowner" means the legal title holder, lessee, occupant or any other person in control of land or

"Landowner" means the legal title holder, lessee, occupant or any other person in control of land or premises.

B. A landowner shall owe no duty of care to keep land or premises safe for entry or use by others for hunting, fishing, trapping, camping, participation in water sports, boating, hiking, rock climbing, sightseeing, hang gliding, skydiving, horseback riding, foxhunting, racing, bicycle riding or collecting, gathering, cutting or removing firewood, for any other recreational use, or for use of an easement granted to the Commonwealth or any agency thereof to permit public passage across such land for access to a public park, historic site, or other public recreational area. No landowner shall be required to give any warning of hazardous conditions or uses of, structures on, or activities on such land or premises to any person entering on the land or premises for such purposes, except as provided in subsection D.

C. Any landowner who gives permission, express or implied, to another person to hunt, fish, launch and retrieve boats, swim, ride, foxhunt, trap, camp, hike, rock climb, hang glide, skydive, sightsee, engage in races, to collect, gather, cut or remove forest products upon land or premises for the personal use of such person, or for the use of an easement as set forth in subsection B does not thereby:

1. Impliedly or expressly represent that the premises are safe for such purposes; or

duty to exercise ordinary care in such events.

- 2. Constitute the person to whom such permission has been granted an invitee to whom a duty of care is owed; or
- 3. Assume responsibility for or incur liability for any intentional or negligent acts of such person or any other person, except as provided in subsection D.

D. Nothing contained in this section, except as provided in subsection E, shall limit the liability of a landowner which may otherwise arise or exist by reason of his gross negligence or willful or malicious failure to guard or warn against a dangerous condition, use, structure, or activity. The provisions of this section shall not limit the liability of a landowner which may otherwise arise or exist when the landowner receives a fee for use of the premises or to engage in any activity described in subsections B and C of this section. Nothing contained in this section shall relieve any sponsor or operator of any sporting event or competition including but not limited to a race or triathlon of the

E. For purposes of this section, whenever any person enters into an agreement with, or grants an easement to, the Commonwealth or any agency thereof, any county, city, or town, or with any local or regional authority created by law for public park, historic site or recreational purposes, concerning the use of, or access over, his land by the public for any of the purposes enumerated in subsections B and C of this section, the government, agency, county, city, town, or authority with which the

agreement is made shall hold a person harmless from all liability and be responsible for providing, or for paying the cost of, all reasonable legal services required by any person entitled to the benefit of this section as the result of a claim or suit attempting to impose liability. Any action against the Commonwealth, or any agency, thereof, for negligence arising out of a use of land covered by this section shall be subject to the provisions of the Virginia Tort Claims Act ($\S 8.01-195.1$ et seq.). Any provisions in a lease or other agreement which purports to waive the benefits of this section shall be invalid, and any action against any county, city, town, or local or regional authority shall be subject to the provisions of $\S 15.2-1809$, where applicable.



Go to (previous section) or (next section) or (General Assembly Home)

resi proj ig oc sun tal erowf

Appendix XVII: Rules of the Trail & Trail Etiquette Samples



Rules of the Trail

Thousands of miles of dirt trails have been closed to mountain bicyclists. The irresponsible riding habits of a few riders have been a factor. Do your part to maintain trail access by observing the following rules of the trail, formulated by the International Mountain Bicycling Association (IMBA). IMBA's mission is to promote environmentally sound and socially responsible mountain biking.

- 1. Ride on open trails only. Respect trail and road closures (ask if not sure), avoid possible trespass on private land, obtain permits and authorization as may be required. Federal and state wilderness areas are closed to cycling. The way you ride will influence trail management decisions and policies.
- 2. Leave no trace. Be sensitive to the dirt beneath you. Even on open (legal) trails, you should not ride under conditions where you will leave evidence of your passing, such as on certain soils after a rain. Recognize different types of soils and trail construction; practice low-impact cycling. This also means staying on existing trails and not creating any new ones. Be sure to pack out at least as much as you pack in.
- 3. Control your bicycle. Inattention for even a second can cause problems. Obey all bicycle speed regulations and recommendations.
- 4. Always yield trail. Make known your approach well in advance. A friendly greeting (or bell) is considerate and works well; don't startle others. Show your respect when passing by slowing to a walking pace or even stopping. Anticipate other trail users around corners or in blind spots.
- 5. Don't -scare animals. All animals are startled by an unannounced approach, a sudden movement, or a loud noise. This can be dangerous for you, others, and the animals. Give animals extra room and time to adjust to you. When passing horses use special care and follow directions from the hroseback riders (ask if uncertain). Running cattle and distrubing wildlife is a serious offense. Leave gates as you found them, or as marked.
- 6. Plan ahead. Know your equipment, your ability, and the area in which you are riding -- and prepare accordingly. Be self-sufficient at all times, keep your equipment in good repair, and carry necessary supplies for changes in weather or other conditions. A well-executed trip is a satisfaction to you and not a burden or offense to others. Always wear a helmet.

PO Box 7578, Boulder, CO 80306 • (303) 545-9011 • FAX (303) 545-9026

How To Prevent Trail Closures

An Education Paper International Mountain Bicycling Association (IMBA) P.O. Box 7578, Boulder, CO 80306-7578 (303)545-9011 (303)545-9026 Fax

Prevention is Best

Diffuse the build-up of pressures over potential closures before the crisis stage is reached. Face the issue squarely and plan appropriate early response.

- 1. Start weekend patrols to warn irresponsible riders that they are hurting everyone.
- 2. Start a safe and responsible mountain bike riding program (with shops, clubs, or schools).
- 3. Have local bicycle dealers distribute IMBA's "Rules of the Trail" and explain to their customers why trail etiquette
- 4. Get involved with land and trail management.
- 5. Develop a long-term reputation for caring about the environment.
- 6. Foster the idea that dirt trails are not necessarily a public right of way for bikes; riding on dirt is a privilege.
- 7. Learn who controls the dirt access where you ride, and volunteer with groups to do trail maintenance.

Respect Other Trail Users

- 1. Show a maximum of trail courtesy and respect to all trail users. We're all members of the trail family enjoying the quiet and natural beauty of the backcountry. We must learn to share.
- 2. Take the time to set a good example. Stop, dismount, and talk with other trail users. Our motivations are no different than those of other users regardless of mode of travel.
- 3. Show concern for a clean, quiet backcountry experience. Keep trails as natural as possible.
- 4. Show that you understand other trail user's fears, needs, and desires.

Organize!!

- 1. Get a group together to further your interests and establish regular meeting times and places.
- 2. Develop a consensus on appropriate places to ride area and what is best for all concerned.
- 3. Communicate your concerns to other user groups and land managers. Learn about and use the political process.
- 4. Develop appropriate education/training programs to increase public awareness and support.
- 5. Adopt a trail and do other volunteer work.
- 6. Support IMBA and other conservation organizations. Find out what is working in other areas to provide or continue land access.
- 7. Don't become discouraged or bitter, democracy is sometimes slow, but persistence and a cooperative attitude will eventually pay off.
- 8. Develop ways to share and maintain scarce resources. Show you care by actions as well as words.

In Case of Imminent Crisis . . .

- 1. Identify decision makers who will decide the outcome of the issue. Find out where and when public hearings will be. Develop a plan and work with it. Take action!!
- 2. Establish criteria for decisions:
 - a. If public safety is the problem, push for educational barricades and safety patrols.
 - b. If user input is wanted, do an analysis of trail users.
 - c. If affected voters must be mobilized, circulate a petition and begin a letter-writing campaign.
 - d. If there is a broad base of trail users, form a coalition with other user-groups who help in trail maintenance. Volunteer together for projects.
- 3. Ask decision makers if you and others can present oral and written testimony. If necessary, ask for a delay in hearings to gain time to take the actions above.
- 4. Mobilize your groups or organization. Hold meetings, attend hearings, provide information, etc.
- 5. Get those with an economic interest to back you: bike shops, resorts, tourist groups, newspapers, local businesses, etc. Let IMBA and other groups know what is happening.
- 6. Show respect and develop a responsible reputation. Learn from the process so that if you don't get what you want the first time, you will be better prepared in the future.

For additional copies of this paper, please contact IMBA at the above address or telephone number.



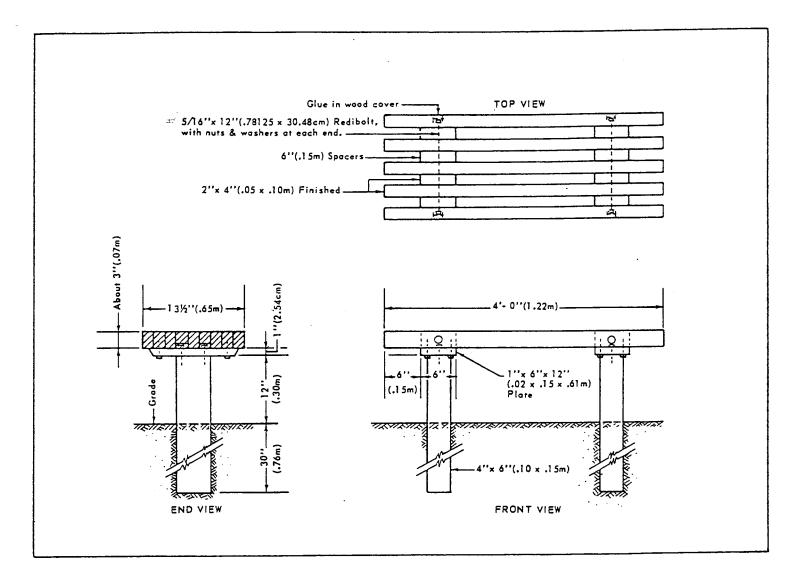
Appendix XVIII: Trail Grade Calculation Details Trail Grade Calculation

[Much of this was taken from SCA's Lightly on the Land, 1996, pp. 110-112]

Percent of grade=rise/run

- 1. On the topographic map (lower margin) locate the contour interval denoting the vertical distance between the contour lines. Insert that number in the equation as the *rise*.
- 2. Select a potential percent of grade that does not exceed the maximum allowed in the specifications for the proposed trail. Insert that number in the equation as the percent of grade.
- 3. Solve for run by dividing rise by percent of grade
- 4. In the map margin, find the bar scale that is divided into feet. Use it as a reference to spread the divider points to the length of the run in your equation.
- 5. Set one point of the dividers on the map contour line where the trail will begin. Swing the dividers around in the direction that the trail will likely head, and rest the other point on the next higher or lower contour line. The gap between the points of the dividers represents on the map the approximate location of a route climbing or descending at your selected percent of grade.\
- 6. Walk the dividers from the trailhead to the first control point, climbing or descending by always placing the free point of the dividers on the appropriate adjacent contour line. If the dividers come close to the first control point marked on your map, you will know that the percent of grade you have chosen is the reading to use when you begin the actual surveying in the field. If the dividers pass well above or below the first control point, you will need to try different percents of grade until you plot the best one for your trail.
- 7. Pencil in the workable route at the appropriate percent of grade on the map. Continue testing grades with dividers to connect the control points, until you plot the entire trail. The grade may vary between points.
- 8. When the terrain is step, you may not be able to plot a line that reaches a control point even at the highest percent of grade allowed. Explore other options such as contouring the trail around the head of a valley or behind a hillside, or even plotting a switchback. Make the trail segments leading to and from the switchback as long as possible to lessen the number of turns needed.
- EX. At an 8 percent grade, a trail will rise a total of 8 feet in elevation for every 100 feet of run. If the interval between a map's contour lines is 40 feet, an 8 percent trail must have a run of 500 feet $(40 = .08 \times 500)$ to rise from one contour line to another.

Appendix XIX. Sample Bench Design



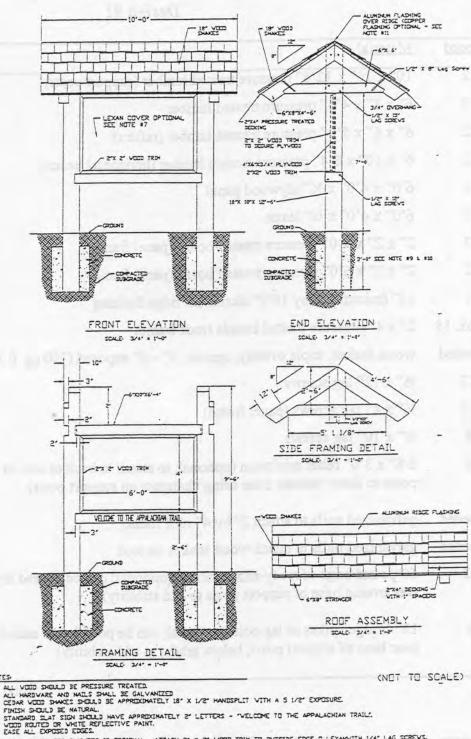
Appendix XX: Sample Kiosk Design

RECOMMENDED BY: APPALACHIAN TRAIL APPALACHIAN TRAIL CONFERENCE PROJECT OFFICE

BULLETIN BOARD DESIGN #1

MINGES TO THE PARTY OF STREET DECEMBER 1. COTHEN TENTITE TO I. VALUE RODUCTION HILL WILL

> DECEMBER V. VINIAN & OVIE MI DIMI ME CHANGA THE MACKAGE MALIN TORONTO PHILIN'S



LEXAN COVER FOR PLYVEDED IS OPTIONAL. ATTACH 2" X 2" VEDED TRIM TO GUTSIDE EDGE O LEXANVITH 1/4" LAG SCREVS. ATTACH LEXAN TO PANEL AT TOP VITH 3" X 3" HENGES OR COMPARABLE SIZE BOOK HENGES).

OPTIONAL: 5/8" REBAR MAY 3E ATTACHED TO BACK OF 10"X10" SUPPORT POSTS TO DETER VANDALS.

IN NORTHERN LOCATIONS, SINK SUPPORT POSTS TO A MINIMUM DEPTH OF 4".

IF CONCRETE VILL NOT BE USED AROUND SUPPORT POSTS GODTERS), INCREASE DEPTH AN ADDITIONAL 10".

OPTIONAL USE COPPER FLASHING EXPOSED I' ON EITHER SIDE FROM UNDER SHAKE CAP. (COPPER WASH ON ROOF HELPS PREVENT HOLD AND MILDEVO

Appalachian Trail Gateway Bulletin Board

Materials List Long-Lasting Bulletin Board Design #1

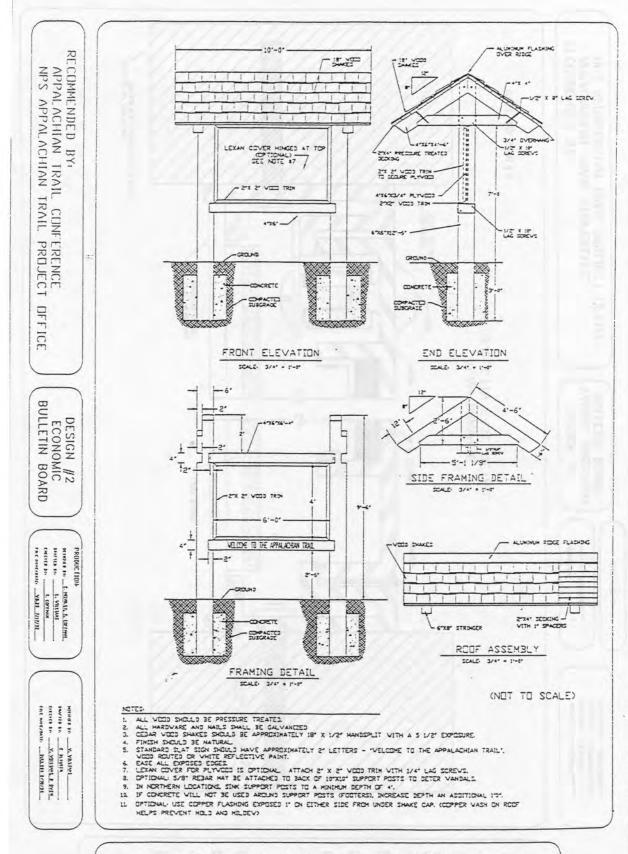
# Needed	Material	Approximate Cost	
2	10" x 10" x 12'6" pressure treated lumber (support posts)	\$260.00	
4	6" x 8" x 4'6" pressure treated lumber	\$100.00	
2	6" x 6" x 5'0" pressure treated lumber (rafters)	\$40.00	
2	6" x 10" x 6'4" pressure treated lumber (horizontal beams)	\$100.00	
1	6'0" x 4'0" x 3/4" plywood panel	\$20.00	
1	6'0" x 4'0" x 1/4" lexan	\$160.00	
2	2" x 2" x 4'0" pressure treated board (panel frame)	\$5.00	
2	2" x 2" x 6'0" pressure treated board (panel frame)	\$5.00	
	15" (minimum) by 10'0" aluminum ridge flashing	\$10.00	
pprox. 18	2" x 4" pressure treated boards (roof frame)	\$50.00	
as needed	wood shakes, triple overlay, approx. 5" - 6" exposed (100 sq. ft.)	\$150.00	
12	1/2" x 12" lag screws	\$25.00	
18	1/2" x 4" lag screws (panel frame)	\$5.00	
8	½" x 10" lag screws	\$15.00	
2	5/8" x 3'0" rebar minimum (optional; to attach to back or side of posts to deter vandals from using chainsaw on support posts)	\$5.00	
as needed	galvanized nails to attach 2" by 4" roof frame	\$5.00	
as needed	galvanized nails to attach wood shakes on roof	\$5.00	
12	60-pound bags of ready-mix concrete (optional; can be poured dry or wet around base of support posts to add stability)	\$35.00	
8	12" bridge spikes or lag bolts (optional; can be pounded or nailed near base of support posts, below grade, to add stability)	\$5.00	

Total Cost:

\$1000.00

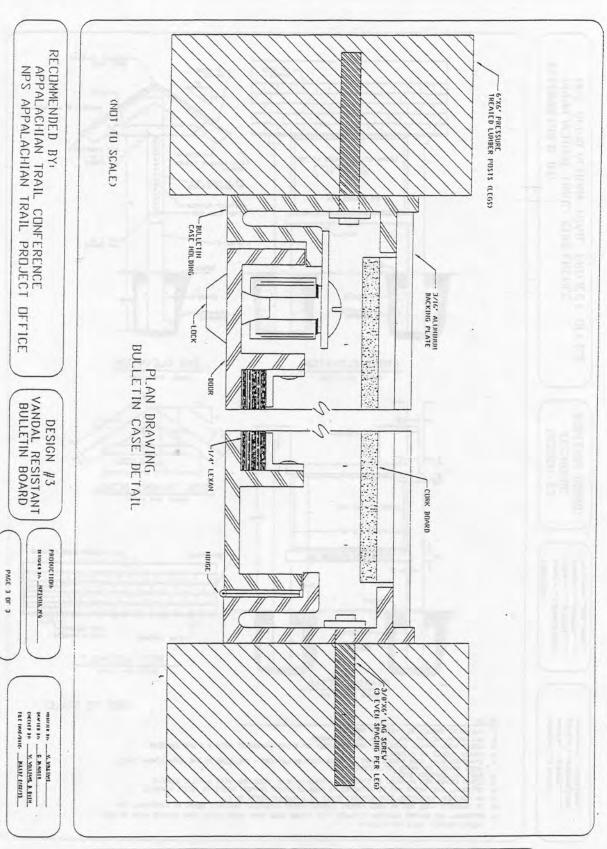
note: costs are estimates only; prices may vary significantly by locale

note: larger-dimension lumber may have to be special-ordered from a sawmill

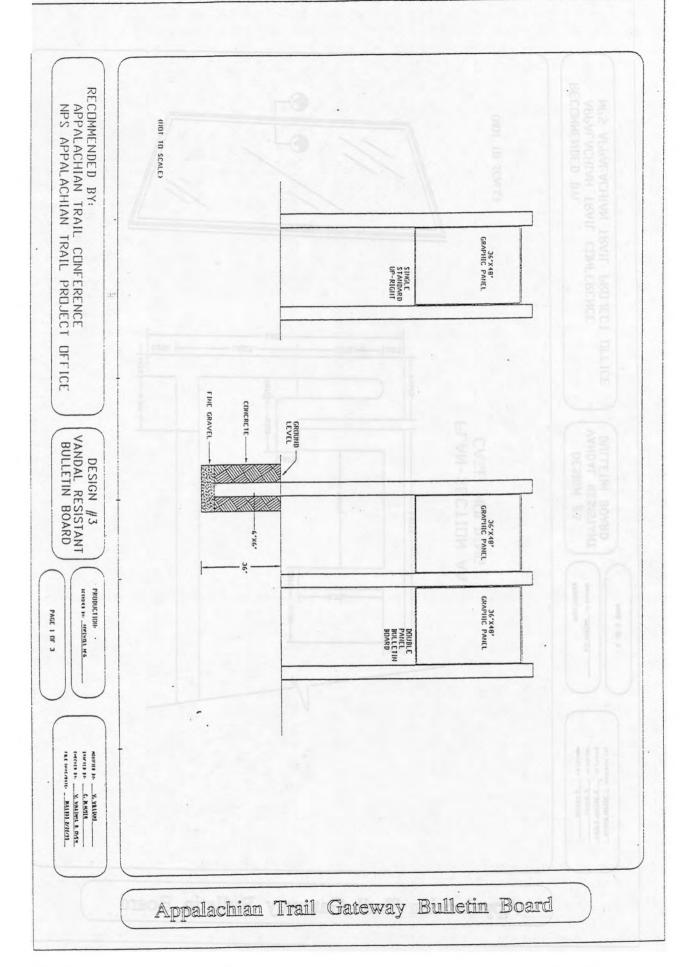


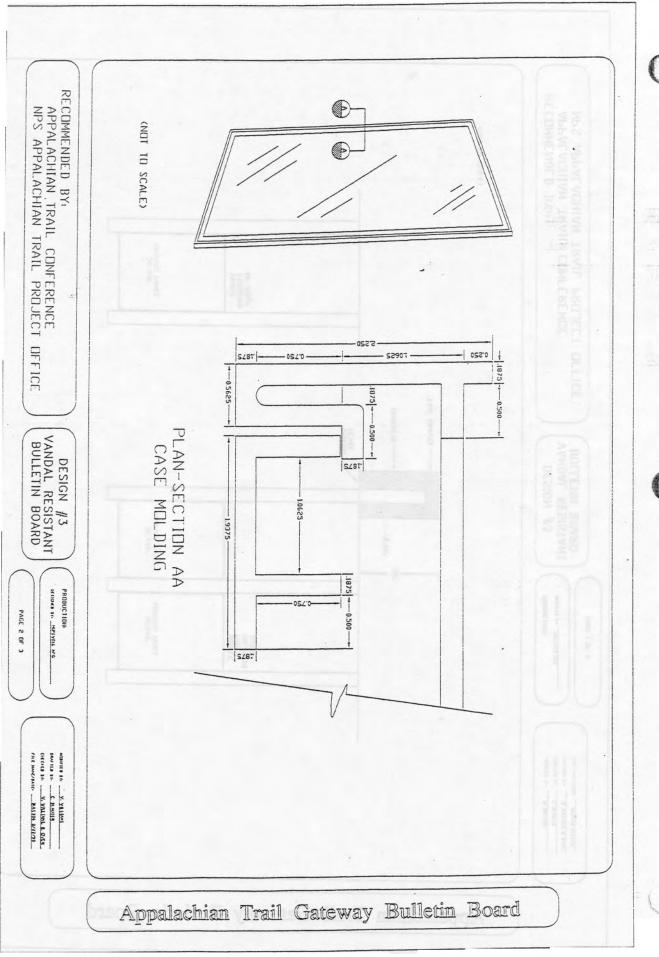
(

Appalachian Trail Gateway Bulletin Board



Appalachian Trail Gateway Bulletin Board





Materials List Vandal-Resistant Bulletin Board Design #3

Single Upright Panel Bulletin Board

# Needed	<u>Material</u>		Approximate Cost
1	36" x 48" single standard upright panel bulletin board		\$800.00
12	60-pound bags of ready-mix concrete		\$35.00
		- Total Cost:	\$835.00

or:

Double Upright Panel Bulletin Board

# Needed	Material	Approximate Cost		
1	36" x 48" double upright panel bulletin board	,	\$1000.00	
18	60-pound bags of ready-mix concrete	•	\$50.00	
		Total Cost:	\$1050.00	

<u>note</u>: costs based on special-order through ATC; arrangements should be made through the regional office for your area.

Appendix XXI: Sample Gate Design PARK GATE FC. B'XB''X'Y ANGLE 14" X 3'4" XIO" PLATE -3:4" 4 BE UNDERGROUND THIS PORTION TO: (2) HOLES SLEEVED WITH 3/4" PIPE AS BUSHING NO 1916" HOLE THRU 8" X 3" X 'Y TUBE 24" 48" 12"RD-HKS + 114" HINGE PIN HERE ..+8 (2) SLEEVED HOLES 0 96 ō 1 Hylis SET COUARS 10"XB"X 1/4"TUBE-(I-WELDEDON, I-FIELD WELDED BY CUSTOMER) ō (1) SATROUNDCR.S.-10" ALS/16 HOLE (1) 13/16 ROUND CRS-48 APPROX 160# 2 2" HRS.R. 4 0 STOCK WELDED 34 SET COLLAR WELDED ON BALLAST A" R. EACH END GROUND SMOOTH

NOT TO SCALE

FIND OF ARM BALLASTED FOR

PIVOT & LOCKING PIN WITH

THE JOINTS WELDED SOUD

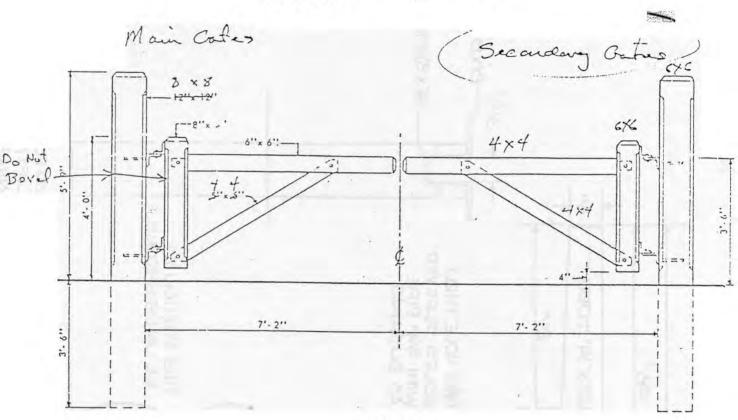
· ALL EDGES DE-BURRED

BALANCE FEASE OF LIFTING, BUT. NOT. RAPID UPSWING.

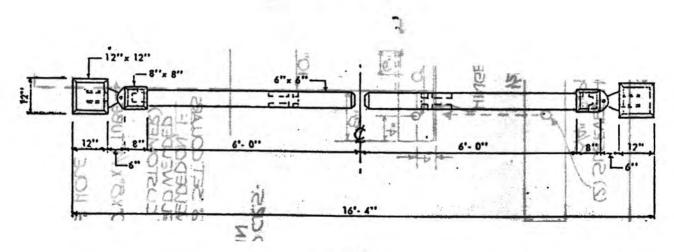
Here is an "old mand-by" type of gateneat in appearance and thoroughly practicalbut with a new twist. Instead of the rail post pivoting on a base pin, this one swings on two in-line brackets lung on each 12x12" columns.

Should move freely in all weather.

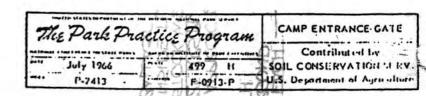
Locking may be by hasp or chain where the rails meet.



ELEVATION



PLAN



Appendix XXII: Green Pages

Information and Technical Assistance

Accokeek Foundation 3400 Bryan Point Road Accokeek, MD 20607 Tel (301) 283-2113 Fax (301) 283-2049

Advisory Council on Historic Preservation 1100 Pennsylvania Ave., NW, # 809 Washington, DC 20240 Tel (202) 786-0503

American Farmland Trust 1920 N. Street, NW \$400 Washington, D.C. 20036 Tel (202) 659-5170

American Hiking Society
Silver Spring, MD
Tel (301) 565-6704
URL http://www.americanhiking.org

Appalachian Trail Conference P.O. Box 807 Harpers Ferry, WV 25425-0807 Tel (304) 535-6331

US Army Corps of Engineers Baltimore District Office P.O. Box 1715 Baltimore, MD 21203

(304) 535-2667

Tel (410) 962-2809 Fax (410) 962-3660

Fax

URL http://www.nab.usace.army.mil

US Army Corps of Engineers Huntington District Attn: OR-FS 502 8th Street Huntington, WV 25701

Tel (304) 529-5710 Fax (304) 529-5085 US Army Corps of Engineers Norfolk District

Attn: Regulatory Branch

803 Front Street Norfolk, VA 23510 Tel (757) 441-7652

Fax (757) 441-7678

US Army Corps of Engineers

Wilmington District 69 Darlington Avenue P.O. Box 1890

Wilmington, NC 28402

Tel (910) 251-4626 Fax (910) 251-4946

Association for the Preservation of Civil War Sites 11 Public Square, Suite 200 Hagerstown, MD 21740 Tel (301) 665-1400

Fax (301) 665-1416 URL www.apcws.com

Burwell-van Lennep Foundation

P.O. Box 245

Millwood, VA 22646

Tel (540) 837-1353

Fax (540) 837-1352

CBF - Tappahannock Office Va. Cons. Lands Program

P. O. Box 220

Tappahannock, VA 22560

Tel (804) 443-5629

Fax (804) 443-1993

Chesapeake Bay Local Assistance Department

701 Eighth Street Office Building

Richmond, VA 23219

Tel (804) 225-3440

Fax (804) 225-3447

Chesapeake Bay Foundation

1001 E. Main Street, Suite 710

Richmond, VA 23219

Tel (804) 780-1392

Fax (804) 648-4011

URL www.savethebay.org

Citizens for a Better Eastern Shore P. O. Box 882 Eastville, VA 23347

Civil War Trust
2101 Wilson Boulevard, Suite 1120
Arlington, VA 22201
Tel (703) 516-4944
Fax (703) 516-4947
URL www.civilwar.org

Conservation Fund, The 1800 North Kent St., Suite 1120 Arlington, VA 22209-2156 Tel (703) 525-6300 Fax (703) 525-4610

Conservation, Inc. 550 East Main Street, Suite 508 Norfolk, VA 23510 Tel (757) 623-0777 Fax (757) 623-2785

Fairfax Land Preservation Trust Packard Center 4022 Hummer Drive Annandale, VA 22003 Tel (703) 354-5093

Friends of Chesterfield's Riverfront P.O. Box 2158 Chesterfield, VA 23832 Tel (804) 796-6091 Fax (804) 796-6092 E-mail riverfront@earthlink.net

Friends of Dragon Run P. O. Box 882 Gloucester, VA 23061 Tel (804) 642-2283

Institute of Conservation Leadership 2000 P St., NW, Suite 412 Washington, DC 20036 Tel (202) 466-3330 K-III Directory Corp. 1735 Technology Dr., Suite 410 San Jose, CA 95110 Tel (800) 547-8753 x 6783 Fax (408) 467-6789

James River Association P.O. Box 110 Richmond, VA 23201 Tel (804) 730-2898 Fax (804) 730-8297

Land Trust Alliance 1319 F.St., NW Washington, DC 20004-1106 Tel (202) 638-4725

Land Trust of Virginia 7 East Market St., Suite 210 Leesburg, VA 22176 Tel (703) 771-1474

League of American Bicyclists (LAB) 190 W Ostend St. Baltimore, MD 21130-3755 Tel (410) 539-3399 Fax (410) 539-3496 Email bikeleague@aol.com URL http://www.bikeleague.org

Mathews County Land Conservancy HCR 69, Box 17280 Mathews, VA 23109 Tel (804) 725-9685 Fax (804) 725-9111

National Center for Nonprofit Boards 2000 L St., NW, Suite 510 Washington, DC 20036-4790 Tel (202) 452-6262 Fax (202) 452-6299 Email ncnb@ncnb.org National Bicycle and Pedestrian Clearinghouse 1506 21st Street, NW

Suite 210

Washington, DC 20036 Tel (800) 760-NBPC

(202) 463-8405

Fax (202) 463-6625

National Coalition for the New River

P. O. Box 1107

Jefferson, NC 28640

Tel (910) 982-9090

Fax same

National Park Service

Rivers, Trails and Conservation Assistance Program

US Custom House

200 Chestnut St., Third Floor

Philadelphia, PA 19106

Tel (215) 597-7995

Fax (215) 597-0932

National Register of Historic Places

National Park Service, Mid-Atlantic Regional Office

143 South Third St.

Philadelphia, PA 19106

Tel (215) 597-1581

Fax (215) 597-0932

National Transportation Enhancement Clearinghouse

1506 Twenty-first St., NW, Suite 210

Washington, DC 20036

Tel (888) 388-6832

Fax (202) 463-0875

Email ntec@transact.org

URL http://www.transact.org/ntec.htm

National Trust for Historic Preservation

1785 Massachusetts Ave., NW

Washington, DC 20036

Tel (202) 673-4000

The Nature Conservancy

1233A Cedars Court

Charlottesville, VA 22903

Tel (804) 295-6106

Fax (804) 979-0370

Non-Profit Management Development Center

La Salle University

1900 W. Olney Ave.

Philadelphia, PA 19141-1199

Tel (215) 951-1701

Fax (215) 951-1488

Northern Neck Audubon Society

P.O. Box 991

Kilmarnock, Va 22482

Pennsylvania Greenways Partnership

Pennsylvania Environmental Council

600 North 2nd St., Suite 403

Harrisburg, PA 17101

Tel (717) 230-8044

Fax (717) 230-8045

Email pec-hbg@ix.netcom.com

URL http://www.libertynet.org/pecphila

Piedmont Environmental Council

P.O. Box 460

Warrenton, Va 22186

Tel (540) 347-2334

Fax (540) 349-9003

Piedmont Environmental Council

Charlottesville Office

1111 Rose Hill Drive, Suite 1

Charlottesville, VA 22903

Potomac Appalachian Trail Club

118 Park Street, SE

Vienna, VA 22180

Tel (703) 242-0693

Fax (703) 242-0968

Potomac Conservancy

4022 Hummer Road

Annandale, VA 22003

Tel (703) 642-9880

Fax (703) 642-9881

Rails-to-Trails Conservancy

1100 Seventeenth St., NW, 10th Floor

Washington, DC 20036

Tel (202) 331-9696

Fax (202) 331-9680

URL http://www.railtrails.org

Rivanna Conservation Society P.O. Box 141

Palmyra, VA 22963 Tel (804) 589-7576

Roanoke Valley Greenways

P.O. Box 29800

Roanoke, VA 24018

Tel (540) 776-7159 Fax (540) 772-2108

URL http://www.greenways.org

Scenic America

801 Pennsylvania Ave., SE, Suite 300

Washington, DC 20003

Tel (202) 543-6200

Surface Transportation Board (STB)

1201 Constitution Ave., NW

Washington, DC 20423

Tel (202) 927-6184

Transportation Enhancement Clearinghouse

1100 17th Street, NW

10th Floor

Washington, DC 20036

Tel (888) 388-6832

(202) 463-0641

Fax (202) 463-0875

Trust for Appalachian Trail Lands

Appalachian Trail Conference

P.O. Box 807

Harpers Ferry, WV 25425

Tel (304) 535-6331

Fax (304) 535-2667

URL www.atconf.org

Trust for Public Land

666 Broadway

New York, NY 10012

Tel (212) 677-7171

Trust for Public Land

666 Pennsylvania Avenue, SE

Washington, DC 20003

Tel (202) 543-7552

Valley Conservation Council

P. O. Box 2335

Staunton, VA 24401

Tel (540) 886-3541

Fax (540) 885-7314

Virginia Association of Soil and Water Conservation

Districts

7293 Hanover Green Drive

Mechanicsville, VA 23111

Tel (804) 559-0324

Virginia Bicycle Federation

Rob Swennes, President

P. O. Box 5621

Arlington, VA 22205

Tel (703) 532-6101

E-mail vabikefed@erols.com

Virginia Code Commission

General Assembly Building

910 Capital St.

Richmond, VA 23219

Tel (804) 786-3591

Fax (804) 692-0625

Virginia Department of Conservation and Recreation

203 Governor St., Suite 326

Richmond, VA 23219

Tel (804) 786-6140 for technical assistance

Tel (804) 786-3218 for grants assistance

Fax (804) 371-7899

Virginia Department of Forestry

Attn: Paul Revell

Urban and Community Forestry Coordinator

900 Natural Resource Drive

PO Box 3758

Charlottesville, VA 22903

Tel (804) 977-6555

Virginia Department of Game and Inland Fisheries

4010 W. Broad Street

PO Box 11104

Richmond, VA 23230

Tel (804) 367-1000

Fax (804) 367-9147

Virginia Department of Historic Resources 2801 Kensington Ave. Richmond, VA 23221 Tel (804) 367-2391 Fax (804) 367-2323

Virginia Department of Housing and Community Development Virginia Main Street Program The Jackson Center 501 North 2nd Street Richmond, VA 23219-1321 Tel (804) 371-7030

Virginia Department of Transportation Enhancement Program Office Robert Casada, Director 1401 E. Broad St. Richmond, VA 23219 Tel (804) 786-2921 Fax: (804) 371-8719 E-mail casada ro@vdot.state.va.us

Virginia Department of Transportation Traffic Planning Division Bicycle Planning Office Attn: Susan Simmers 1401 E. Broad St. Richmond, VA 23219 Tel (804) 371-4869 Fax (804) 225-4785 E-mail vabiking@vdot.state.va.us

Virginia Horse Council P. O. Box 72 Riner, VA 24149 Tel (540) 382-3071 Fax (540) 382-3071

Virginia Outdoors Foundation Attn: Tamara Vance, Executive Director 203 Governor's Street, #420 Richmond, VA 23219 Tel (804) 225-2147 Fax (804) 371-4810 Virginia Outdoors Foundation Northern Virginia Office P.O. Box 322 Aldie, VA 20105 Tel (703) 327-6118 Fax (703) 327-6444

Virginia Outdoors Foundation Charlottesville Office 1010 Harris Street, #4 Charlottesville, VA 22903 Tel (804) 293-3423 Fax (804) 293-3859

Virginia Registrar of Regulations General Assembly Building 901 Capitol Street Richmond, VA 23219 Tel (804) 786-3591

Virginia Trails Association P.O. Box 1132 Ashland, VA 23005 Tel (804) 798-4160 Fax (804) 798-0433

Waterford Foundation P. O. Box 142 Waterford, VA 22190 Tel (540) 882-3018 Fax (540) 882-3921

Western Virginia Land Trust P.O. Box 18102 Roanoke, VA 24014

Williamsburg Land Conservancy P. O. Box 2000 Williamsburg, VA 23187 Tel (757) 565-0343 Fax (757) 253-1652

Funding Sources

American Greenways Awards Program

- Sponsored by the Eastman Kodak Company
- The Kodak Awards Program will continue to provide small grants (from \$500 to \$2,500) for greenway and trail projects throughout America.
- Applications are accepted between March 1 and June 1. Awards are announced in early Fall.
- For more information, please contact Kevin Houlihan, American Greenways Coordinator at 703.525.6300 or email at khoulihan@conservationfund.org.

Rivers, Trails and Conservation Assistance Program

- Offers assistance to projects by lending technical skills in planning, design, and organizing.
- Works with landowners, local business owners and private groups to help define goals, resolve issues, and reach agreement on how important areas may be improved or protected.
- Projects are selected annually on a competitive basis.
- For more information, please contact the National Park Service Rivers, Trails and Conservation Assistance Program, 215.597.7995.

Transportation Equity Act for the 21st Century (TEA-21)

- TEA-21 is a direct successor to ISTEA, leaving many of ISTEA's opportunities in tact and providing new opportunities for innovation.
- Pedestrian and bicycle facilities can be constructed with Congestion Mitigation Air Quality (CMAQ) allocations or Statewide/ Regional Surface Transportation Program (STP) allocations.
- Enhancement Funds are now guaranteed, although a portion of the funds can be "transferred" to other more traditional transportation projects.
- Allocations for STP or CMAQ vary by region; contact local Virginia Department of Transportation (VDOT) Residency office for more information regarding eligibility, allocation and funding request deadlines.
- Enhancement Grant filing deadline is generally January 31st. Applications and additional information may be obtained by contacting 800.444.7832.

Virginia Recreational Trails Fund Program

- Funded through TEA-21 and administered at the state level by the Department of Conservation and Recreation, Division of Planning and Recreation Resources.
- Program overview:
 - 1. motorized and non-motorized trail applications accepted;
 - 2. funding for 20% of project cost must come from applicant or sponsor;
 - 3. matching funds can include privately donated funds and fair market value of materials and services, including local parks and recreation work forces;
 - 4. projects that seek to maintain, improve and/or upgrade existing trails are encouraged.
- Application deadline: January 31. Request copy of application from Grants Administrator, Department of Conservation and Recreation, Division of Planning and Recreational Resources, 203 Governor Street, Suite 326, Richmond, VA 23219-2010.

Virginia Environmental Endowment (VEE)

- Grants are awarded to universities, citizens groups, public agencies, schools and conservation organizations to improve the quality of the environment through education. The mission of the VEE is to involve all sectors of the community to prevent pollution and conserve natural resources.
- Grant proposals are accepted for the Virginia Program and the Virginia Mini-Grant Program.
- Application deadlines: April 15, August 15 and December 15. Contact the Virginia Environmental Endowment at PO Box 790, Richmond, VA 23218-0790 for application brochure. Or call (804) 644-5000. Or visit their website at http://www.vee.org.
- Virginia Program Grant Applications
 - 1. Sustainable Communities
 - 2. Water Quality Protection
- Virginia Mini-Grant Program Applications
 - 1. Environmental Education
 - 2. Water Quality Protection

Virginia Department of Forestry: Urban and Community Forestry Assistance Grants

- Grant program is designed to encourage projects that promote tree planting and education related to developing sustainable urban forestry programs at the local level.
- Grants may be awarded to local governments, approved non-profit organizations, educational institutions, and others for proposal which meet some, or all of the program's objectives.
- Grant filing deadline is June 1 with notice approval by July 1.
- Contact Virginia Department of Forestry at 900 Natural Resource Dive, P.O. Box 3758, Charlottesville, VA 22903, or call Paul Revell, Urban and Community Forestry Coordinator 804.977.6555.

Appendix XXIII: Bibliography

This bibliography lists publications by title.

Acquiring Rail Corridors: A How to Manual. Allen, Jeff and Iurino, Tom. Washington, DC: Rails-to-Trails conservancy, 1996.

AMC Field Guide to Trail Building and Maintenance. Proudman, R.D. and Rajala, R. Boston, MA: Appalachian Mountain Conference: 1984, Second Edition.

Appraising Easements: Guidelines for the Valuation of Historic Preservation and Conservation Easements. Washington, DC: National Trust for Historic Preservation, 1990, Second Edition.

Bicycle Facility Planning. Pinsof, Suzan Anderson and Musser, Terri. Planning Advisory Service Report #459. Chicago, IL: American Planning Association, October 1995.

Chronicle of Philanthropy, The. Washington, DC: The Chronicle of Higher Education.

Community Trails Handbook. Chadds Ford, PA: Brandywine Conservancy, 1997.

Conflicts on Multiple-Use Trails: Synthesis of the Literature and State of the Practice. Roger L. Moore. Washington, DC: Federal Highway Administration, 1994.

Conservation Easement Handbook, The: Managing Land Conservation and Historic Preservation Easement Programs. Diehl, Janet and Barrett, Thomas S. Washington, DC: The Land Trust Alliance and Trust for Public Land, 1988.

Conservation Design for Subdivisions: A Practical Guide to Creating Open Space Networks. Arendt, Randall G. Washington, DC: Natural Lands Trust, American Planning Association, and American Society of Landscape Architects, 1996.

Corridor Management for Pastureland Streams. Lalo, Julie and Lutz, Carl. Harrisburg, PA: PA Fish and Boat Commission, 1994.

Creating Successful Communities: A Guidebook to growth Management Strategies. Mantell, Michael A., Harper, Stephen F., Propst, Luther. Washington DC: The Conservation Foundation, 1990.

Economic and Social Benefits of Off-Road Bicycle and Pedestrian Facilities, The (Technical Brief). Washington, DC: National Bicycle and Pedestrian Clearing House, 1995.

Economic Impacts of Protecting Rivers, Trails and Greenway Corridors. Murray, Ray, et al. San Francisco, CA: Rivers, Trails and Conservation Assistance, National Park Service, Western Region, 1995, Fourth Edition.

Effect of Greenways on Property Values and Public Safety, The. Alexander, Leslee T. Denver, CO: The Conservation Fund and Colorado State Parks State Trails Program, 1994.

Environmental Grantmaking Foundations. Rochester, NY: Resources for Global Sustainability, Inc. Annual Directory.

Evaluating Scenic Resources (Technical Bulletin). Washington, DC: Scenic America, 1996.

Grass Roots Fundraising Book, The: How to Raise Money in Your Community. Flanagan, Joan. Chicago, IL: Swallow Press, 1982.

GreenPlan. GreenSpace Alliance of Southeastern Pennsylvania. Philadelphia, PA: Pennsylvania Environmental Council, 1997.

Greenways: A Guide to Planning, Design, and Development. Flink, Charles A. and Searns, Robert M., Washington, DC: Island Press, 1993.

Greenways for America. Little, Charles E., Baltimore, MD: Johns Hopkins University Press, 1995, Second Edition.

Guide to Public Relations for Nonprofit Organizations and Public Agencies. Martinez, Roberta Fultz, and Weiner, Roberta. Los Angeles, CA: The Grantsmanship Center, 1982.

Guiding Growth: Building Better Communities and Protecting Our Countryside. Coughlin, Robert E., et al. Philadelphia, PA: Pennsylvania Environmental Council, 1993, Third Edition. How Greenways Work: A Handbook on Ecology. Labaree, J. M., Ipswich, MA: National Park Service and Atlantic Center for the Environment, 1992, Second Edition.

How to Clean Up Your Neighborhood and Keep It Clean. Greensburg, PA: Pennsylvania Cleanways.

How to Organize a Water Clean Up. Greensburg, PA: Pennsylvania Cleanways.

Impacts of Rail-Trails, The: A Study of Users and Nearby Property Owners from Three Tails. Moore, Roger L., et al. Washington, DC: Rovers, Trails and Conservation Assistance Program, National Park Service, 1992.

Intergovernmental Cooperation Handbook. Kurtz, Thomas S. Harrisburg, PA: Office of Local Government Services, 1996, Third Edition.

Land Conservation Through Public/Private Partnerships. Endicott, Eve (ed.). Washington, DC: Island Press with the Lincoln Institute of Land Policy, 1993.

Maintenance of Bicycle and Pedestrian Facilities (Technical Brief). Washington, DC: National Bicycle and Pedestrian Clearing House, 1995.

Modern Water Trails: A guide to Establishing and Maintaining Recreational Waterways on Fresh and Salt Water. Getchell, David R., Sr. North American Water Trails, Inc.

NPS Trails Management Handbook. Hooper, Lennon. Washington, DC: National Park Service, 1983.

Pocket List of Railroad Officials, The. San Jose, CA: K-III Directory Corporation, Quarterly.

Public Opinion Polling. Lake, Celinda C. Washington, DC: Island Press, 1987.

Public Participation in Public Decisions: New Skills and Strategies for Public Managers. Thomas, John C. San Francisco, CA: Josey-Bass Inc., 1995.

Resolving Trail User Conflicts (Technical Brief). Washington DC: National Bicycle and Pedestrian Clearing House, 1996.

Rural by Design: Maintaining Small Town Character. Arendt, Randall et al. Chicago, IL: American Planning Association, 1994.

Saving America's Countryside: A Guide to Rural Conservation. Stokes, Samuel N. et al. Baltimore, MD: The National Trust for Historic Preservation, 1989.

Secrets to Successful Rail-Trails. Karen-Lee Ryan and Winterich, Julie A. Washington, DC: Rails-to-Trails Conservancy, 1993.

Social Life of Small Urban Spaces, The. William H. White. Washington, DC: The Conservation Foundation, 1980.

Trails for the 21st Century: A Planning, Design, and Management Manual for Multi-Use Trails. Ryan, Karen-Lee. Washington, DC: Rails-to-Trials Conservancy, 1993.

Trail Design, Construction, and Maintenance. Appalachian Trail Conference